SQUARE DRIVE

Square Drive Marysville, OH 43040

LOCATION DESCRIPTION

The site is located in an industrial/retail area. There is additional traffic from hotels, retail, and businesses. The traffic counts are 35,000 on US33/US36 and 21,000 on Delaware Avenue.

PROPERTY HIGHLIGHTS

- · Commercial land available
- Visibility from US 33/US 36
- Zoned Suburban Commercial (SCD)



OFFERING SUMMARY

Sale Price:	\$250,000 / acre
Lot Size:	3.95 Acres
Zoning:	Suburban Commercial (SCD)
APN:	2900160030000

PROPERTY WEBSITE

https://bit.ly/0SquareDr

Chris Howard 614 341 9800 x104 choward@cbc-aspire.com



SQUARE DRIVE

Square Drive Marysville, OH 43040

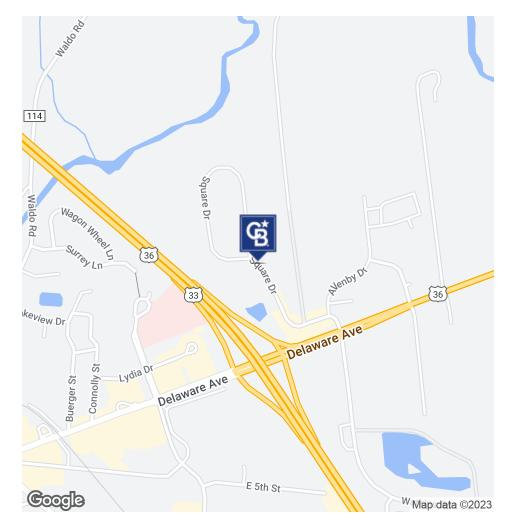


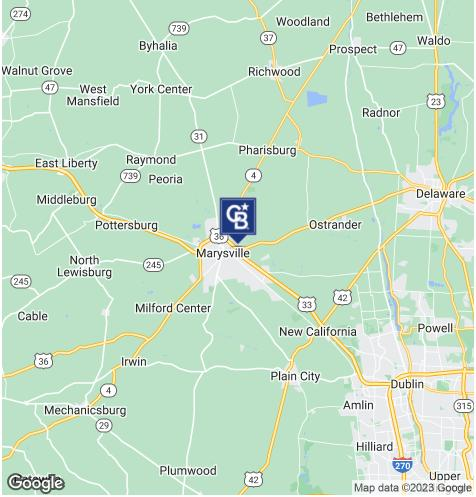
Chris Howard 614 341 9800 x104 choward@cbc-aspire.com



SQUARE DRIVE

Square Drive Marysville, OH 43040





Chris Howard 614 341 9800 x104 choward@cbc-aspire.com



SQUARE DRIVE

Square Drive Marysville, OH 43040



Chris Howard

614 341 9800 x104 choward@cbc-aspire.com



Average House Value

SQUARE DRIVE

Square Drive Marysville, OH 43040

POPULATION	1 MILE	5 MILES	10 MILES
Total Population	1,257	30,749	48,430
Average Age	34.1	34.9	36.3
HOUSEHOLDS & INCOME	1 MILE	5 MILES	10 MILES
HOUSEHOLDS & INCOME Total Households	1 MILE 450	5 MILES 10,469	10 MILES 16,896

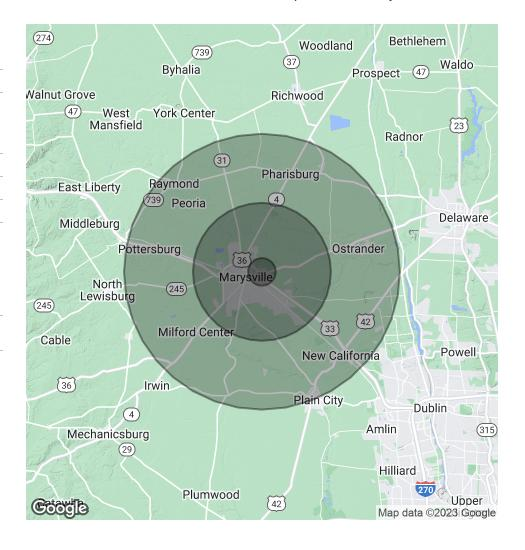
^{*} Demographic data derived from 2020 ACS - US Census

TRAFFIC COUNTS CROSS STREETS	DIRECTION	YEAR	COUNTS
Delaware Ave / US-36, northeast of ramps	2-way	2020	18,957 AADT
US-33 between US-36 and Scottslawn Road	2-way	2020	38,933 AADT

\$174.216

\$193,062

\$217,488



Chris Howard 614 341 9800 x104 choward@cbc-aspire.com

