


VALLEJO, CA 94590

1700 SOSCOL AVE, STE 3 | NAPA, CA 94559 | WCOMMERCIALRE.COM



FOR MORE INFORMATION:

GARY VAN DAM LYNSEY GRAYSON


707.342.1538 707.815.1434

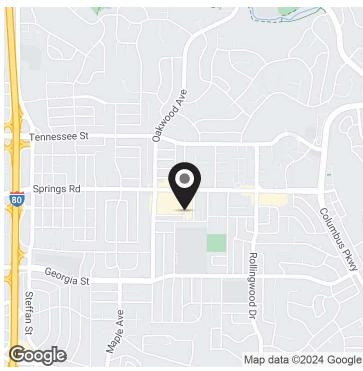
GVD100@AOL.COM LGRAYSON@WREALESTATE.NET

CALDRE #01321102 CALDRE #02041819

VALLEJO, CA 94590

EXECUTIVE SUMMARY





OFFERING SUMMARY

Sale Price:	\$299,000
Available SF:	53,143
Lot Size:	1.22 Acres
Zoning:	NMX
APN:	0071-061-540

Click for Full Plans

PROPERTY OVERVIEW

Unlock the potential of this prime 1.22-acre commercial parcel in Vallejo, CA, zoned for a 30-unit multifamily residential development. With NMX zoning and partial entitlement, this vacant land presents a rare opportunity for investors seeking to capitalize on the growing demand for multifamily housing in the area. City-approved drawings for a 30-unit apartment complex are under VI revision, with the only outstanding requirement being an environmental report. This property's strategic location and promising entitlement status make it an ideal investment opportunity for savvy land and multifamily investors looking to take advantage of Vallejo's dynamic real estate market.

PROPERTY HIGHLIGHTS

- 1.22-acre parcel planned for 30 unit MFR development
- Zoning: NMX
- Existing Use: Vacant Land
- Future Use: 30 Apartment Units
- Status: Partially entitled, drawings under V1 revision from City. City has told us that the only remaining hurdle to full entitlement is an environmental report.



GARY VAN DAM

707.342.1538 GVD100@AOL.COM CALDRE #01321102 LYNSEY GRAYSON

707.815.1434 LGRAYSON@WREALESTATE.NET CALDRE #02041819

VALLEJO, CA 94590

ADDITIONAL PHOTOS







OM SHOPPING CENTER PARKING



GARY VAN DAM

LYNSEY GRAYSON

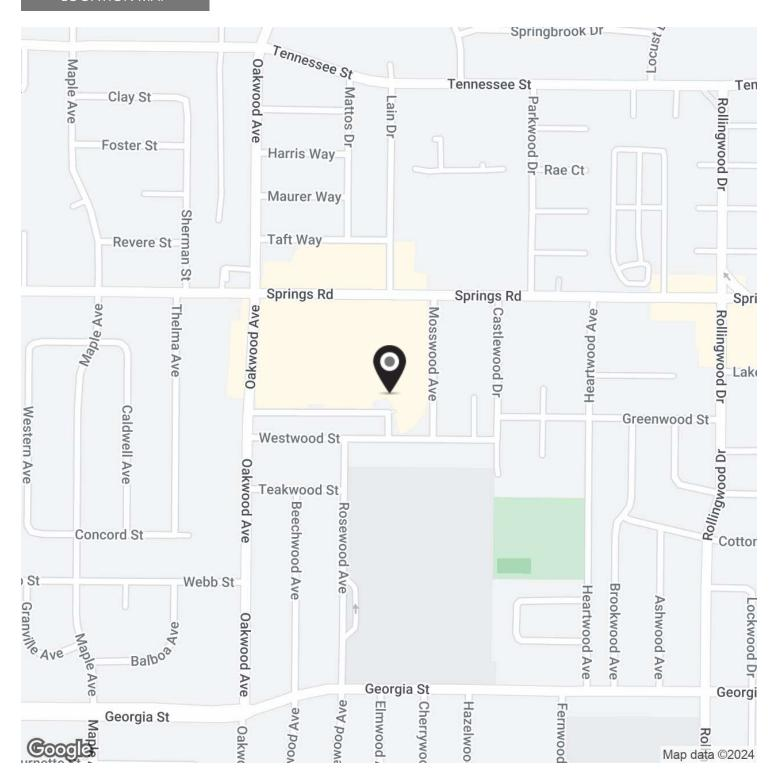
707.342.1538 GVD100@AOL.COM CALDRE #01321102 707.815.1434

LGRAYSON@WREALESTATE.NET

CALDRE #02041819

VALLEJO, CA 94590

LOCATION MAP





GARY VAN DAM

LYNSEY GRAYSON

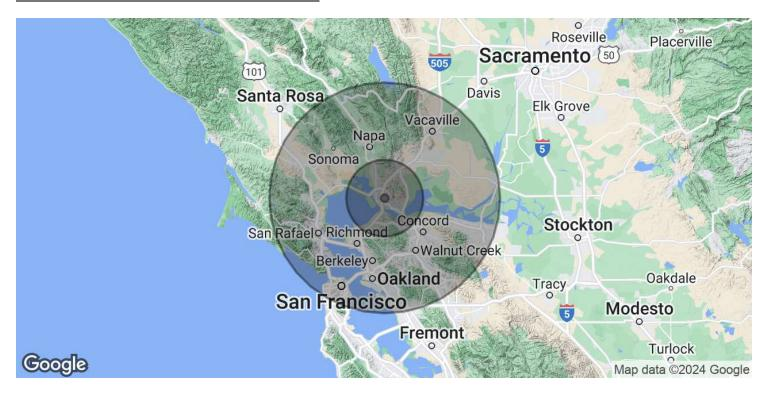
707.342.1538 GVD100@AOL.COM CALDRE #01321102 707.815.1434

LGRAYSON@WREALESTATE.NET

CALDRE #02041819

VALLEJO, CA 94590

DEMOGRAPHICS MAP & REPORT



POPULATION	1 MILE	10 MILES	30 MILES
Total Population	19,462	163,592	298,390
Average Age	40.7	40.4	40.8
Average Age (Male)	38.8	38.6	39.1
Average Age (Female)	42.7	42.5	42.6

HOUSEHOLDS & INCOME	1 MILE	10 MILES	30 MILES
Total Households	7,267	59,625	108,658
# of Persons per HH	2.7	2.7	2.7
Average HH Income	\$82,396	\$95,780	\$104,506
Average House Value	\$383,625	\$417,702	\$475,060

2020 American Community Survey (ACS)



GARY VAN DAM

LYNSEY GRAYSON

707.342.1538 GVD100@AOL.COM CALDRE #01321102 707.815.1434

LGRAYSON@WREALESTATE.NET

CALDRE #02041819