

FOR MORE INFORMATION:

**TRENT RUSTAN** 

D 480.966.5155 M 602.550.0709 TRUSTAN@CPIAZ.COM



TEMPE: 2323 W. University Drive, Tempe, AZ 85281 | 480.966.2301 SCOTISDALE: 8777 N. Gainey Center Dr., Sutte 245, Scottsdale, AZ 85258 | www.cpiaz.com



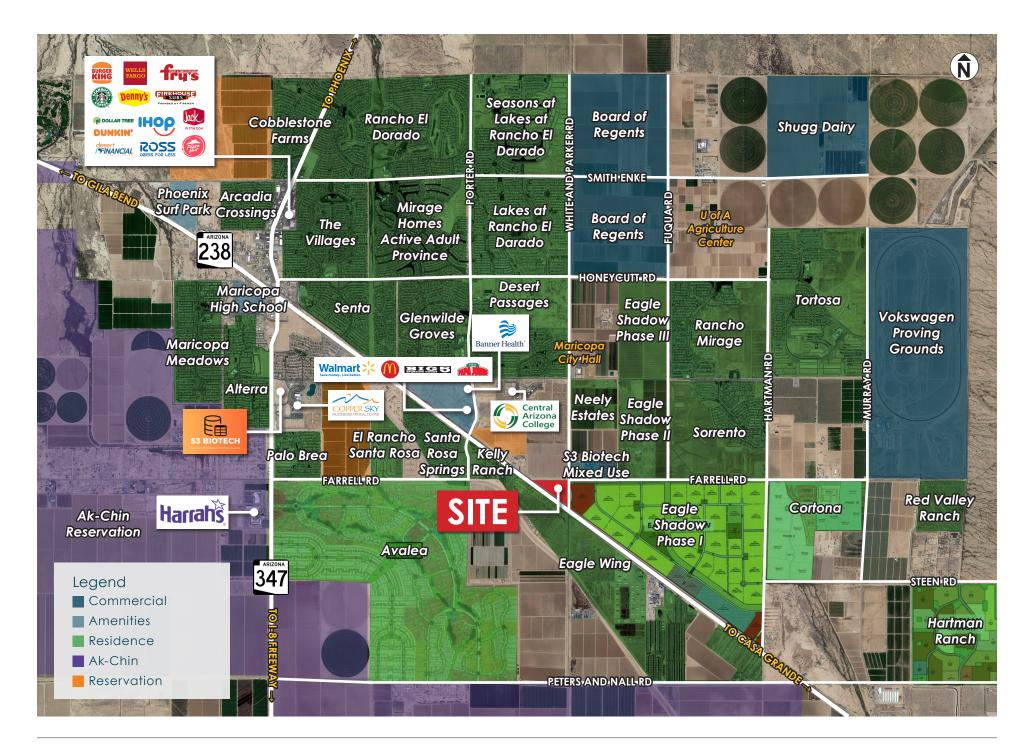


# Maricopa Land For Sale

Property Summary	
Total Size	±26 Acres
Parcel	510-49-001A & B
Location	NWC Maricopa-Casa Grande Hwy & White-Parker Rd
Zoning	CI-2 (Pinal County)

### Property Highlights

- Frontage along Maricopa-Casa Grande Highway
- Primary intersection with easy access to major highways, Maricopa City Hall, and other businesses/developments
- High visibility frontage along both Maricopa-Casa Grande Hwy and N White-Parker Rd, making it ideal for multiple types of commercial, industrial, and mixed uses (consult zoning code for specific uses)
- Development-friendly community



TRENT RUSTAN | TRUSTAN@CPIAZ.COM

MARICOPA HWY & WHITE PARKER RD

### Pinal County is at the Epicenter of America's Population Growth

The U.S. Census Bureau released its findings on the fastest-growing communities in the nation based on the data it collected in 2021. It found that among cities and towns with a population of 50,000 or more, **Casa Grande** grew at the seventh-fastest rate between 2020 and 2021, and its neighbor **Maricopa** was just behind in the eighth position.

**Casa Grande's** growth rate was measured at 6.2%, with its new population at 57,699, while **Maricopa** grew at a rate of 6.1% for a new population of 62,720. Maricopa Monitor - July 9, 2022



TRENT RUSTAN | TRUSTAN@CPIAZ.COM

# Nearby Developments

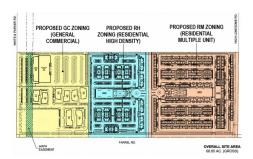


## S3 BioTech Plans 2.5M SF Multi-Use Campus in Maricopa, AZ

Globest.com | August 31, 2022

Development plans have been unveiled to build a \$762M multi-purpose campus—including a Life Science and Innovation Center, a Sports and Science Academy and a "SportsTainment District"—on a 52-acre site adjacent to Copper Sky Regional Park in the City of Maricopa, south of Phoenix.

S3 Biotech is planning a five-year project that will be built in three phases and encompass a total of more than 2.5M SF. The site is located at the southeast corner of State Route 47 and Bowlin Road.



# Council Approves Mixed-Use/Multi-Family Project near City Center

inMaricopa.com | January 27, 2023

S3 Biotech are looking to also develop a mixed use/multi-family project the northeastern corner of North White and Parker and West Farrell roads about a mile south of City Hall and east of the medical campus. Its 60 acres would include about 20 acres of mixed-use and commercial development along with two residential projects: a multi-story, garden-apartment community and a cottage-style duplex and four-plex.



#### **PHX Surf Park**

ABC15.com - April 25, 2023

Mesa-based PHX Surf LLC submitted plans in February 2023 for a now 30-acre site located at Loma and Green roads near State Route 238 in the city of Maricopa, about an hour south of downtown Phoenix.

The new plans include a 10-acre wave pool and surf center encompassed by a villa resort, amenities such as pickleball courts, a spa, retail and restaurant spaces and parking.



### Eagle Shadow Revives as Next Big Subdivision

inMaricopa.com | September 15, 2023

El Dorado Holdings wants to turn its long-planned subdivision of Eagle Shadow into reality. According to Chris Grogan, a partner at El Dorado Holdings, 320 acres will be in four or more sections. The full property is between Honeycutt Road to the north and Maricopa-Casa Grande Highway to the south. It is west of Rancho

TRENT RUSTAN | TRUSTAN@CPIAZ.COM

MARICOPA HWY & WHITE PARKER RD

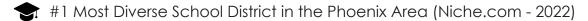


### Maricopa at a Glance

Maricopa offers residents and businesses the experience of a small-town atmosphere that is within a short distance to two major metropolitan areas.

- Maricopa is Arizona's 88th municipality, incorporated on October 15, 2003.
- The City's population is approximately 62,000. That is a 42.5% increase over 2010 Census Numbers.
  - Median Age = 33
  - Heads of Households with Bachelor's Degree or Higher = 65.2%
  - Average Household Income = \$86,000
- Maricopa is approximately 43 square miles, with a planning area of 233 square miles.

### Ranking



裔 #1 Best Place to Raise a Family (HomeSnack.net - 2020)

#3 Fastest Growing Cities (HomeSnack.net - 2021)

#4 Most Diverse Suburbs in Arizona (Niche.com - 2021)

#4 Safest Cities in Arizona (Alarms.org - 2021)

#9 Regions New Home Closings Surge (RL Brown - 2019)

#9 Safest Cities in Arizona (Safewise.com - 2021)

🐧 #8 Best Suburb to Buy a House in Phoenix (Niche.com - 2021)

#8 Best Places to Live in Arizona (AreaVibes.com - 2021)

TRENT RUSTAN | TRUSTAN@CPIAZ.COM

MARICOPA HWY & WHITE PARKER RD

# Maricopa Transportation



TRENT RUSTAN | TRUSTAN@CPIAZ.COM