Retail Property For Lease 82nd Ave/Southlake Mall Building

1441 E. 82ND AVE, MERRILLVILLE, IN 46410







For more information, please contact:

BRETT MCDERMOTT

Senior Vice President 219.864.0200 bmcdermott@latitudeco.com



1441 E. 82nd Ave, Merrillville, IN 46410



EXECUTIVE SUMMARY



OFFERING SUMMARY

Available SF: 3,298 SF

Lease Rate: \$10.00 SF/yr

Lease Type: NNN

Lot Size: 1.14 Acres

Building Size: 3298 SF

PROPERTY HIGHLIGHTS


- · Located just off the US 30 exit from I-65
- Former restaurant with drive-thru
- 3,298 SF now available for lease with visibility from US 30
- Aggressive rental rates
- · Located within proximity of over 1M SF of retail and shopping
- Strong presence of shopping and hotels nearby



1441 E. 82nd Ave, Merrillville, IN 46410



ADDITIONAL PHOTOS







1441 E. 82nd Ave, Merrillville, IN 46410




PROPERTY DESCRIPTION

PROPERTY OVERVIEW

3,298 SF now available in Merrillville, IN. Property was formerly used as a restaurant and has a drive-thru lane and pick-up window. Building sits on over 1 acre which gives ample parking for customers and employees. Located within the strongest corridor of retail in Northwest, IN. Within view of many national and local tenants.

LOCATION OVERVIEW

Located in Merrillville just off of US 30 and I-65. Just west of Southlake Mall across Mississippi. High traffic area with many offices and hotels nearby. The population of Merrillville was 35,246 at the 2010 census. Merrillville is located in the east-central portion of Lake County, in the Chicago metropolitan area.





1441 E. 82nd Ave, Merrillville, IN 46410



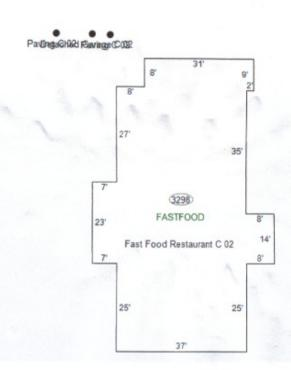
ADDITIONAL PHOTOS



1441 E. 82nd Ave, Merrillville, IN 46410



SITE PLAN



1441 E. 82nd Ave, Merrillville, IN 46410



LOCATION MAPS

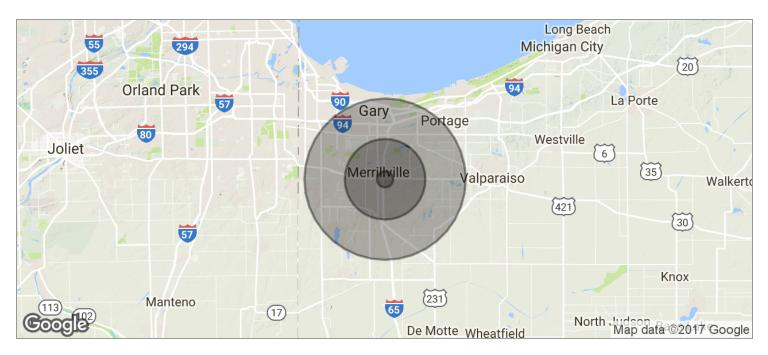




1441 E. 82nd Ave, Merrillville, IN 46410



DEMOGRAPHICS MAP



POPULATION	1 MILE	5 MILES	10 MILES	
TOTAL POPULATION	1,663	86,028	340,413	
MEDIAN AGE	40.4	36.6	37.5	
MEDIAN AGE (MALE)	35.1	34.4	35.5	
MEDIAN AGE (FEMALE)	44.0	39.5	39.2	
HOUSEHOLDS & INCOME	1 MILE	5 MILES	10 MILES	
HOUSEHOLDS & INCOME TOTAL HOUSEHOLDS	1 MILE 683	5 MILES 32,163	10 MILES 126,379	
TOTAL HOUSEHOLDS	683	32,163	126,379	

^{*} Demographic data derived from 2010 US Census