

175 Washington Street, Hartford, CT

FOR LEASE / SALE OPTION

.41 ACRE DEVELOPMENT SITE:

Lot approx. 17,880 SF

(80' x 220')

Ideal Use: Fast Food, Retail, Medical, Bank.

Located in Down Town Hartford CT. Close proximately to Hartford/Children's Hospital, Trinity College, State Offices/ State Capitol and Hartford Court House. High Traffic Count.



ERG COMMERCIAL

Elite Realty Group LLC

Real Estate Services

Commercial Services 45 CT Blvd, EH CT

860-202-5145

John J. Vercelli, Broker Francis M. Cosgrove, Broker

Gross Building Area	±3,884 SF (to be verified w/city)		Electric Service	(to be confirmed)	
Rentable / Useable Sq FT	±2692 (town data to be confirmed)		Air condition	unknown	
Year Built	1950		Heat Type	Gas (to be determined)	
Lot Size/ Acres Land Area	.41 Acres 17,880 SF		City Water / Well	City Water (to be confirmed)	
Frontage Side lot	80 feet on Wash 215 Feet	nington St with 2 curb cuts	City Sewer / Septic Sprinkler System	City Sewer unknown	
Construction Type	Concrete with Wood Structure & Brick exterior.		Seating: 134	Front - 52 Back - 82	
Roof Type	Flat		Zoning	MS-1	
Roof Age and Condition	To be determined (TBD)		Assessment	\$129,920	
Ceiling Height & Type	TBD		Taxes	\$9,652	
Basement (unfinished)	±892 SF – (to be confirmed)		Environmental Assessment	unknown	
Bathrooms	2		-		
Parking Drive-thru	26 – TBD Pending verification with city		*Lease Offering \$5,000 NNN - w/option		
Demographic Information	<u>Population</u>	Med House Hold Income	Traffic Count	±11,000 Avg Daily Volume	
1 Mile	33,724	\$33,372	Former Restaurant/Diner *This offering is for lease with option to purchase. •Offering Option Price: \$1,000,000		
3 Mile	161,263	\$41,402			
5 Mile	276,393	\$52,818			

E. R. G. Commercial

Elite Realty Group LLC


John Vercelli, Broker Phone: 860-202-5145

Email: jjvercelli@gmail.com

Francis Cosgrove, Broker Phone: 860-508-9810















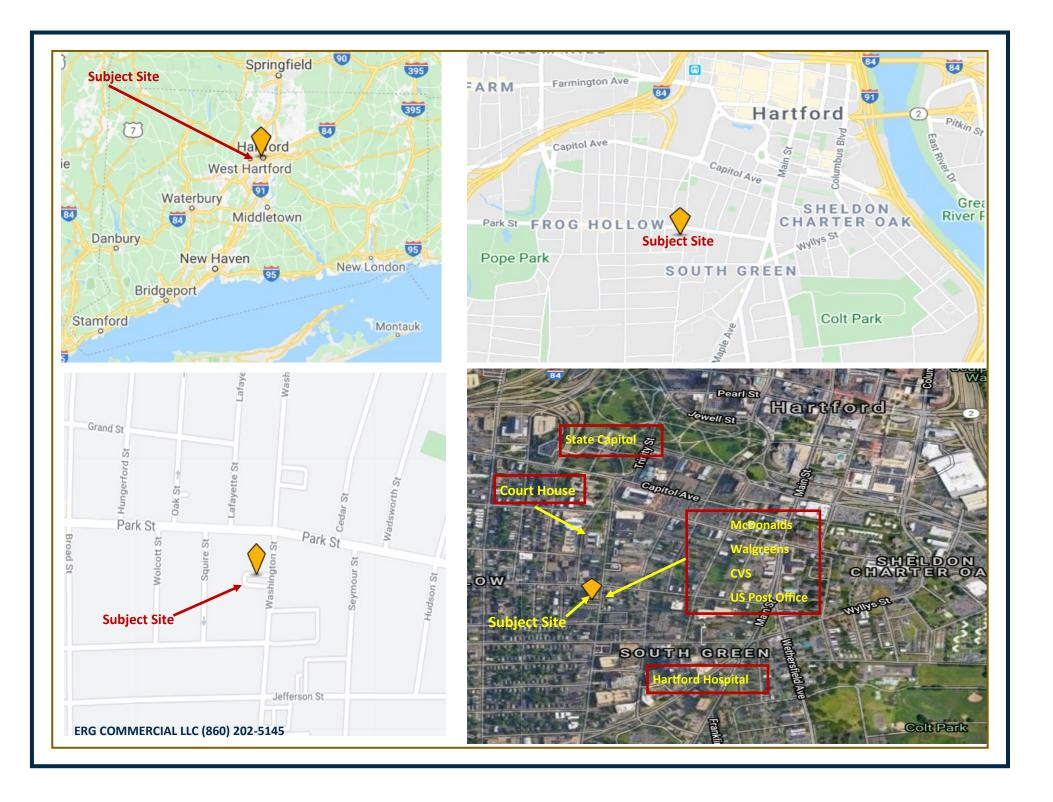
Subject Property

175 Washington St

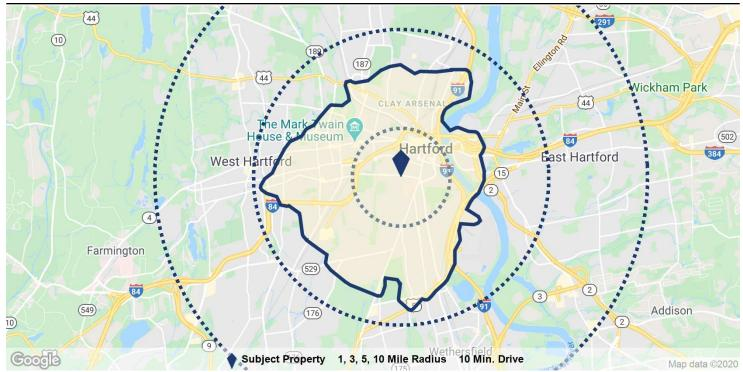
SITE PLAN



ERG COMMERCIAL LLC (860) 202-5145



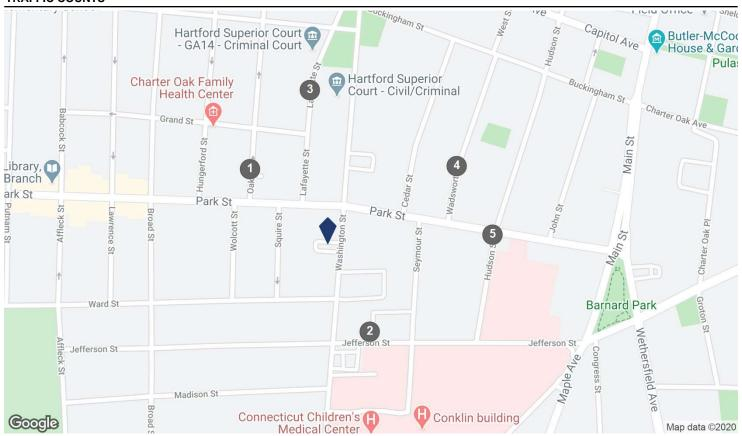
DEMOGRAPHICS



Population	1 Mile	3 Miles	5 Miles	10 Miles	10 Min. Drive
Population	33,724	161,263	276,393	587,508	113,730
5 Yr Growth	1.5%	-0.4%	-0.5%	-0.2%	-0.8%
Median Age	32	34	37	39	34
5 Yr Forecast	34	36	38	40	36
White / Black / Hispanic	61% / 27% / 62%	55% / 35% / 44%	60% / 30% / 31%	68% / 21% / 24%	57% / 33% / 52%
5 Yr Forecast	61% / 27% / 64%	55% / 35% / 46%	59% / 30% / 33%	67% / 22% / 25%	57% / 33% / 54%
Employment	82,390	162,668	236,843	453,146	52,859
Buying Power	\$418.8M	\$2.5B	\$5.6B	\$15.1B	\$1.6B
5 Yr Growth	6.6%	2.1%	1.0%	1.3%	3.0%
College Graduates	19.6%	20.2%	26.9%	32.4%	20.5%
Household					
Households	12,548	61,392	106,089	231,935	43,872
5 Yr Growth	1.8%	-0.4%	-0.6%	-0.2%	-0.7%
Median Household Income	\$33,372	\$41,402	\$52,818	\$64,925	\$35,777
5 Yr Forecast	\$34,951	\$42,430	\$53,639	\$65,956	\$37,123
Average Household Income	\$49,216	\$59,746	\$76,116	\$88,422	\$54,695
5 Yr Forecast	\$51,061	\$60,900	\$77,262	\$89,617	\$56,244
% High Income (>\$75k)	20%	27%	37%	44%	23%
Housing					
Median Home Value	\$161,384	\$195,897	\$229,353	\$240,277	\$188,119
Median Year Built	1963	1954	1956	1962	1952
Owner / Renter Occupied	10% / 90%	30% / 70%	48% / 52%	57% / 43%	23% / 77%



TRAFFIC COUNTS



COUNTS BY STREETS

Collection Street	Cross Street - Direction	Traffic Volume	Count Year	Dist from Subject
1 Oak St	Park St - S	1,269	2018	0.13 mi
2 Jefferson St	Washington St - W	10,136	2018	0.14 mi
3 Lafayette St	Grand St - S	1,237	2018	0.18 mi
4 Wadsworth St	Park St - S	1,837	2018	0.18 mi
5 Hudson St	Park St - N	7,196	2018	0.21 mi



Subject Property

175 Washington St

AERIAL VIEW



175 Washington Street, Hartford CT

Development Opportunity

ERG COMMERCIAL LLC

John J. Vercelli, Broker PH: (860) 202-5145

EM: Jjvercelli@gmail.com