

f ♥ in 513.489.3343 edgegp.com

WEST TOWN CENTRE - GROUND FLOOR RETAIL

6290 Glenway Avenue, Cincinnati, OH 45211

Up to 66,784 SF Available for LEASE or SALE



Property Details:

- Ground floor of former Dillards in Western Hills available for lease or sale.
- Building under full renovation.
- Potential to demise to smaller suites as desired.
- Located in the heart of the Western Hills retail corridor.

Demographics:			
2021 Estimates	1 Mile	3 Mile	5 Mile
Population	18,729	95,809	212,986
Households	8,059	39,985	86,498
Average Household Income	\$68,334	\$78,669	\$78,842
Total Number of Employees	5,772	19,200	49,212
Traffic Counts:			
ODOT 2021			ADT
Glenway Avenue			23,541
Contact:			
Zachary Schunn			
513.489.3343 x5 zschunn@edgegp.com			



• Area retailers include:

LET US GIVE YOU AN EDGE



128 East Second Street | Suite B | Covington, KY 41011 | 513.489.3343 | edgegp.com

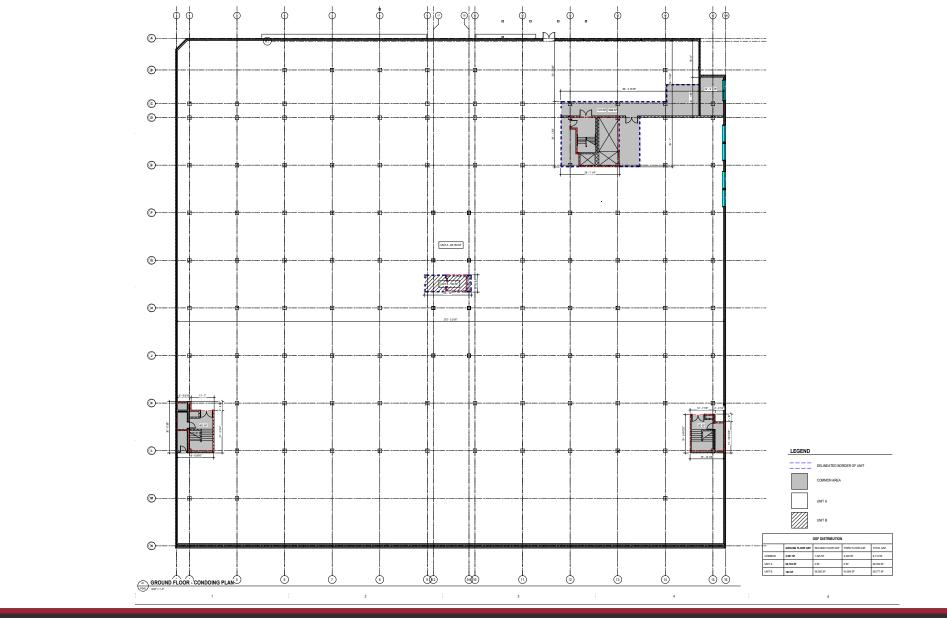
6290 Glenway Avenue, Cincinnati, OH 45211

Market Aerial



REAL ESTATE

6290 Glenway Avenue, Cincinnati, OH 45211



128 East Second Street | Suite B | Covington, KY 41011 | 513.489.3343 | edgegp.com

Proprietary to Edge Real Estate Group and confidential. Information contained herein has been obtained from sources deemed reliable, but is not guaranteed and is subject to change.

Floor Plan



6290 Glenway Avenue, Cincinnati, OH 45211

Summary Profile

2010-2020 Census, 2021 Estimates with 2026 Projections Calculated using Weighted Block Centroid from Block Groups

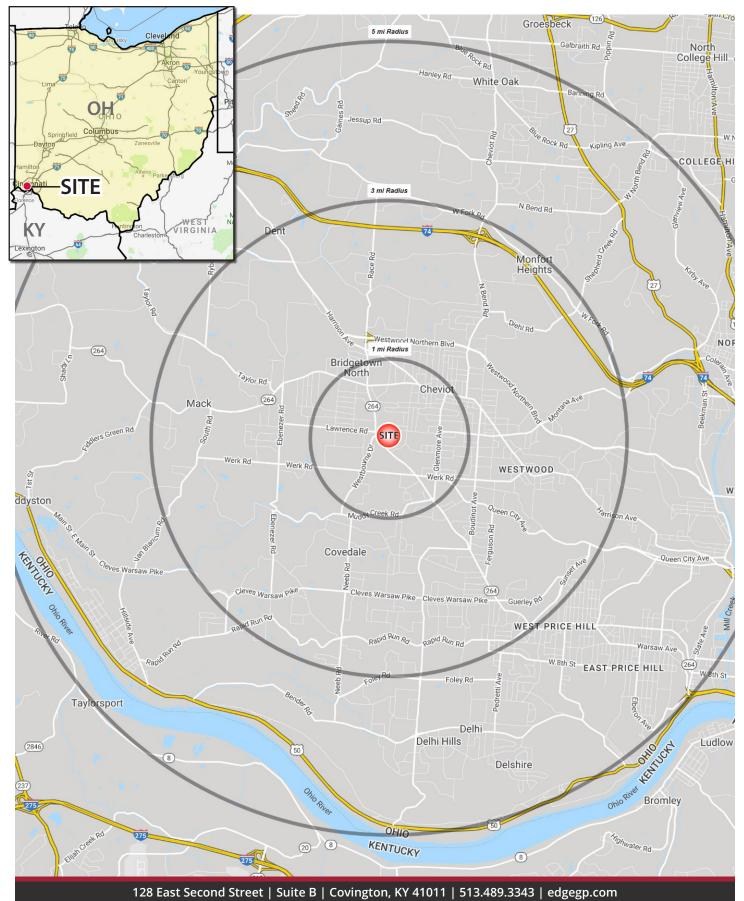


Lat/Lon: 39.1478/-84.6242

6290 Glenway Ave	1 mi	3 mi	5 mi
Cincinnati, OH 45211	radius	radius	radius
Population		-	
2021 Estimated Population	18,729	95,809	212,98
2026 Projected Population	18,801	96,126	214,32
2020 Census Population	18,719	95,804	213,094
2010 Census Population	18,142	93,516	211,169
Projected Annual Growth 2021 to 2026	-	-	0.19
Historical Annual Growth 2010 to 2021	0.3%	0.2%	
2021 Median Age	35.9	37.6	36.
Households			
2021 Estimated Households	8,059	39,985	86,49
2026 Projected Households	8,137	40,367	87,65
2020 Census Households	8,066	39,998	86,61
2010 Census Households	7,781	38,873	85,31
Projected Annual Growth 2021 to 2026	0.2%	0.2%	0.39
Historical Annual Growth 2010 to 2021	0.3%	0.3%	0.19
Race and Ethnicity			
2021 Estimated White	80.8%	71.1%	68.40
2021 Estimated Black or African American	11.1%	20.4%	22.39
2021 Estimated Asian or Pacific Islander	1.3%	1.6%	1.79
2021 Estimated American Indian or Native Alaskan	0.2%	0.2%	0.39
2021 Estimated Other Races	6.6%	6.7%	7.49
2021 Estimated Hispanic	3.5%	3.5%	4.00
Income			
2021 Estimated Average Household Income	\$68,334	\$78,669	\$78,84
2021 Estimated Median Household Income	\$60,304	\$61,360	\$61,77
2021 Estimated Per Capita Income	\$29,438	\$32,918	\$32,14
Education (Age 25+)			
2021 Estimated Elementary (Grade Level 0 to 8)	1.8%	2.0%	2.59
2021 Estimated Some High School (Grade Level 9 to 11)	5.4%	5.8%	7.19
2021 Estimated High School Graduate	36.5%	32.9%	31.99
2021 Estimated Some College	21.0%	19.9%	19.99
2021 Estimated Associates Degree Only	9.0%	9.1%	8.90
2021 Estimated Bachelors Degree Only	19.1%	20.2%	19.60
2021 Estimated Graduate Degree	7.3%	10.0%	10.00
Business			
2021 Estimated Total Businesses	656	2,059	4,66
2021 Estimated Total Employees	5,772	19,200	49,21
2021 Estimated Employee Population per Business	8.8	9.3	10
2021 Estimated Residential Population per Business	28.6	46.5	45

128 East Second Street | Suite B | Covington, KY 41011 | 513.489.3343 | edgegp.com

6290 Glenway Avenue, Cincinnati, OH 45211



6290 Glenway Avenue, Cincinnati, OH 45211



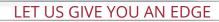




Contact: Zachary Schunn

513.489.3343 x5 zschunn@edgegp.com

128 East Second Street Suite B Covington, KY 41011 513.489.3343 edgegp.com





128 East Second Street | Suite B | Covington, KY 41011 | 513.489.3343 | edgegp.com