

Springfield Neighborhood Retail Plaza

106-126 ISLAND POND ROAD

Springfield, MA 01118

Presented By:

Kevin Jennings 413.731.7770

Jonathan Little

413.731.7770 x102

kevin@jennings-re.com jonathan@jennings-re.com



106-126 Island Pond Road Springfield, MA 01118

Executive Summary





OFFERING SUMMARY

Lease Rate:	\$17-\$20 SF/yr (NNN)		
Building Size:	32,552 SF		
Available SF:	Unit 1 - 16,506 SF Unit 2 - 4,200 SF Unit 3 - 2090 SF		
Lot Size:	6.834 Acres		
Year Built:	1974		
Zoning:	Business B		

PROPERTY OVERVIEW

Multiple retail leasing opportunities are now available at a highly visible retail plaza in the East Forest Park section of Springfield. Recently purchased by one of its current tenants, the plaza is set to undergo significant reinvestment and revitalization, transforming it into a vibrant neighborhood shopping destination. Current tenants include Bank of America, Advanced Auto Parts, and Nathan Bill's Bar & Restaurant. A variety of suite sizes are available to accommodate a wide range of tenant requirements, with a potential pad site also under consideration. With over 10,000 vehicles passing by daily on Island Pond Road (2024 MassDOT), this plaza offers exceptional visibility and an exciting opportunity to establish or grow your business in a thriving community.

PROPERTY HIGHLIGHTS

RETAIL SPACE AVAILABLE IN HIGHLY VISIBLE NEIGHBORHOOD PLAZA

MORE THAN 10,000 CARS A DAY ON ISLAND POND ROAD

PLAZA UNDER NEW OWNERSHIP

GOOD DEMOGRAPHIC WITH A STRONG LOCAL ANCHOR TENANT

Presented By:

Kevin Jennings 413.731.7770

Jonathan Little

413.731.7770 x102

kevin@jennings-re.com jonathan@jennings-re.com



106-126 Island Pond Road Springfield, MA 01118

Additional Photos









Presented By:

Kevin Jennings 413.731.7770

Jonathan Little 413.731.7770 x102

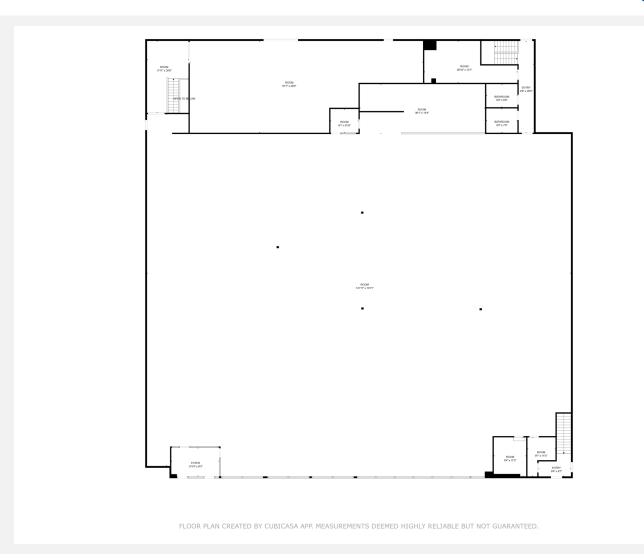
kevin@jennings-re.com jonathan@jennings-re.com



73 Chestnut Street Springfield, MA 01103

106-126 Island Pond Road Springfield, MA 01118

Floor Plan - 16,506 SF



Presented By:

Kevin Jennings 413.731.7770

kevin@jennings-re.com

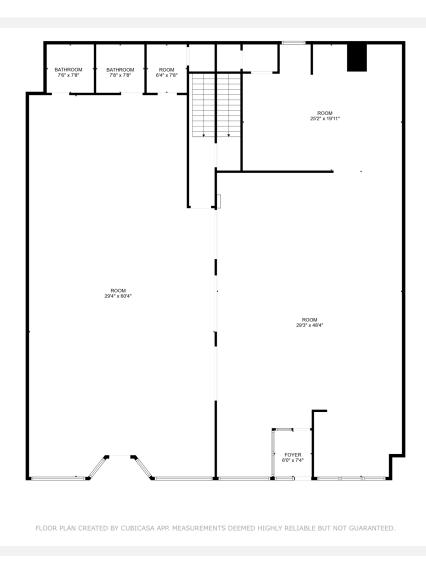
Jonathan Little

5.731.7770 413.731.7770 x102



106-126 Island Pond Road Springfield, MA 01118

Floor Plan - 4,200 SF



Presented By:

Kevin Jennings 413.731.7770

Jonathan Little 413.731.7770 x102

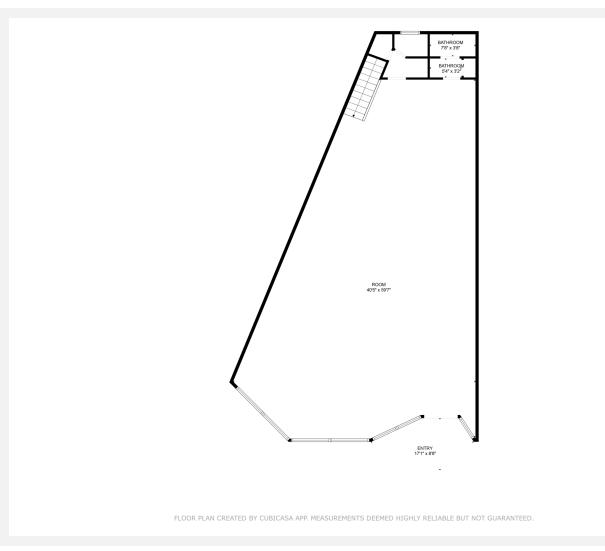
kevin@jennings-re.com j

jonathan@jennings-re.com



106-126 Island Pond Road Springfield, MA 01118

Floor Plan - 2,090 SF



Presented By:

Kevin Jennings 413.731.7770

Jonathan Little 413.731.7770 x102

kevin@jennings-re.com jonathan@jennings-re.com



106-126 Island Pond Road Springfield, MA 01118

Demographics Map & Report

POPULATION	1 MILE	3 MILES	5 MILES
Total Population	28,504	130,201	233,571
Average Age	35	38	40
Average Age (Male)	33	37	38
Average Age (Female)	36	40	41
HOUSEHOLDS & INCOME	1 MILE	3 MILES	5 MILES
Total Households	9,282	48,970	90,270

 HOUSEHOLDS & INCOME
 1 MILE
 3 MILES
 5 MILES

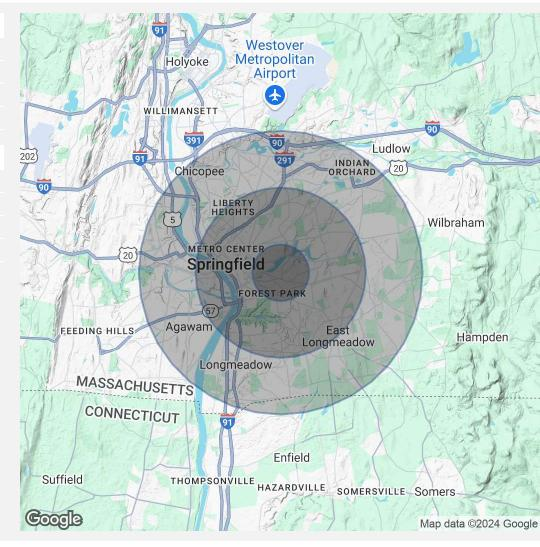
 Total Households
 9,282
 48,970
 90,270

 # of Persons per HH
 3.1
 2.7
 2.6

 Average HH Income
 \$65,004
 \$72,427
 \$84,041

 Average House Value
 \$234,392
 \$274,887
 \$300,748

Demographics data derived from AlphaMap



Presented By:

Kevin Jennings 413.731.7770

Jonathan Little

413.731.7770 x102

kevin@jennings-re.com jonathan@jennings-re.com



73 Chestnut Street Springfield, MA 01103

106-126 Island Pond Road Springfield, MA 01118

Retailer Map



Presented By:

Kevin Jennings

413.731.7770

Jonathan Little 413.731.7770 x102

kevin@jennings-re.com jonathan@jennings-re.com



73 Chestnut Street Springfield, MA 01103



