



### **5229 Wrightsboro Rd**

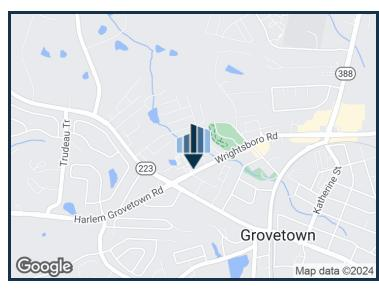
Grovetown, GA 30813

#### **Property features**

Listing Price: \$850,000 Property Size: 1.03 Acres Price Per Acre: \$825,243

Parcel ID: G01 004C

Zoning: GC - General Commercial



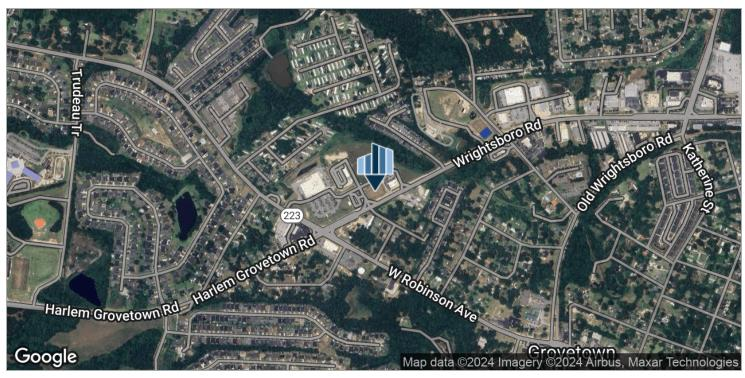
Presented By:

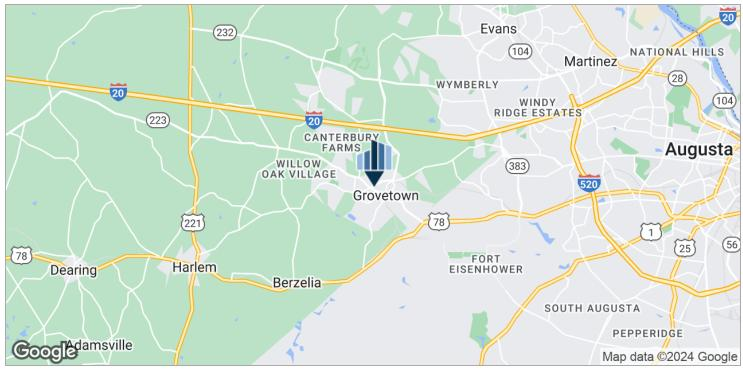


#### **5229 WRIGHTSBORO RD**

GROVETOWN, GA 30813

## Land For Sale





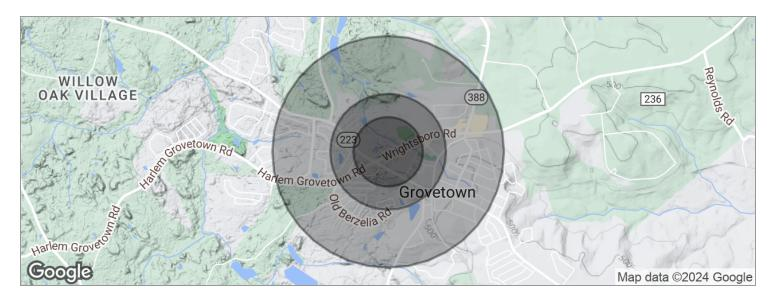
Presented By:



## **5229 WRIGHTSBORO RD**

GROVETOWN, GA 30813

# Land For Sale



POPULATION	0.3 MILES	0.5 MILES	1 MILE
Total population	1,325	3,484	8,799
Median age	34	33	34
Median age (male)	32	32	33
Median age (Female)	35	35	35
HOUSEHOLDS & INCOME	0.3 MILES	0.5 MILES	1 MILE
HOUSEHOLDS & INCOME  Total households	<b>0.3 MILES</b> 504	<b>0.5 MILES</b> 1,283	1 MILE 3,178
Total households	504	1,283	3,178

<sup>\*</sup> Demographic data derived from 2020 ACS - US Census