6004 Rex, GA 30273



### PROPERTY DESCRIPTION

The property includes a strip retail shops which includes, a Tire Shop, Restaurant and also a Bill-Board along with 1+ acre of Commercial Land that can be developed for additional retails or other commercial building. Has access to utilities and Sewer.

#### PROPERTY HIGHLIGHTS

- Great location,
- 231 feet of frontage on GA-42
- · Mix of retail and Commercial land
- Plenty of Parking spaces
- Commercial Zoned land for expansion and other needed development

### **OFFERING SUMMARY**

\$560,000
1.48 Acres
1,872 SF
Commercial-GB
12139B B002

DEMOGRAPHICS	1 MILE	5 MILES	10 MILES
Total Households	2,897	48,761	196,323
Total Population	8,814	131,867	510,880
Average HH Income	\$57.646	\$63.045	\$61.676

Adam Shekarabi

770 632 1774



SALE

# HIGHWAY 42

6004 Rex, GA 30273

### **LOCATION INFORMATION**

Building Name	Highway 42
Street Address	6004
City, State, Zip	Rex, GA 30273
County	Clayton
Market	Clayton
Sub-market	Clayton County/ REX
Cross-Streets	Highway 42 & Rex Road

#### PROPERTY INFORMATION

Property Type	Retail
Property Subtype	Street Retail
Zoning	Commercial-GB
Lot Size	1.48 Acres
APN #	12139B B002

## **PARKING & TRANSPORTATION**

## **UTILITIES & AMENITIES**




**Adam Shekarabi** 770 632 1774



SALE HIGHWAY 42

6004 Rex, GA 30273







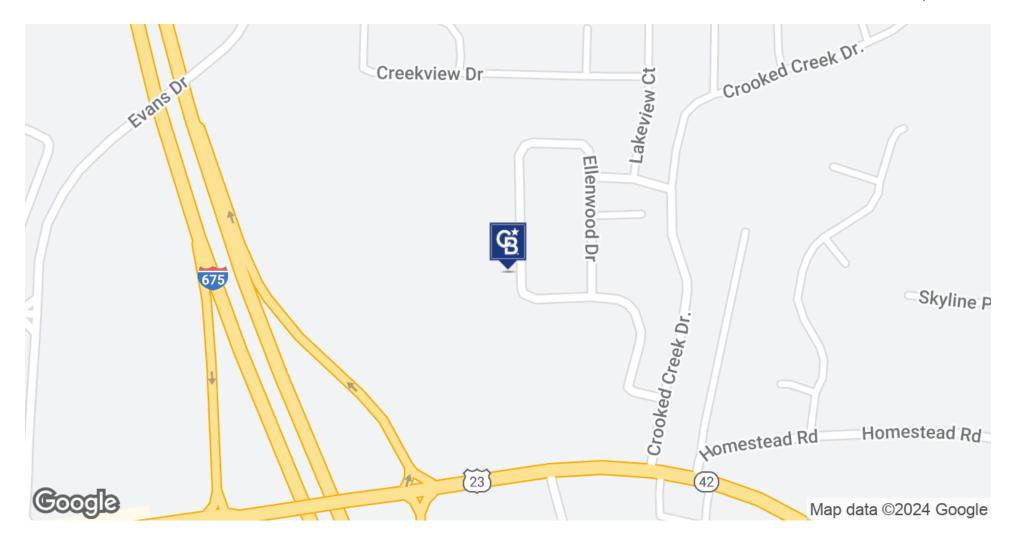
**Adam Shekarabi** 770 632 1774



SALE

# HIGHWAY 42

6004 Rex, GA 30273



Adam Shekarabi 770 632 1774



SALF

# HIGHWAY 42

6004 Rex, GA 30273

POPULATION	1 MILE	5 MILES	10 MILES
Total Population	8,814	131,867	510,880
Average Age	30.8	35.7	36.1
Average Age (Male)	24.2	33.2	33.5
Average Age (Female)	32.2	37.1	38.2
HOUSEHOLDS & INCOME	1 MILE	5 MILES	10 MILES
Total Households	2,897	48,761	196,323

3

\$57,646

\$110,968

2.7

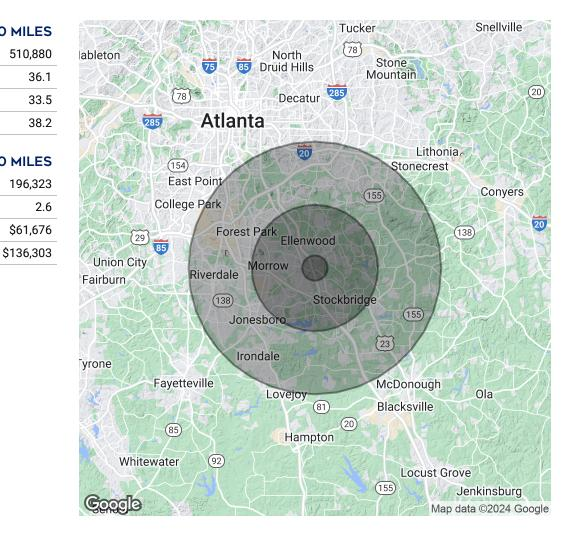
\$63,045

\$127,606

2020 American Community Survey (ACS)

# of Persons per HH Average HH Income

Average House Value



Adam Shekarabi 770 632 1774

