

12121-12191 KATY FREEWAY , HOUSTON, TX 77079



OFFERING SUMMARY

Lot Size:

50 SE =

9.56 Acres

PROPERTY OVERVIEW

Available SF: 8,550 SF

The Tully Shopping Center is located on Katy Freeway between Dairy Ashford and North Kirkwood in the West Memorial/Energy Corridor of Houston Texas. The center has clear visibility from I-10 with direct access from Dairy Ashford.

Lease Rate: Call For Rates

PROPERTY HIGHLIGHTS

- I-10 Frontage
- Close Proximity to City Centre & Memorial City.
- · Large space available on Pylon
- Approximately 529 Parking Spaces
- National Tenants presence

Building Size: 127,116 SF

• Dense Commercial area: Retail, Hotel, Office Buildings

Renovated: 2008

FOR INFORMATION CALL

property to determine if it is suitable for your intended purpose.

P:713.785.6272 or Email Frontdesk@silvestriusa.com

Silvestri Investments

1215 Gessner Road, Houston, Texas 77055

For Lease

TULLY SHOPPING CENTER

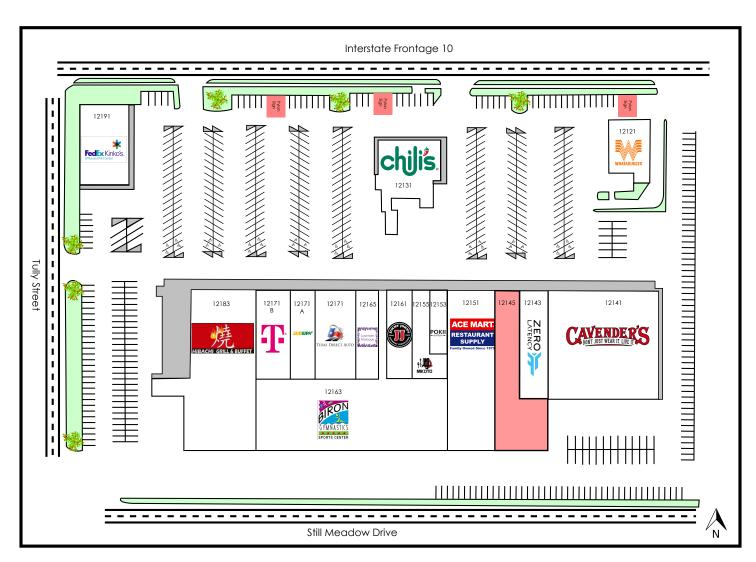
SILVESTRI
—INVESTMENTS —





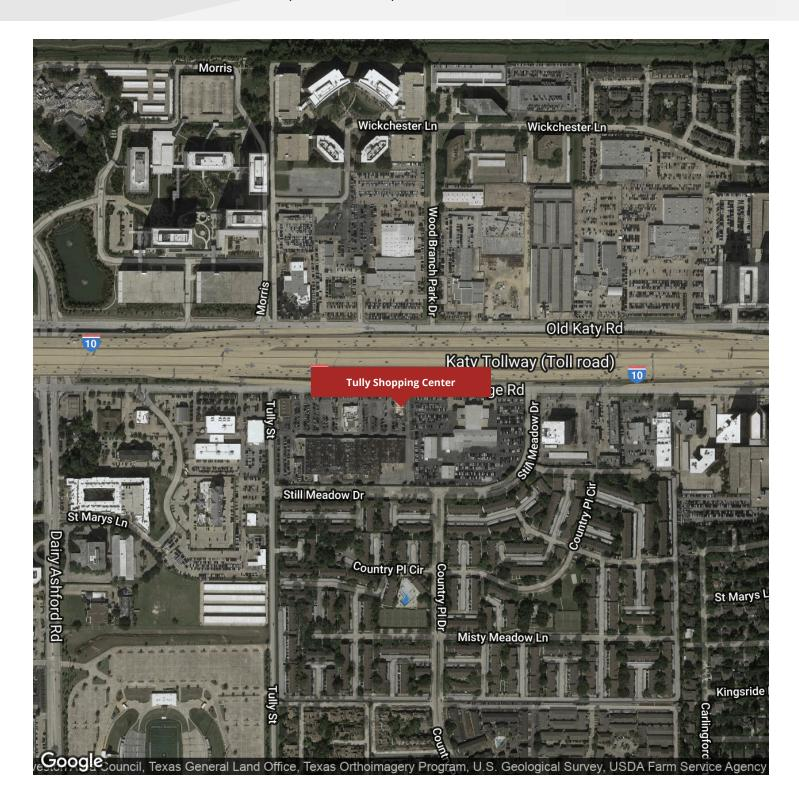


12121 KATY FREEWAY, HOUSTON, TX 77079

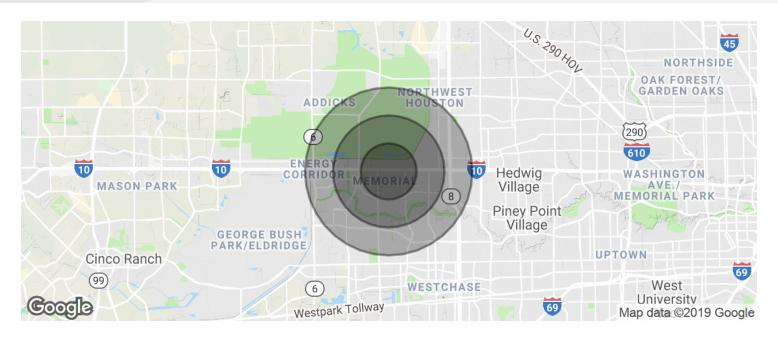


CURREN	T TENANTS				
Building	1				
12121 12131 12141 12143 12145 12151 12153 12155 12161 12163 12165	Whataburger Chili's Cavender's Boot City Zero Latency AVAILABLE Ace Mart Pokii Eatery Mikoto Ramen & Sushi Jimmy Johns Biron Gymnastics Lavender Massage	4,820 SF 5,785 SF 20,000 SF 5,100 SF 8,550 SF 17,695 SF 1,385 SF 3,000 SF 1,688 SF 31,552 SF 2,075 SF	12171 12171-A 12171-B 12183 12191	Texas Direct Auto Subway T-Mobile Hibachi Grill & Buffet Fed Ex Kinko's	4,000 SF 1,500 SF 3,093 SF 17,890 SF 6,000 SF









POPULATION	1 MILE	2 MILES	3 MILES
Total population	12,173	36,403	81,387
Median age	35.4	38.3	39.2
Median age (Male)	35.0	38.2	39.4
Median age (Female)	35.4	38.2	39.3
HOUSEHOLDS & INCOME	1 MILE	2 MILES	3 MILES
HOUSEHOLDS & INCOME Total households	1 MILE 4,580	2 MILES 14,460	3 MILES 34,614
Total households	4,580	14,460	34,614

^{*} Demographic data derived from 2010 US Census



