LAND FOR SALE 1.05 +/- Acres Available





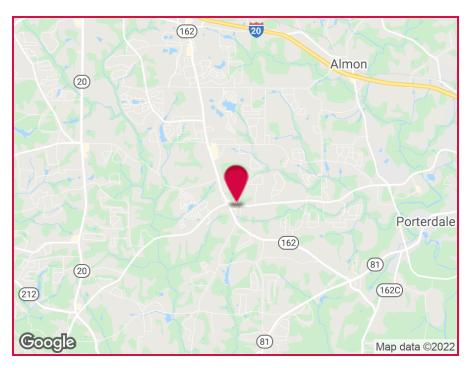
Brown Bridge Road, Covington, GA 30016

OFFERING SUMMARY

Lot Size: 1.05 Acres

PROPERTY HIGHLIGHTS

- Access to All Utilities
- Level Topo
- Detention in Place
- Subject Property Approximately 4 Miles from I-20 (Salem Road Exit)
- Possible Assemblage w/Neighboring 2.3+/- Acres In Newton County's Salem Overlay District (Tier 3)



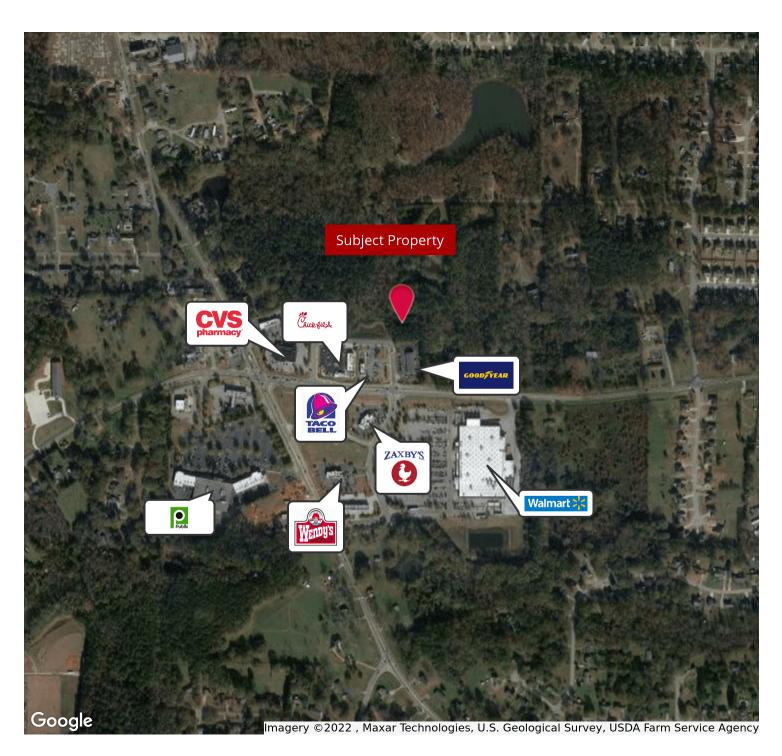
JASON MCCART, SIOR

Senior Vice President 770.601.5451 jmccart@kingindustrial.com For More Information Contact:

SALLY TENNANT, SIOR







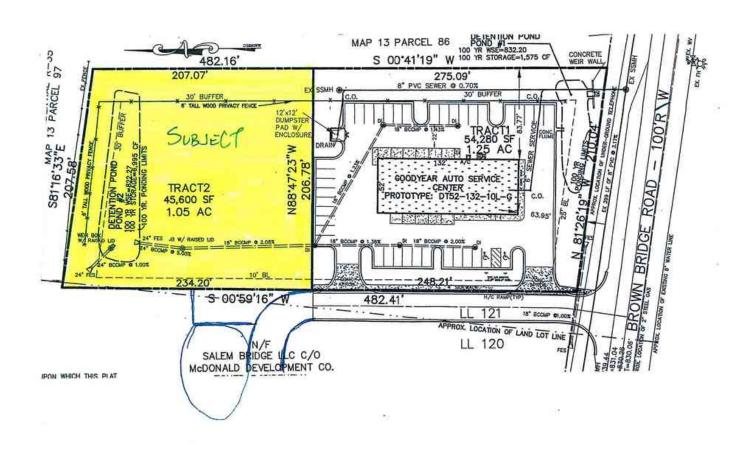
JASON MCCART, SIOR

Senior Vice President 770.601.5451 jmccart@kingindustrial.com For More Information Contact:

SALLY TENNANT, SIOR







SURVEY

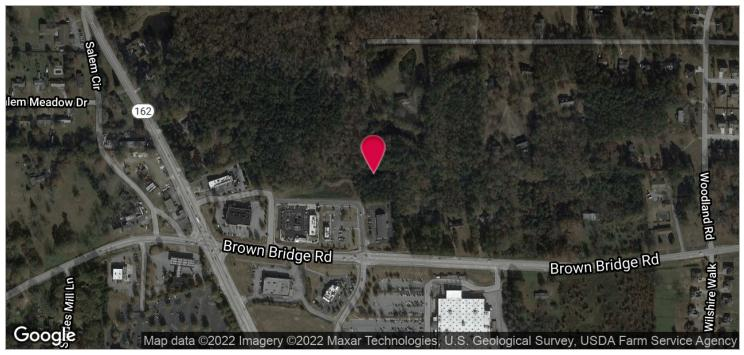
JASON MCCART, SIOR

Senior Vice President 770.601.5451 jmccart@kingindustrial.com For More Information Contact:

SALLY TENNANT, SIOR









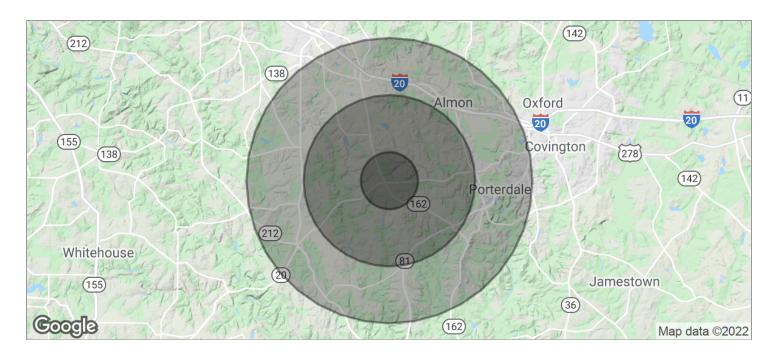
JASON MCCART, SIOR

Senior Vice President 770.601.5451 jmccart@kingindustrial.com For More Information Contact:

SALLY TENNANT, SIOR







POPULATION	1 MILE	3 MILES	5 MILES	
TOTAL POPULATION	4,623	35,814	74,962	
MEDIAN AGE	32.9	33.5	34.3	
MEDIAN AGE (MALE)	30.2	30.7	31.8	
MEDIAN AGE (FEMALE)	34.6	35.0	35.5	
HOUSEHOLDS & INCOME	1 MILE	3 MILES	5 MILES	
TOTAL HOUSEHOLDS	1,619	12,316	25,567	
# OF PERSONS PER HH	2.9	2.9	2.9	
AVERAGE HH INCOME	\$57,103	\$61,107	\$64,331	
AVERAGE HOUSE VALUE	\$151,627	\$151,217	\$154,952	
RACE	1 MILE	3 MILES	5 MILES	
% WHITE	33.7%	38.4%	44.7%	
% BLACK	59.5%	54.8%	48.6%	
% ASIAN	0.7%	1.2%	1.7%	
% HAWAIIAN	0.0%	0.0%	0.1%	
% INDIAN	0.3%	0.4%	0.5%	
% OTHER	1.8%	1.7%	1.5%	
ETHNICITY	1 MILE	3 MILES	5 MILES	
% HISPANIC	6.1%	6.2%	6.1%	

^{*} Demographic data derived from 2010 US Census

For More Information Contact:

JASON MCCART, SIOR

Senior Vice President 770.601.5451 jmccart@kingindustrial.com SALLY TENNANT, SIOR

