INDUSTRIAL PROPERTY FOR SALE





EXECUTIVE SUMMARY

ULTRA METRIC TOOL 2950-2958 N. LEAVITT ST. | CHICAGO, IL 60618



OFFERING SUMMARY

Sale Price: \$1,995,000.00

Lot Size: 0.27 Acres

Year Built: 1990

Building Size: 13,059 SF

Zoning: M1

Market: Chicago

Submarket: Lakeview

Real Estate Taxes: \$35.697

PROPERTY OVERVIEW

Brian Properties, Inc. is pleased to present a versatile 13,059 sq ft industrial property with a mix of single and two-story spaces on 11,931 sq ft of land. Features include a drive-in door and exceptional condition, suitable for multi-tenant use or a single occupier. The property offers rare zoning for the neighborhood and has the potential for redevelopment into residential, presenting a unique investment opportunity in a strategic location.

LOCATION OVERVIEW

The subject property is an outstanding industrial opportunity located in the high-traffic Lakeview neighborhood of Chicago. The property is situated at the intersection of Clybourn Ave., Leavitt St., & Wellington Ave. providing excellent visibility and access.

PROPERTY HIGHLIGHTS

• Occupancy options: suitable for a single user or divisible into multiple units

Powerful infrastructure: equipped with 1800 amps of 3-phase electric service

Climate-controlled warehouse with air conditioning

Spacious design featuring 12-foot high ceilings

• Functional space distribution: 85% warehouse, 15% office space

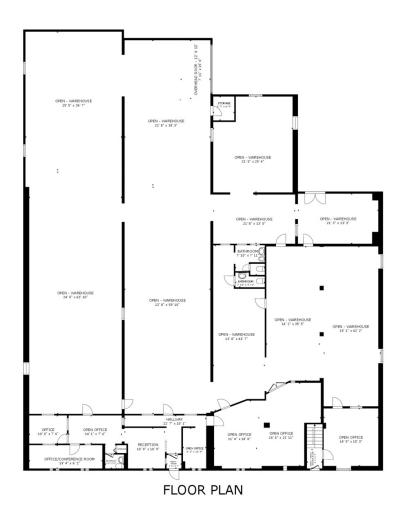
BRIAN PROPERTIES, INC.



FLOOR PLANS

ULTRA METRIC TOOL 2950-2958 N. LEAVITT ST. | CHICAGO, IL 60618

360° VIRTUAL TOUR



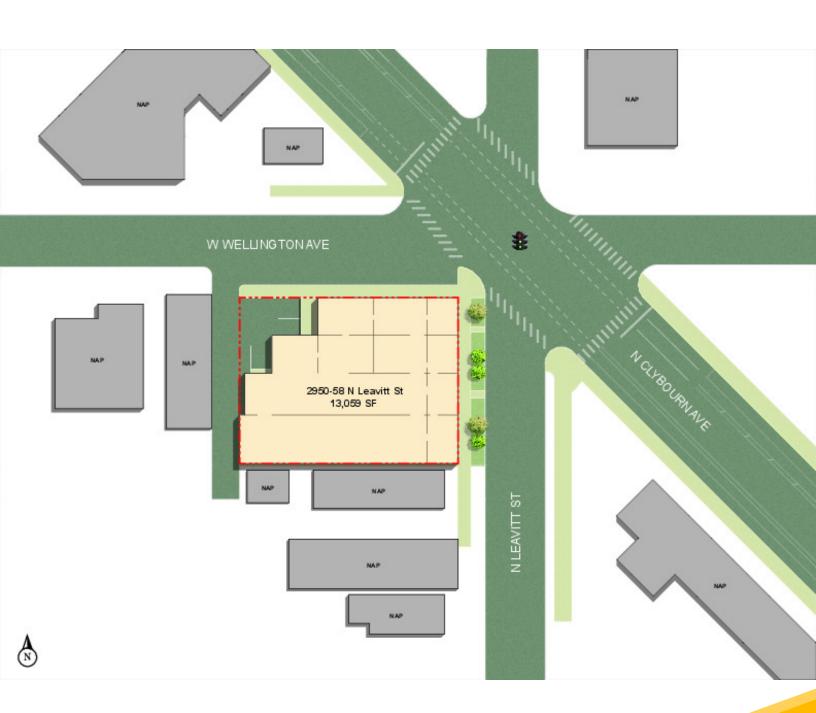


SIZES AND DIMENSIONS ARE APPROXIMATE, ACTUAL MAY VARY.





SITE PLANS





PLAT OF SURVEY

ULTRA METRIC TOOL 2950-2958 N. LEAVITT ST. | CHICAGO, IL 60618

PROFESSIONALS ASSOCIATED SURVEY, INC.

7100 N, TRIPP AVENUE LINCOLNWOOD, ILLINOIS 60712

PLAT OF SURVEY

TEL: (847) 675-3000 FAX: (847) 675-2167 e-mail: prosurv1@sbeglobal.ac.

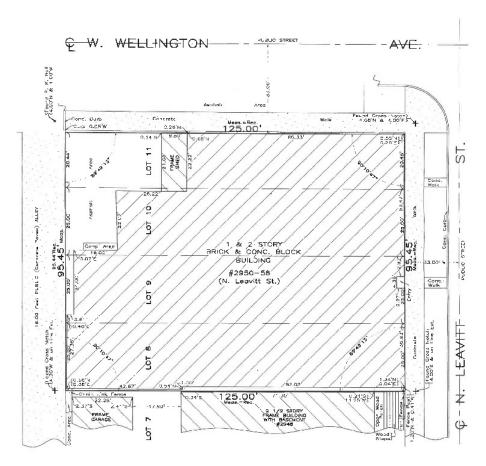




LOTS S. 9, 10 AND 11 IN BLOCK 5 IN CLYBOURN AVENUE ADDITION TO LAKEVIEW AND CHICAGO, A SLEDIVISION OF THE WEST 1/2 OF THE NORTHWEST 1/4 IN SECTION 30, TOWNSHIP 40 NORTH, RANGE 14, SAST OF THE THIRD PRINCIPAL MERIDIAN, IN COOK COUNTY, BLINDIS.

TOTAL NET AREA: 11,931.19 SQ.F1. - 0.2739 ACRES

CCMMONLY KNOWN AS: 2950-58 NORTH LEAVITT STREET, CHICAGO, ILLINOIS.



UPDATE: September 12, 2005 (Dot: of Field Work)

NULLPING LINES AND KASEMENTS ARE SHOWN ONLY WHERE THEY ARE SO RECORDED IN THE MAPS, OTHERWISE REPERTUONS OF THE PROPERTY OF TH

Scale: tizzh = 16 Date of Field Work: Fébruarry t, 2005 Ordered by: Ultra-Metric Tool Company THIS PROFESSIONAL SHRVICE CONFORMS TO THE CURRENT ILLINOIS MINIMUM STANDARDS FOR A BOUNDARY SURVEY. THIS SURVEY HAS BEEN ORDERED FOR SURFACE DIMERSIONS ONLY, NOT FOR ELEVATIONS, THIS IS NOT AN ALTA SURVEY.

COMPARE ALL POINTS BEFORE BUILDING BY SAME AND AT ONCE REPORT ANY DIFFERENCE.

AT ONCE HEPOREL ANY LIFTERENCE.
STAR of Elliods
Country of Cock
We, PROFESSIONALS ASSOCIATED SURVEY INC., to hereby
earthy first we have inversed the above described jusqu'et and that
the best of our experience, the just hereon drops is also wounde
to the best of our experience, the just hereon drops is also wounder
to the best of our experience, the professional professional and the control of the professional professional and the professional professiona



PROPERTY DETAILS

ULTRA METRIC TOOL 2950-2958 N. LEAVITT ST. | CHICAGO, IL 60618

LOCATION INFORMATION

Building Name	Ultra Metric Tool
Street Address	2950-2958 N. Leavitt St.
City, State, Zip	Chicago, IL 60618
County	Cook
Market	Chicago
Sub-market	Lakeview
Cross-Streets	Clybourn Ave., Leavitt St., Wellington Ave.
Side of the Street	Southwest
Signal Intersection	Yes
Road Type	Paved
Market Type	Large
Nearest Highway	I-94
Nearest Airport	O'Hare International

BUILDING INFORMATION

DUILDING INFORMATION	
Building Size	13,059 SF
Minimum Ceiling Height	12 ft
Number of Floors	2
Year Built	1990
Gross Leasable Area	13,059 SF
Construction Status	Existing
Warehouse %	85.0%
Condition	Excellent
Free Standing	Yes
Walls	Brick & Block Construction

PROPERTY INFORMATION

Property Type	Industrial
Property Subtype	Warehouse/Distribution
Zoning	M1
Lot Size	11,931 SF
APN #	14-30-114-035-0000; 14-30- 114-034-0000; 14-30-114-033- 0000
Lot Frontage	95.45 ft
Lot Depth	125 ft
Corner Property	Yes
Power	Yes

PARKING & TRANSPORTATION

Street Parking	Yes
Parking Type	Surface
Number of Parking Spaces	12

UTILITIES & AMENITIES

Gas / Propane	Υ	'es

TAXES & VALUATION

Taxes	\$35,697.00
Foreclosure / Distressed	No



ADDITIONAL PHOTOS















ADDITIONAL PHOTOS








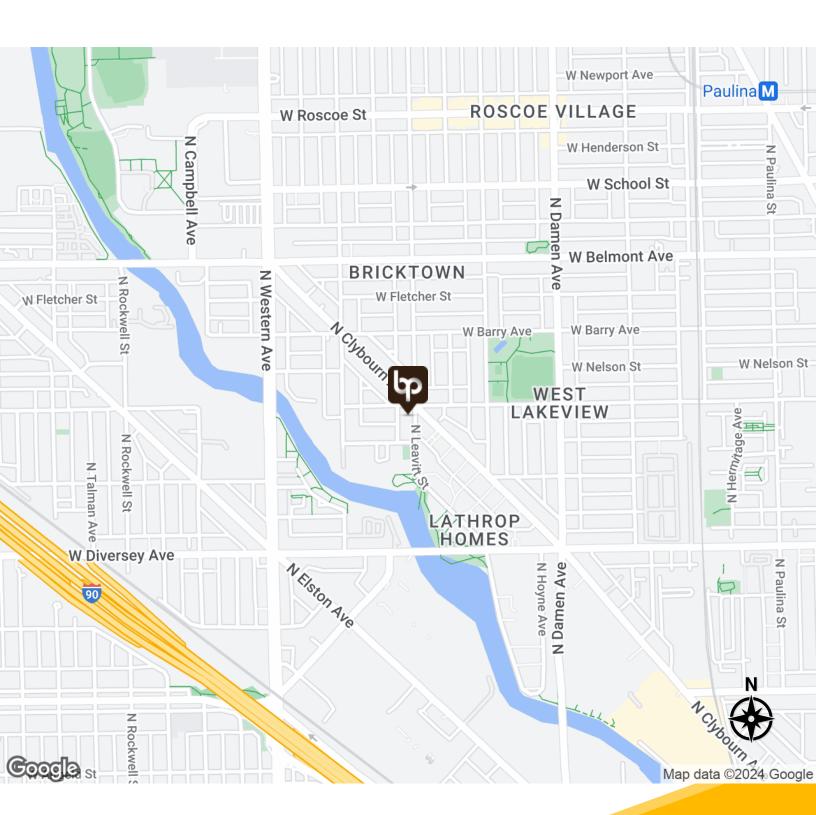






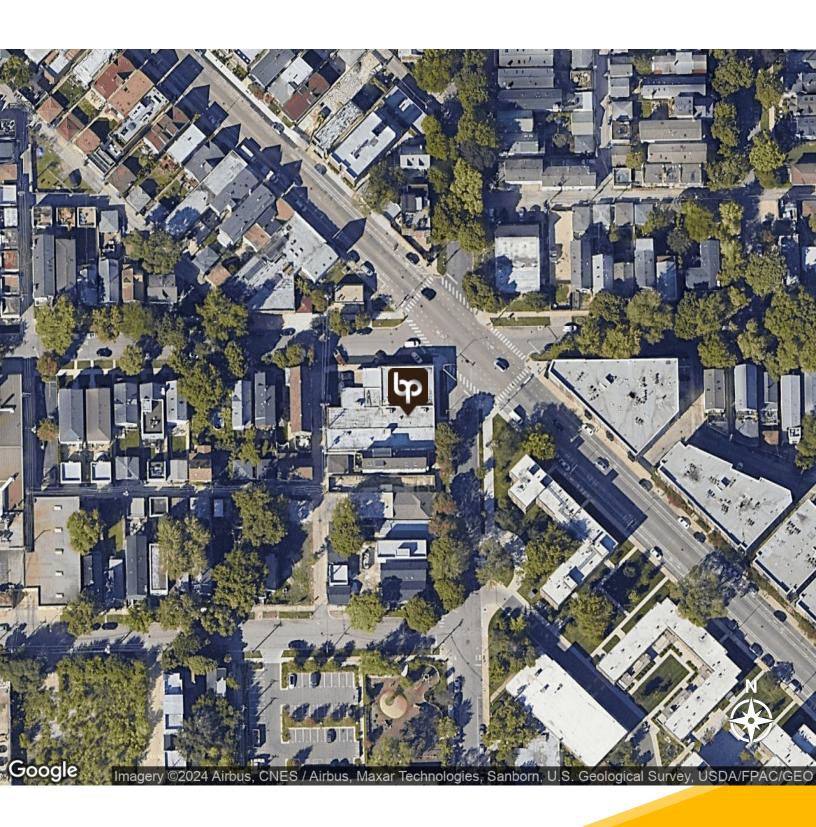


LOCATION MAP





AERIAL MAP



BRIAN PROPERTIES, INC.

2045 S. Arlington Heights Rd. Suite #100 Arlington Heights, IL 60005 www.brianproperties.com The information furnished herein is from sources deemed reliable and is subject to inspection and verification by all parties relying on it. No liability for its accuracy, errors, or omissions is assumed by Brian Properties, Inc. Price is subject to change listing may be withdrawn without notice.

