

1414-1418 DIX HWY

1414-1418 Dix Highway, Lincoln Park, MI 48146



FOR SALE & LEASE

EXCLUSIVELY LISTED BY:

FRANK RAKIPI

Vice President

frakipi@thomasduke.com



OFFERING SUMMARY: 1414-1418 Dix Highway | Lincoln Park, MI 48146



PROPERTY OVERVIEW

Renovated Office Building for Sale or Lease

OFFERING SUMMARY

Sale Price Was: \$325,000

Sale Price Now: \$239,000

Lease Rate: \$10.00 SF/yr, NNN

Building Size: 3,400 SF

Year Built: 1951

Zoning: Neighborhood Business

PROPERTY HIGHLIGHTS

- 3,400 SF
- Upgrades Throughout
- Excellent User Opportunity
- Convenient Location
- Minutes to Southfield Road, i94, and i75.





BUILDING/PROPERTY INFORMATION: 1414-1418 Dix Highway | Lincoln Park, MI 48146

BUILDING INFORMATION

Price/SF: \$70.29 Building Size: 3,400 SF Year Built: 1951 Number of Floors: 1

Utilities: City Water & Sewer

PROPERTY INFORMATION

Lot Size: 0.11 Acres Property Type: Office

Property Subtype: Office Building

Summer - \$4,938.57 Winter - \$876.50 2024 Taxes:

Zoning Neighborhood Business

Dix Hwy - 19,996 vpd Southfield Rd - 50,782 vpd i75 - 96,077 vpd Traffic Count:

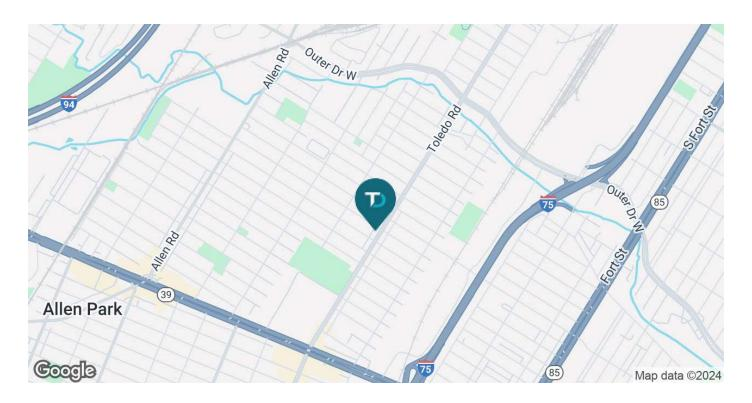
DE752A TO 754A LOTS 752 754 INCL. EXC THE ELY 17 F

Legal Description: THEREOF DIX BOULEVARD VILLAS NO. 1 SUB PC 49, 51 L52 P18 WCR

APN: 45-005-01-0752-301

LOCATION INFORMATION

Located on the West side of Dix-Toledo Highway.






























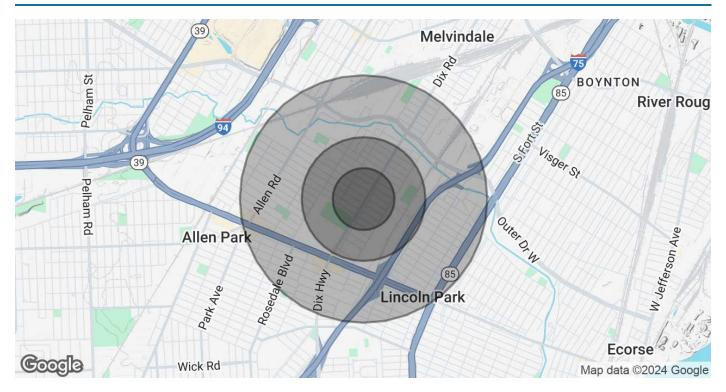


RETAILER MAP: 1414-1418 Dix Highway | Lincoln Park, MI 48146





DEMOGRAPHICS MAP & REPORT: 1414-1418 Dix Highway | Lincoln Park, MI 48146



POPULATION	0.25 MILES	0.5 MILES	1 MILE
Total Population	978	4,435	15,166
Average Age	34.3	35.7	38.5
Average Age (Male)	36.7	39.9	39.0
Average Age (Female)	33.2	34.3	38.3
HOUSEHOLDS & INCOME	0.25 MILES	0.5 MILES	1 MILE
Total Households	386	1,803	6,632
# of Persons per HH	2.5	2.5	2.3
Average HH Income	\$56,115	\$60,686	\$56,890
Average House Value	\$63,803	\$75,302	\$83,300
2020 American Community Survey (ACS)			