

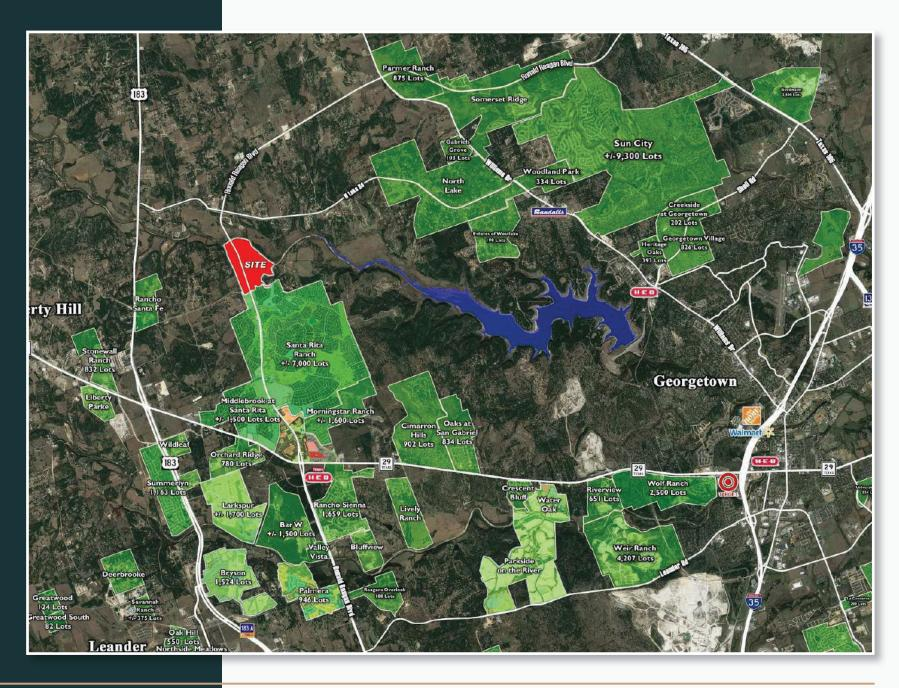
RIO RANCH

3150 CR 258, Liberty Hills, TX



CLICK HERE TO VIEW THE SITE LOCATION







COMMERICAL PROPERTY FOR SALE

Avail this exclusive opportunity to buy on Ronald Reagan Boulevard in Williamson County. Get that piece of land that you have been waiting to build your custom development project on.






6 Commercial

SCENIC LOTS

LOCATION


Situated on a scenic route on Ronald Reagan in the serene settings of Williamson county. Zoned to Liberty Hill ISD 6 Commercial lots are available.





FEATURES HIGHLIGHTS

6 Lots in the exclusive Rio Ranch Subdivision (HOA) with private access to a beautiful River





Panoramic long-range views





Through access to CR 258







Rapidly growing Liberty
Hill area







LOW TAXES



Excellent Commercial Opportunity



High Visibility And Easy Access

40 Minutes from downtown Austin





24 Hour Access




Great visibility and road frontage!



AREA FEATURES

- Situated in the scenic side of Georgetown just past HWY 29 on Ronald Reagan Boulevard
- Liberty Hill ISD
- Great frontage for premium lots
- Easy access to Ronald Reagan Boulevard, Hwy 29, US 183. Just minutes to reach 135
- Close to North (The new upscale shopping complex in Leander) and New upcoming HEB (grocery and more)
- Close to Liberty Hill, Leander and Cedar Park
- Within 25 miles from the new Apple complex.












HIGHLIGHTS OF PROJECTS:

- High visibility and easy access
- Thorough access to CR 258
- Within 1 mile of Austin's #1 Master Planned Community, Santa Rita Ranch
- Within 3 miles of Hwy 183
- Within 4 miles of State Hwy 29
- 24 Hour Access
- 40 minutes from downtown Austin
- San Gabriel River frontage at the famous Liberty Hill Blue Hole
- Incredible views.
- Rapidly growing Liberty Hill area.
- Great location
- Excellent commercial opportunity
- Great visibility and road frontage!
- Multiple entrances onto the property from both Ronald Reagan Blvd and CR258
- Daily Traffic count: 34000+ Vehicles Per Day on State Hwy 29

Utilities

water

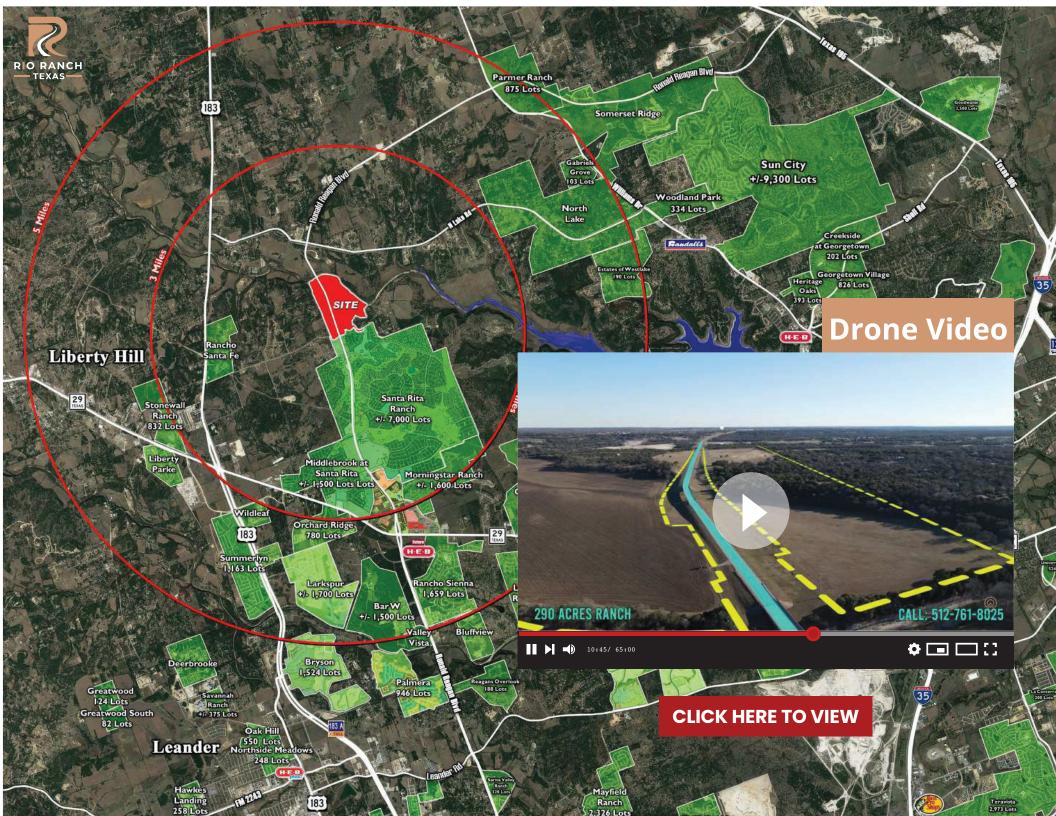




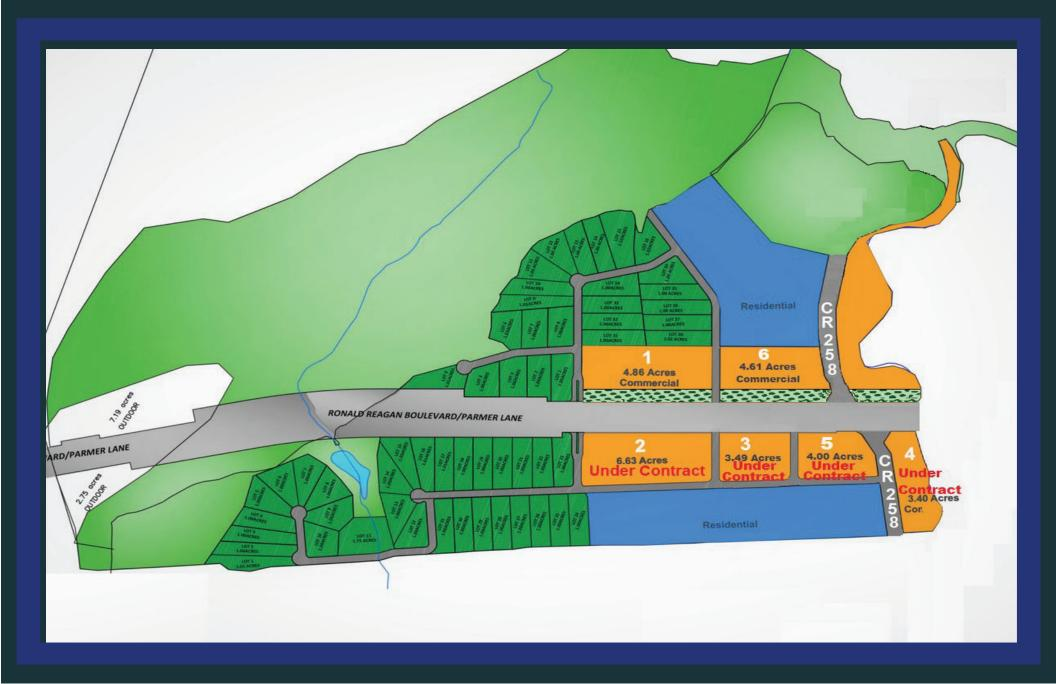














MALLIK GILAKATTULA



