

THE FORMER FRIENDLY HANDS FOOD BANK

50 King Street Torrington, CT 06790



PROPERTY DESCRIPTION

Conveniently located unique property for sale in Torrington, CT, offering versatility and potential. Spanning 3,231 square feet, this well-built building has been home to the local food bank for decades. Originally, it served as the office and warehouse for a local construction company. With the option to reinstall the overhead door, the space could easily return to office or distribution use, or be transformed into a multi-family residence. This property provides exceptional square footage for the price. Conveniently located in Torrington's south end, it's just minutes from the town center and Routes 8 North and South. Explore the possibilities this adaptable space has to offer!

PROPERTY HIGHLIGHTS

- · Maintenance free building
- · office or residential use
- 3,231 square feet
- · easy access to Route 8

OFFERING SUMMARY

Sale Price:			\$324,900
Number of Units:			1
Lot Size:			0.11 Acres
Building Size:			3,231 SF
DEMOGRAPHICS	1 MILE	3 MILES	5 MILES
Total Households	2,583	13,982	18,303
Total Population	5,531	31,563	41,999
Average HH Income	\$79,746	\$91,811	\$103,789




SALE

THE FORMER FRIENDLY HANDS FOOD BANK

50 King Street Torrington, CT 06790





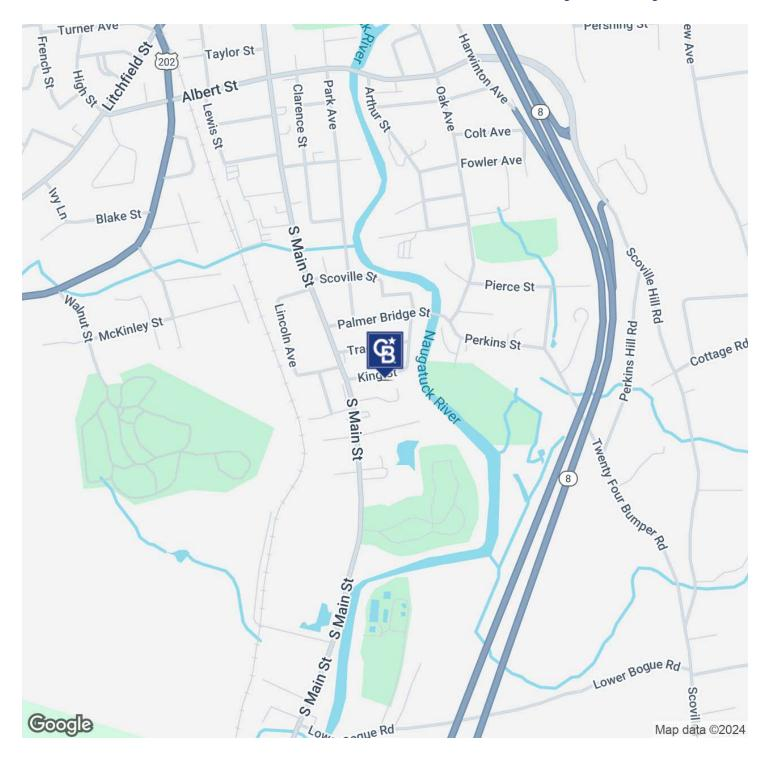




SALE

THE FORMER FRIENDLY HANDS FOOD BANK

50 King Street Torrington, CT 06790

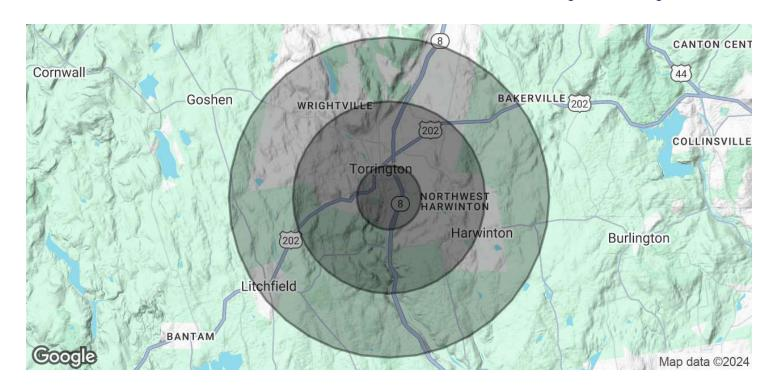






THE FORMER FRIENDLY HANDS FOOD BANK

50 King Street Torrington, CT 06790



POPULATION	1 MILE	3 MILES	5 MILES
Total Population	5,531	31,563	41,999
Average Age	42	44	45
Average Age (Male)	41	42	43
Average Age (Female)	42	45	46
HOUSEHOLDS & INCOME	1 MILE	3 MILES	5 MILES
HOUSEHOLDS & INCOME Total Households	1 MILE 2,583	3 MILES 13,982	5 MILES 18,303
Total Households	2,583	13,982	18,303

Demographics data derived from AlphaMap

