| 1100 SE 17th Dr Gainesville, FL 32641



FOR MORE INFORMATION: Sage Alfonso

Commer



EXECUTIVE SUMMARY

| 1100 SE 17th Dr Gainesville, FL 32641





OFFERING SUMMARY

Lease Rate: \$5500 monthly MG
Available: 6.228 SF

Valiable. 0,220 3

Lot Size: 6.34 Acres

Year Built: 1986

Zoning: PS

PROPERTY OVERVIEW

6,228 SF space with 5 private offices/rooms ranging from 400-500 SF, two restrooms, a private kitchen with a central multipurpose room and reception. Common Areas are available at an hourly rate including a gym and large ball-field for events. Ample parking.

PROPERTY HIGHLIGHTS

- Ball-field (\$100 per hour)
- Gymnasium (\$50 per hour)
- Recent renovations
- · Ample Parking

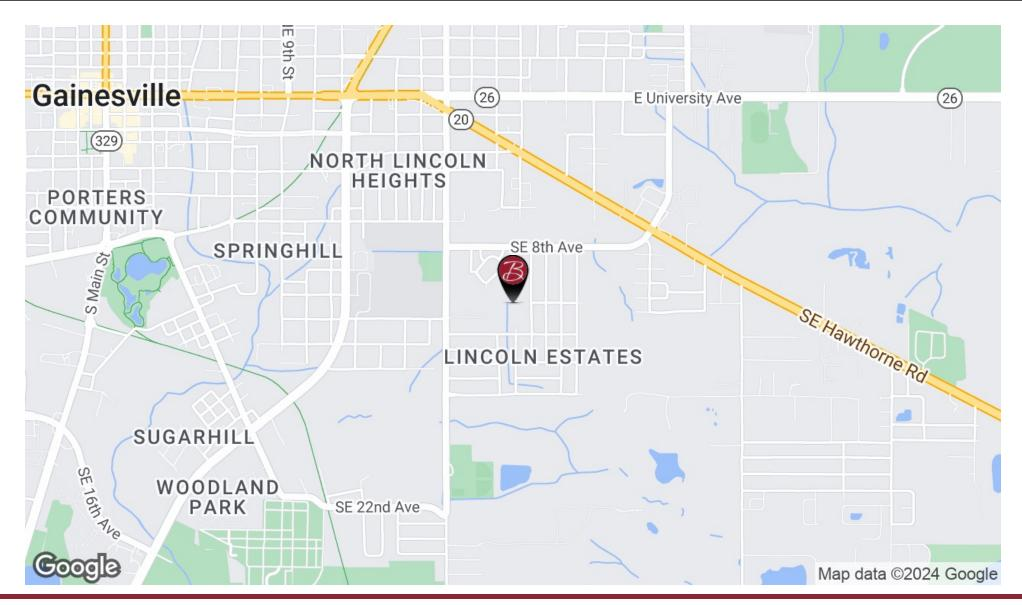
FOR MORE INFORMATION:





LOCATION MAP

1100 SE 17th Dr Gainesville, FL 32641



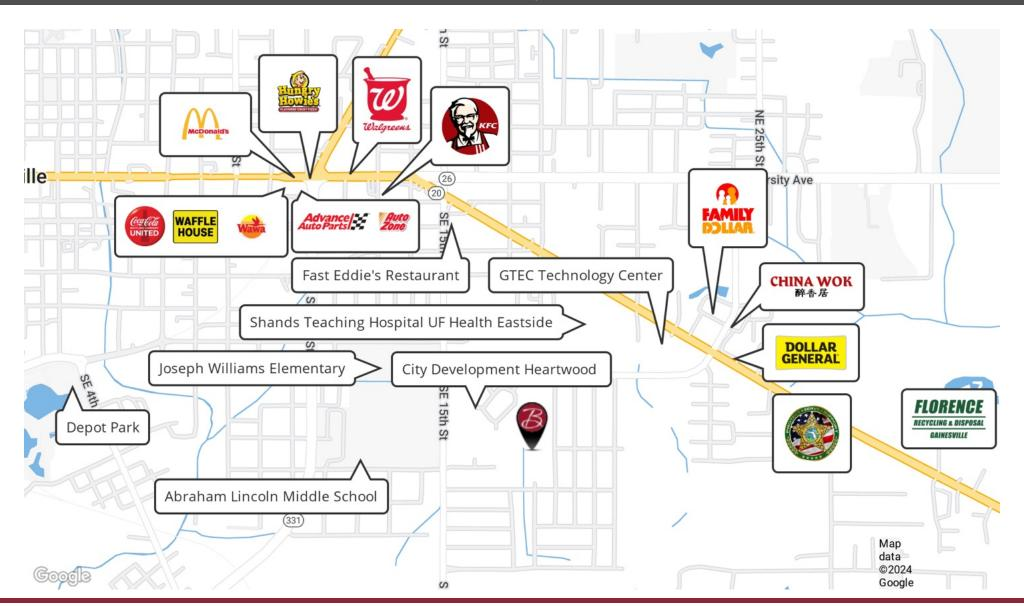
FOR MORE INFORMATION:





RETAILER MAP

1100 SE 17th Dr Gainesville, FL 32641



FOR MORE INFORMATION:







INTERIOR PHOTOS


1100 SE 17th Dr Gainesville, FL 32641














FOR MORE INFORMATION:





AMENITIES

1100 SE 17th Dr Gainesville, FL 32641













FOR MORE INFORMATION:





4		2.	Ob	jectives. The provisions of the MD district are intended to:
2 3 4			a.	Encourage such development to locate in close proximity to the community's major transportation arteries so as to provide maximum accessibility for emergency vehicles and the general public.
5 6			b.	Discourage encroachment by unrelated retail and office activities and other incompatible uses.
7 8			C.	Ensure through development plan review that development is undertaken in a manner compatible with less intense uses of land or buildings in the area.
9	 F.	Pla	nne	d Development (PD). See Article III.
10	G.	Pul	blic S	Services and Operations (PS).
11 12 13 14 15 16 17		1.	ide priv and by act	rpose. The Public Services and Operations (PS) district is established for the purpose of ntifying and providing suitable locations for the necessary public and private utility, publicate partnerships or other legal arrangements where the land title is vested in a government of the use(s) serves a public purpose, and recreation activities that serve and are used directly the public for their own benefit and are necessary to the normal conduct of the community's ivities. This district may be isolated and surrounded by any other zoning district compatible the the intended use of the facility.
18		2.	Ob,	jectives. The provisions of the PS district are intended to:
19 20			a.	Accommodate utilities, recreation and public facilities, at appropriate locations, necessary to serve the public.
21 22			b.	Ensure public awareness of the location of existing or potential utilities, recreation and public facilities.
23 24			c.	Ensure, by requiring development plan review where necessary, that such uses are designed to minimize negative impacts on surrounding properties.
25		3.	Ad	ditional requirements. The following criteria shall apply to all uses within the PS district:
26			a.	Site design.
27 28				 Building scale and massing shall relate to that of adjacent buildings to the extent practical.
29 30				ii. Public developments shall be exemplary in their use of signage and landscaping and in the preservation of existing trees.
31 32 33				iii. Pedestrian areas shall be separated from vehicular areas wherever possible. Traffic circulation should be safe, convenient and designed according to sound engineering practices.
34 35				iv. The design of the site and facilities shall promote energy conservation through proper solar access, shading and other measures, where appropriate.
36 37				v. Appropriate access for emergency vehicles, garbage trucks and other service vehicles shall be provided.
38 39				vi. All site elements shall be designed to protect natural and community resources, such as wildlife habitats, historic structures and ecologically sensitive areas.

b. External compatibility.

- i. Buffering and screening of public service facilities shall be provided commensurate with the facility's degree of impact and incompatibility with surrounding developments.
- ii. Electrical transformers and other utility equipment shall be screened from public view.
- iii. Site illumination and public address systems, particularly for recreation areas, shall be designed so as to create no interference with the privacy of adjoining properties.
- iv. Adverse impacts on adjacent properties, such as noise, smoke, glare and odor, shall be mitigated through site design. Where necessary, building construction methods or mechanical equipment should also be used to mitigate these adverse impacts.
- c. Preliminary development plan in conjunction with rezoning. When a property is rezoned to the PS district, the plan board shall recommend to the City Commission whether a preliminary development plan is required before the property is rezoned or the uses permitted on the property are changed. The City Commission may require such development plan, or those specific items or portions of a preliminary development plan that the City Commission deems necessary, to be included as part of any petition to rezone property to this classification or to change the permitted uses on the property if the newly permitted use has not been previously approved. Should the City Commission deem a preliminary development plan is needed to judge whether the proposed use can be accommodated on the site without detriment to the health, safety and general welfare of surrounding properties, the development plan shall meet the requirements of this chapter.

A preliminary development plan is intended to help further the purpose of this district by providing the plan board and City Commission with additional information on site-specific conditions that will assist the City Plan Board and City Commission in their decision-making process relating to the accommodation of the proposed use(s) at appropriate locations necessary to serve the public; the assurance of public awareness of the proposed location of potential public facilities, utilities and recreation; and the assurance that the conditions placed upon the rezoning are designed to minimize any potential negative impacts on surrounding properties.

Section 30-4.23. Permitted Uses.

The following table contains the list of uses allowed, and specifies whether the uses are allowed by right (P), accessory to a principal use (A), or by special use permit approval (S). Blank cells indicate that the use is not allowed. No variances from the requirements of this section shall be allowed.

Table V - 9: Permitted Uses in Special Districts.

Use	Use Standards	AGR	AF	CON	ED	MD	PS*
Agricultural, forestry and fishing uses		Р	-	-	-	-	-
Airports		-	S	-	-	-	-
Animal specialty services		Р	-	-	-	-	<u>P</u>
Arboreta and botanical or zoological gardens		-	-	Р	-	-	<u>P</u>
Armor systems manufacturing and assembly		-	Р	-	-	-	-

	Use Standards	~		7			
Use	Use	AGR	AF	CON	B	M	PS*
Assisted living facility		-	-	-	-	Р	-
Business services		-	Р	-	-	Р	P
Campgrounds		Р	-	-	-	-	P
Cemeteries		-	-	-	-	-	P
Community residential homes (up to 6 residents)	30-5.6	Р	-	Р	-	-	-
Correctional institutions		-	-	-	-	-	Р
Day care center	30-5.7	-	-	-	-	Р	P
Drive-through facilities	30-5.9	-	Р	-	-	-	-
Emergency shelters		-	-	Р	Р	Р	P
Equipment rental and leasing, heavy		Р	Р	-	-	Р	-
Equipment rental and leasing, light		Р	Р	-	Р	Р	-
Farmers markets		Р	-	-	-	-	P
Food distribution center for the needy	30-5.12	-	-	-	-	Р	P
Food trucks	30-5.35	-	Р	-	Р	Р	A
Fuel dealers		-	Р	-	-	-	-
Funeral service and crematories		S	-	-	-	Р	-
Gasoline/alternative fuel stations	30-5.13	-	Р	-	-	-	Р
Golf courses		Р	Р	-	-	-	Р
Health services		-	Р	-	-	Р	Р
Heliports		-	Р	-	-	S	-
Hospitals		-	-	-	-	Р	-
Hotels and motels		-	Р	-	-	Р	-
Libraries		-	-	-	-	-	P
Light assembly, fabrication and processing		-	Р	-	-	-	-
Medical and dental laboratories		-	Р	-	-	Р	-
Medical marijuana dispensaries		-	-	-	-	Α	-
Membership sports and recreation clubs		Р	Р	-	-	-	Р
Mini-warehouses, self-storage		-	Р	-	-	-	-
Museums and art galleries		-	-	-	Р	-	P
Offices		-	Р	-	-	Р	P
Offices, medical and dental		-	Р	-	-	Р	-
Outdoor storage, principal use	30-5.19	S	S	-	-	-	-
Parking, surface (as a principal use)	30-5.20	-	S	-	-	-	P
Pet services		Р	Р	-	-	-	P
Places of religious assembly	30-5.21	-	Р	-	Р	-	-
Public administration buildings		-	Р	-	Р	-	P
Public maintenance and storage facilities		-	Р	-	-	-	Р
Public parks and recreational facilities		Р	Р	Р	Р	Р	Р
Recreation, indoor		Р	Р	-	Р	-	Р
Recreation, outdoor		-	Р	-	Р	-	P
Recreational vehicle parks and campsites		-	-	-	-	-	P

	Use Standards	AGR	ш	CON		MD	PS*
Use	<u>ي</u> ي 2	Ă	AF	ŏ	ED	Σ	<u>a</u> ,
Rehabilitation centers	30-5.24	-	-	-	-	Р	P
Research, development and testing service		-	Р	-	-	Р	-
Residences for destitute people	30-5.22	-	-	-	-	Р	P
Restaurants		-	Р	-	-	Р	-
Retail nurseries, lawn and garden supply stores		S	Р	-	-	-	-
Retail sales		-	Р	-	-	Α	-
Sale of agricultural products		Α	-	-	-	-	P
Schools, elementary, middle & high (public & private)		-	-	-	Р	-	-
Schools, professional		-	Р	-	Р	-	-
Schools, vocational and trade		-	Р	-	Р	-	-
Shooting ranges, outdoor	30-5.24	S	-	-	-	-	-
Single-family dwellings		Р	-	Р	-	-	-
Skilled nursing facility		-	-	-	-	Р	-
Social service facilities (not elsewhere classified)	30-5.25	-	-	-	-	Р	-
Solar generation station	30-5.27	Р	Р	-	-	-	Р
Stadiums and athletic/sports arenas		-	-	-	Р	-	P
Theaters, drive-in		-	S	-	-	-	-
Truck, train or bus terminal/maintenance facilities		-	Р	-	-	-	P
Utilities		-	-	-	-	-	P
Vehicle repair	30-5.28	-	Р	-	-	-	P
Vehicles sales and rental		-	Р	-	-	-	-
Veterinary services	30-5.29	Р	Р	-	-	-	-
Warehouse/distribution facilities (≤50,000 SF)		-	Р	-	-	-	-
Warehouse/distribution facilities (>50,000 SF)		-	Р	-	-	-	-
Waste management facilities		-	-	-	-	-	S
Water conservation areas, water reservoirs and control structures, drainage wells and water wells.		-	-	Р	-	-	P
Wholesale trade		-	Р	-	-	-	-
Wireless communication facilities	See 30-5.30						

1 **LEGEND**:

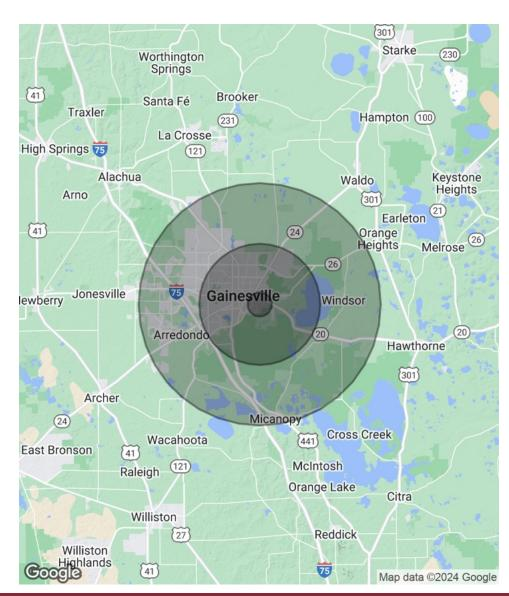
- 2 P = Permitted by right; S = Special Use Permit; A = Accessory; Blank = Use not allowed.
- 3 * = Other uses may be allowed as designated by the ordinance rezoning a property to PS.

DEMOGRAPHICS MAP & REPORT

1100 SE 17th Dr Gainesville, FL 32641

POPULATION	1 MILE	5 MILES	10 MILES
Total Population	3,733	107,667	202,534
Average Age	39.8	30.4	34.1
Average Age (Male)	37.7	30.1	33.0
Average Age (Female)	38.2	31.5	35.2
HOUSEHOLDS & INCOME	1 MILE	5 MILES	10 MILEC
	INTLL	J MILLS	10 MILES
Total Households	1,737	47,478	91,348
Total Households # of Persons per HH		0 11110	10 111122
	1,737	47,478	91,348

^{*} Demographic data derived from 2020 ACS - US Census



FOR MORE INFORMATION:





SAGE ALFONSO

1100 SE 17th Dr Gainesville, FL 32641



SAGE ALFONSO

Commercial Associate

sage@bosshardtrealty.com

Direct: 352.316.8413 | Cell: 352.316.8413

FL #SL3476286

PROFESSIONAL BACKGROUND

Sage has a passion for customer service complemented by an unwavering work ethic that sets him apart. He specializes in adding value to transactions through market analysis, investment analysis, relations with local jurisdictions, and strategic marketing with national reach. Sage is currently the exclusive representation for LINE - X of Gainesville and St. Augustine. He seamlessly adapts to various client requirements, whether in the role of a discrete hospitality broker or providing meticulous tenant or landlord representation. Beyond his professional commitments, Sage remains a genuine Floridian at heart. He enjoys exploring what North Central Florida has to offer. Call or text today to get your share of Sage advice!

MEMBERSHIPS

ICSC CoStar

GACAR- Gainesville Alachua County Association of Realtors

National Association of Realtors (NAR)

Bosshardt Realty Services

5542 NW 43rd Street Gainesville, FL 32653 352.371.6100

FOR MORE INFORMATION:



