
### **Industrial Lot - Zoned M-1**

76 Stone Hill Road, Oswego, IL 60543



#### **Location Description**

Near the NEC of Stone Hill Rd and Templeton Dr. Just Southeast of Downtown Oswego.

#### **Property Highlights**

- · Located in Stonehill Industrial Park
- Improved with water, sewer, and offsite detention
- · Zoning: M-1
- Easy access to Routes 71, 34, 25, 31, 30, 126 and major interstates

### **Offering Summary**

Sale Price:			\$280,000
Lot Size:			1.15 Acres
Demographics	1 Mile	2 Miles	3 Miles
Total Households	2,249	5,943	13,261
Total Population	6,900	18,007	39,579
Average HH Income	\$150,098	\$141,843	\$128,181

#### Daniel T. Dolan

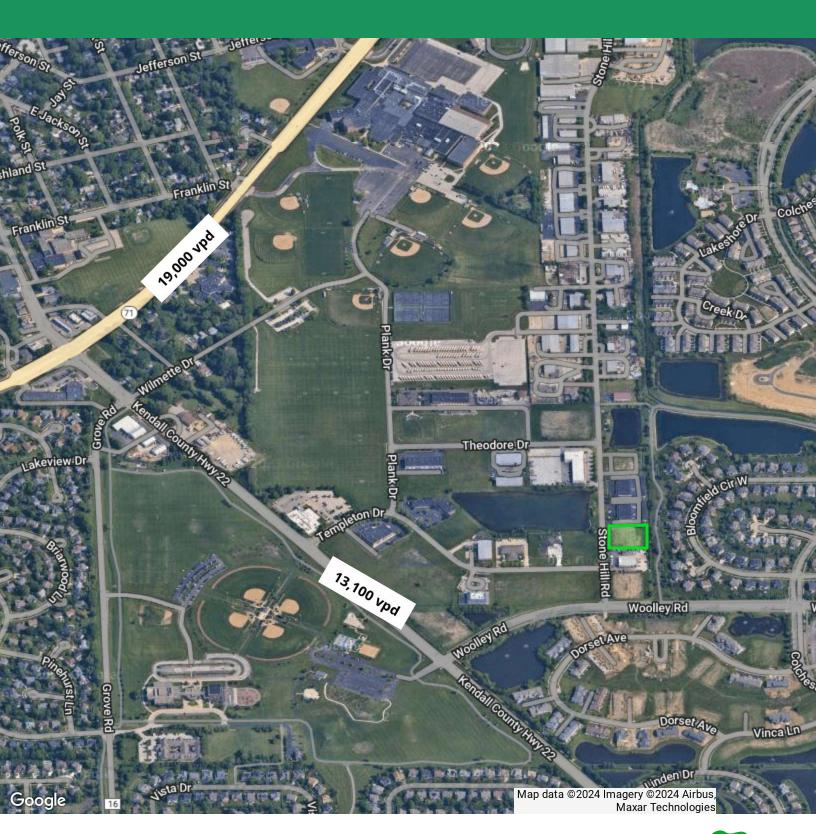
630.774.8523

dtdolan@dolanmurphy.com



# Industrial Lot - Zoned M-1

76 Stone Hill Road, Oswego, IL 60543



#### **Daniel T. Dolan**

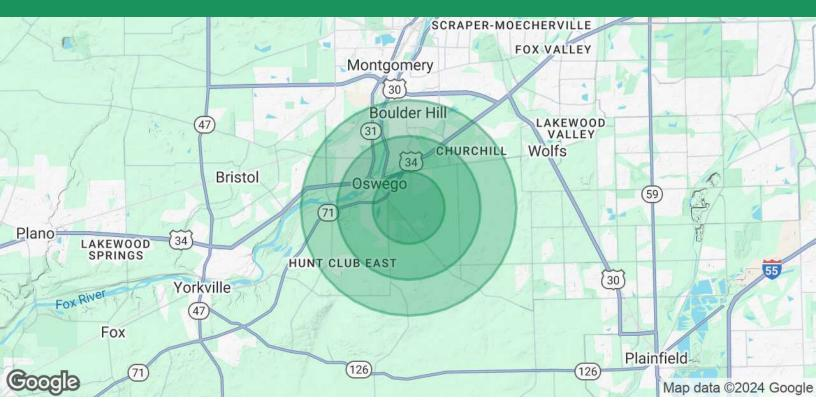
630.774.8523

dtdolan@dolanmurphy.com



## Industrial Lot - Zoned M-1

76 Stone Hill Road, Oswego, IL 60543



1 Mile	2 Miles	3 Miles
6,900	18,007	39,579
38	39	38
36	37	36
39	40	39
1 Mile	2 Miles	3 Miles
2,249	5,943	13,261
3.1	3	3
\$150,098	\$141,843	\$128,181
\$421,709	\$391,684	\$355,189
	6,900 38 36 39  1 Mile 2,249 3.1 \$150,098	6,900 18,007  38 39  36 37  39 40  1 Mile 2 Miles  2,249 5,943  3.1 3  \$150,098 \$141,843

Demographics data derived from AlphaMap

Daniel T. Dolan

630.774.8523

dtdolan@dolanmurphy.com

