FOR LEASE | OFFICE SPACE



7 WEBHANNET PLACE KENNEBUNK, ME 04043

PROPERTY HIGHLIGHTS

- Professional office suites available
- Ideal, high traffic Route One location steps from downtown Kennebunk
- Ample on-site parking
- Other tenants include: State Farm Insurance, Cottage Advisors and Starboard Dental.
- Lease Rate: \$15.00/SF NNN

 BOULOS

 COMMERCIAL REAL ESTATE

Vebhannet Place




PROPERTY DETAILS Suites 2 & 3

OWNER	Joy Real Estate of Scarborough
BUILDING SIZE	4,380± SF
AVAILABLE SPACE	Suite 2: 1,602± SF Suite 3: 950± SF
ASSESSOR'S REF	Map 059, Block 033, Lot 05 Map 059, Block 033, Lot 06
BOOK/PAGE	13801/204
NO. OF STORIES	Two (2)
YEAR BUILT	1987
LOT SIZE	1.62± AC
ZONING	MRCU - York St. Mixed Res. & Comm. Use
INTERIOR	Suite 2: Waiting room, four (4) dental stations, private offices and storage rooms Suite 3: One (1) private office, bathroom and kitchenette
UTILITIES	Municipal water and sewer
PARKING	Ample, on-site in common.
DATE AVAILABLE	Immediately
LEASE RATE	\$15.00/SF NNN
EST. NNN EXPENSES	\$4.81/SF (includes taxes)



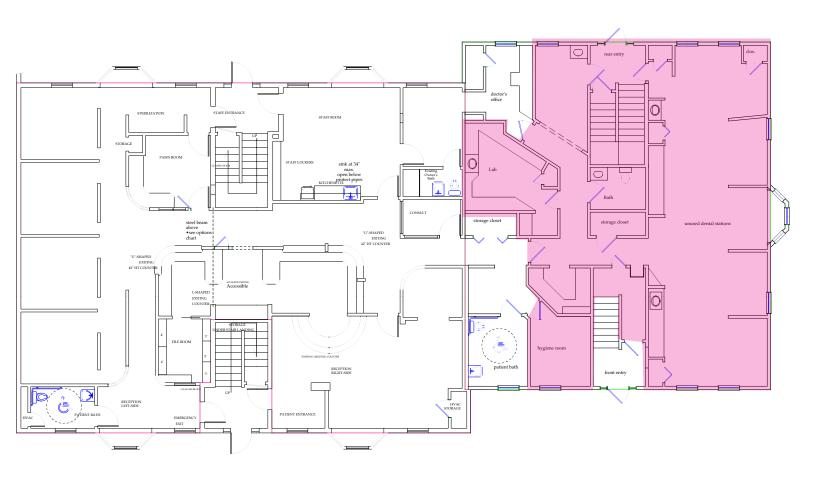






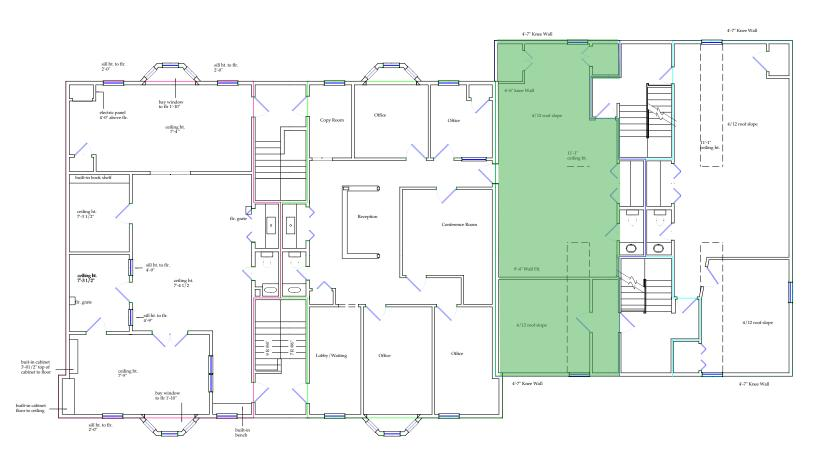


PLANS Suite 2, Floor One 1,602± SF





PLANS Suite 3, Floor Two 950± SF









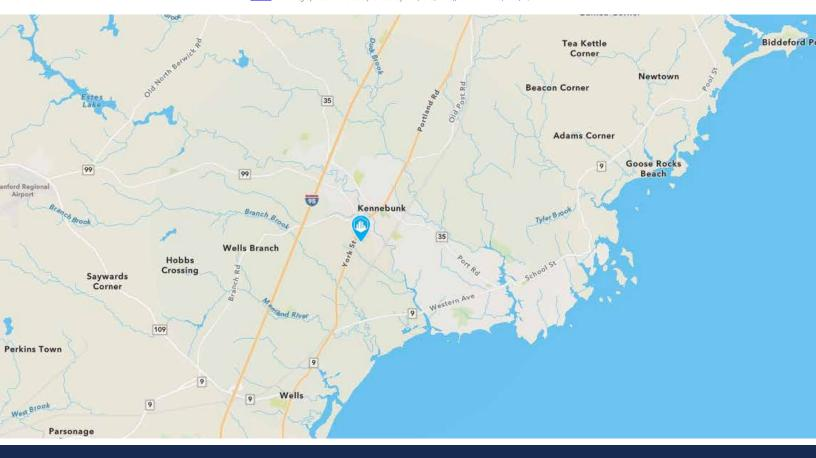




DEMOGRAPHICS 5 Mile Radius

KEY FACTS			EDUCATION			
19,363 Population 2.2 Average Household Size		53.1 Median Age 583,470 Median Household Income	2.3% No High School Diploma	22.0% High School Graduate	27.2% Some Colleg Associate's Dec	e/
BUSINESS			EMPLOYMENT			
1,150		11,416	소 호 호 White Collar 한 현 Blue Collar		69.5% 17.9% 12.6%	3.3% Unemployment Rate
Total Businesses Total Employees		Services 2023 Households by income (Esri) The largest group: \$100,000 - \$149,999 (20.4%) The smallet group: \$25,000 - \$34,999 (4.2%)				
			Indicator ▲ <pre></pre>	Valu 7.1 4.7 4.2 11. 16.	ue Diff % -0.6% % -0.7% % -1.4% 0% -0.1% 5% -1.3%	
\$83,470	\$53,590	\$294,192	\$100,000 - \$149,9 \$150,000 - \$199,9	99 8.4	% -1.2%	
Median Household Income	Per Capita Income	Median Net Worth	\$200,000+ 11.9% +4.2% Bars show deviation from York County			

purce: This infographic contains data provided by Esri (2023, 2028). Esri-Data Axle (2023). © 2024 Esri





• ONE PORTLAND SQUARE, SUITE 400, PORTLAND, ME 04101

207.772.1333

WWW.BOULOS.COM