


24680 BROOKTRAILS DRIVE, WILLITS, CA 95490

101 N STATE STREET, | UKIAH, CA 95482 | WCOMMERCIALRE.COM




FOR MORE INFORMATION:

**TODD SCHAPMIRE** 

### 24680 BROOKTRAILS DRIVE, WILLITS, CA 95490

### **EXECUTIVE SUMMARY**



#### **OFFERING SUMMARY**

Sale Price:	\$98,000
Lot Size:	4.08 Acres
Zoning:	Cl
APN:	099-180-05

#### **PROPERTY OVERVIEW**


4.08 acres conveniently located near the golf course, Fire Department and Brooktrails Lodge. Numerous possibilities and a fantastic location for a business, home, or agriculture. Utilities are available at the street with hookups through Brooktrails Township. Don't miss out on this prime location!



TODD SCHAPMIRE

24680 BROOKTRAILS DRIVE, WILLITS, CA 95490

AERIAL MAP





TODD SCHAPMIRE

### 24680 BROOKTRAILS DRIVE, WILLITS, CA 95490

LOCATION MAP

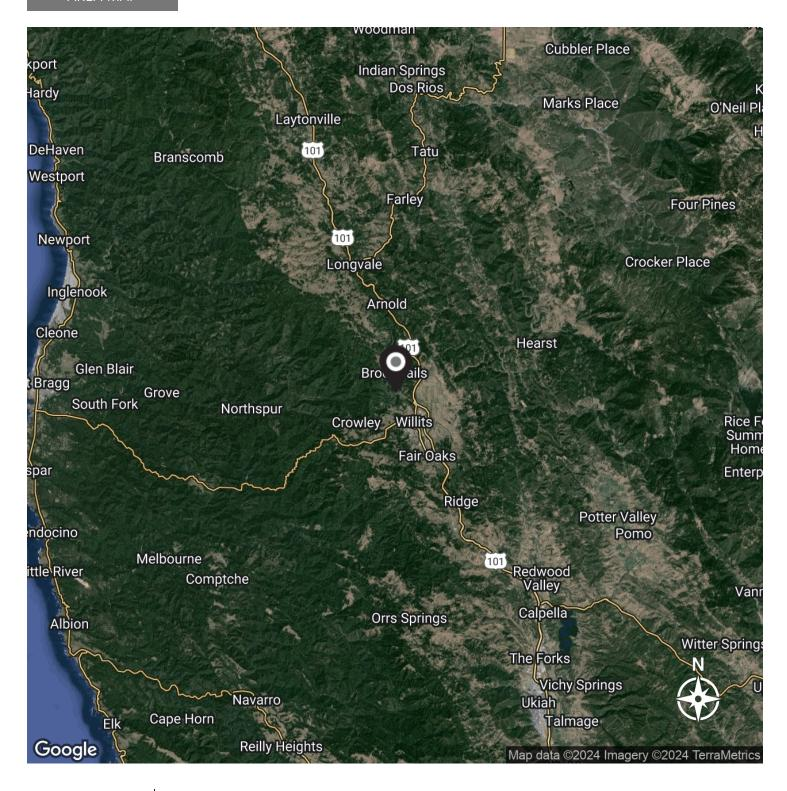




**TODD SCHAPMIRE** 

### 24680 BROOKTRAILS DRIVE, WILLITS, CA 95490

AREA MAP





**TODD SCHAPMIRE** 

### 24680 BROOKTRAILS DRIVE, WILLITS, CA 95490

### PHOTOS









**TODD SCHAPMIRE** 

## 24680 BROOKTRAILS DRIVE, WILLITS, CA 95490

### PHOTOS





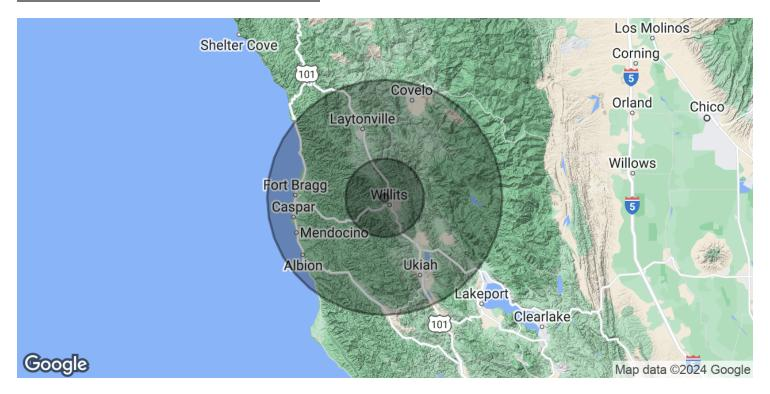




**TODD SCHAPMIRE** 

### 24680 BROOKTRAILS DRIVE, WILLITS, CA 95490

#### **DEMOGRAPHICS MAP & REPORT**



POPULATION	1 MILE	10 MILES	30 MILES
Total Population	74	7,678	90,596
Average age	47.5	46.1	41.1
Average age (Male)	46.1	44.5	39.9
Average age (Female)	49.4	48.0	42.5

HOUSEHOLDS & INCOME	1 MILE	10 MILES	30 MILES
Total households	31	3,160	35,077
# of persons per HH	2.4	2.4	2.6
Average HH income	\$57,262	\$57,598	\$57,742
Average house value	\$409,894	\$411,453	\$475,307

<sup>\*</sup> Demographic data derived from 2020 ACS - US Census



**TODD SCHAPMIRE**