

r 13500 ¬ M⊆CRACKEN L— RD — I-480 VISIBLE LAND SITE COMMERCIAL / INDUSTRIAL GARFIELD HEIGHTS, OH 44125 +/- 4.27 AC





SITE SIZE

+/- 4.27 Acres



ZONING

U-11B Industrial Zoning

- + Elderly Care
 - + Office
- + Industrial



SITE LOCATION

Includes I-480 visibility
with high traffic counts as
well as close proximity to
the Broadway exit ramp
and I-480 interchange.
Within 0.5 miles of
Cleveland Clinic Marymount
Hospital



FRONTAGE

~451 Feet on McCracken ~431 Feet on I-480



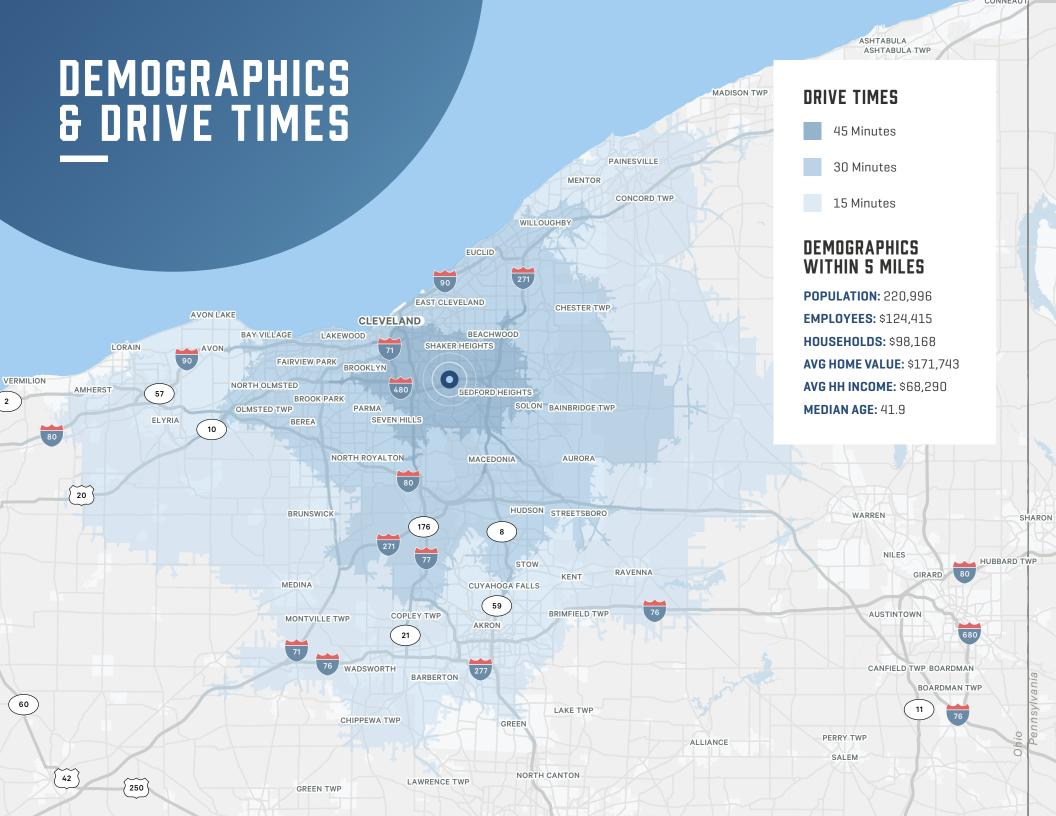
PARCELS

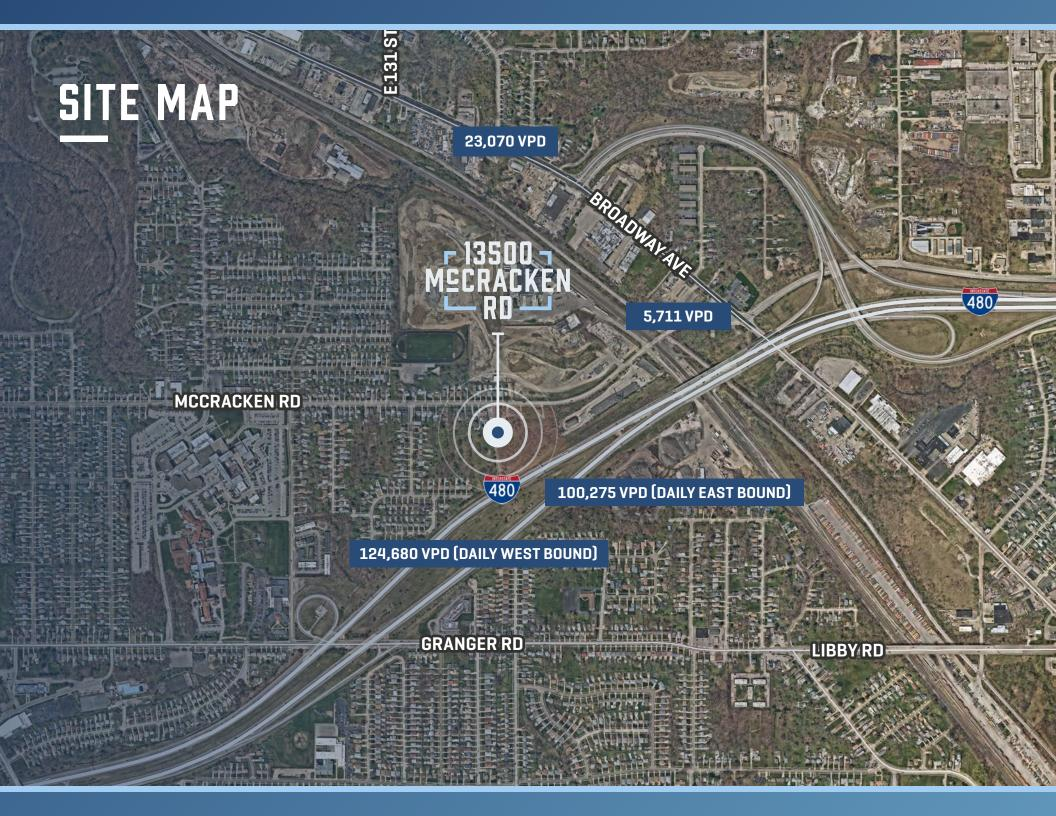
545-11-033 545-11-034 545-11-035 545-11-036 545-11-037 545-11-042 545-11-044 545-11-045 545-11-046

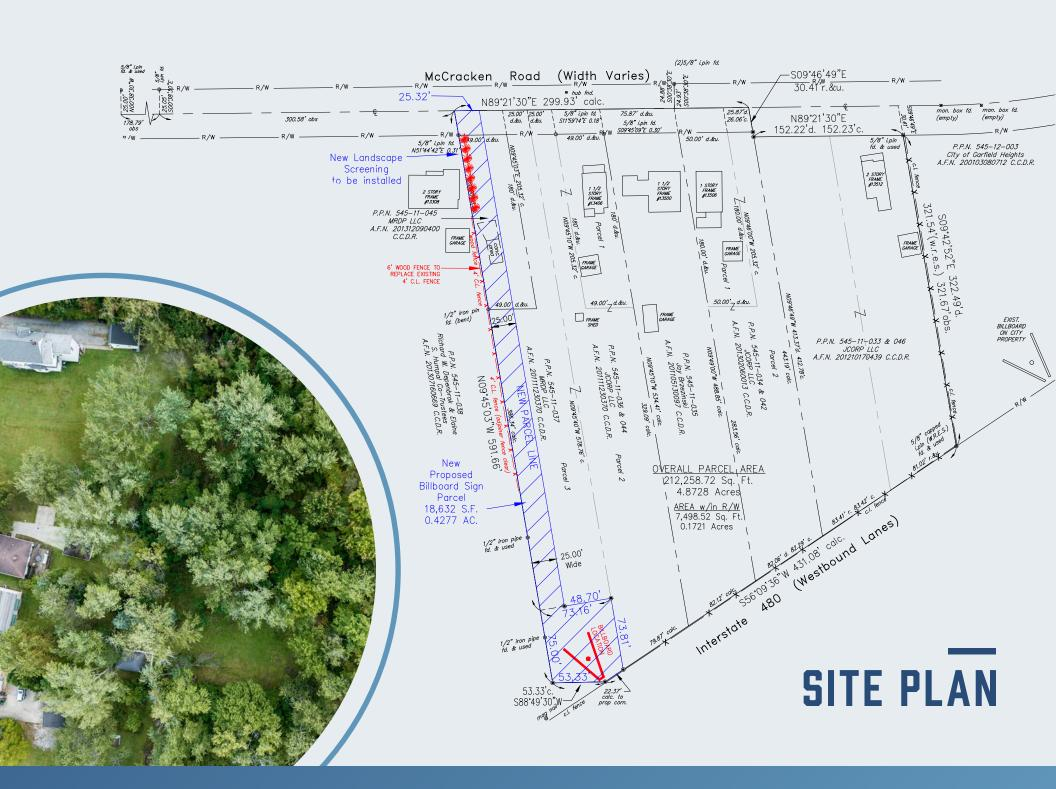
+ Priced to Sell at \$725,000

PROPERTY DETAILS

Conditions to Sale: Sold subject to include right of way easement from existing Billboard Parcel of 4.277 acre (not included in sale)







T 13500 T MCCRACKEN L- RD --

GEORGE STEVENS

Senior Vice President +1 216 363 6438 george.stevens@cbre.com



©2023 CBRE, Inc. All rights reserved. This information has been obtained from sources believed reliable, but has not been verified for accuracy or completeness. You should conduct a careful, independent investigation of the property and verify all information. Any reliance on this information is solely at your own risk. CBRE and the CBRE logo are service marks of CBRE, Inc. All other marks displayed on this document are the property of their respective owners, and the use of such logos does not imply any affiliation with or endorsement of CBRE. Photos herein are the property of their respective owners. Use of these images without the express written consent of the owner is prohibited. PMStudio October2022

