

## Land for sale

4300 Oakwood Road Oakwood, GA 30566



## Oakwood Commercial Land

## **Offering Summary**

Lot Size:	10.84 Acres
Price / Acre:	Contact Broker


- Located near heavily traveled Highway 53, which offers restaurants, retail and offices
- Adjacent to Oakwood Elementary School
- Less than 2 miles to I-985, 0.6 miles to University of North Georgia (Gainesville Campus), 8.5 miles to Northeast Georgia Medical Center and 60 miles to Hartsfield-Jackson Atlanta International Airport
- Adjoining 2.5 Acres Also Available
- Water and Electricity on site. Sewer is +/- 100ft from the property line.

## Get more information

Frank N. Simpson, CCIM SIOR Principal, Managing Director D 770 532 9911 C 770 654 2300

frank.simpson@avisonyoung.com







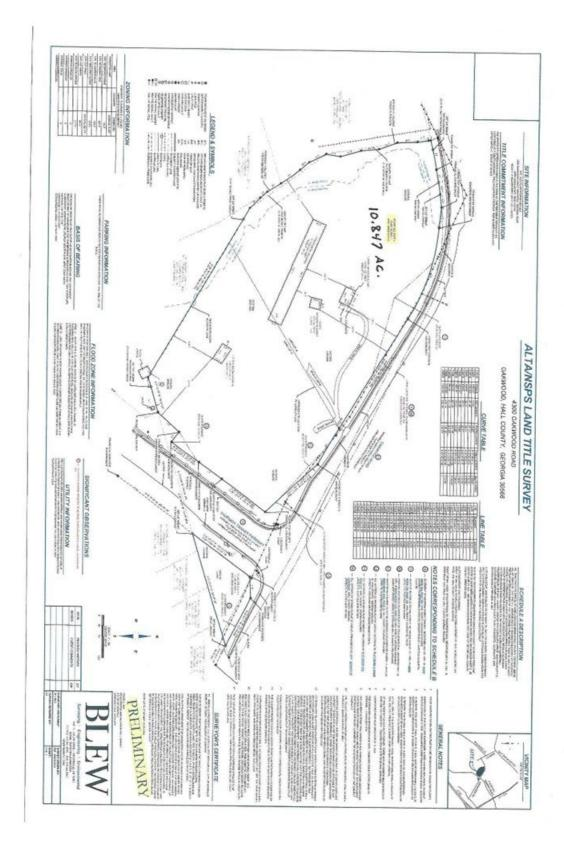
Frank N. Simpson, CCIM SIOR
Principal, Managing Director
D 770 532 9911
frank.simpson@avisonyoung.com





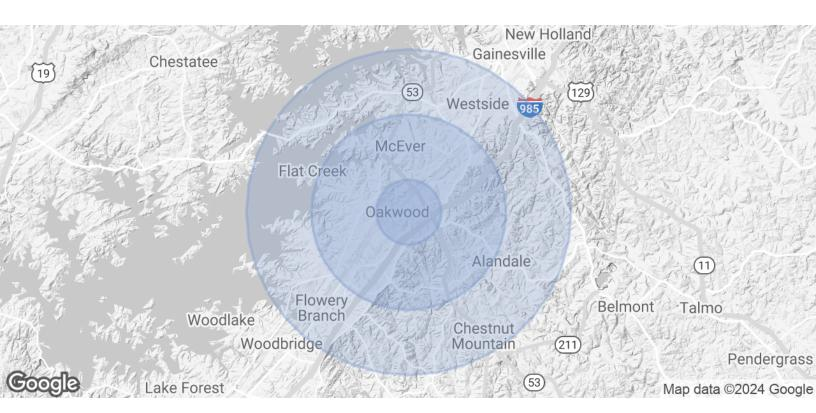
Frank N. Simpson, CCIM SIOR Principal, Managing Director D 770 532 9911

frank.simpson@avisonyoung.com





Frank N. Simpson, CCIM SIOR Principal, Managing Director D 770 532 9911

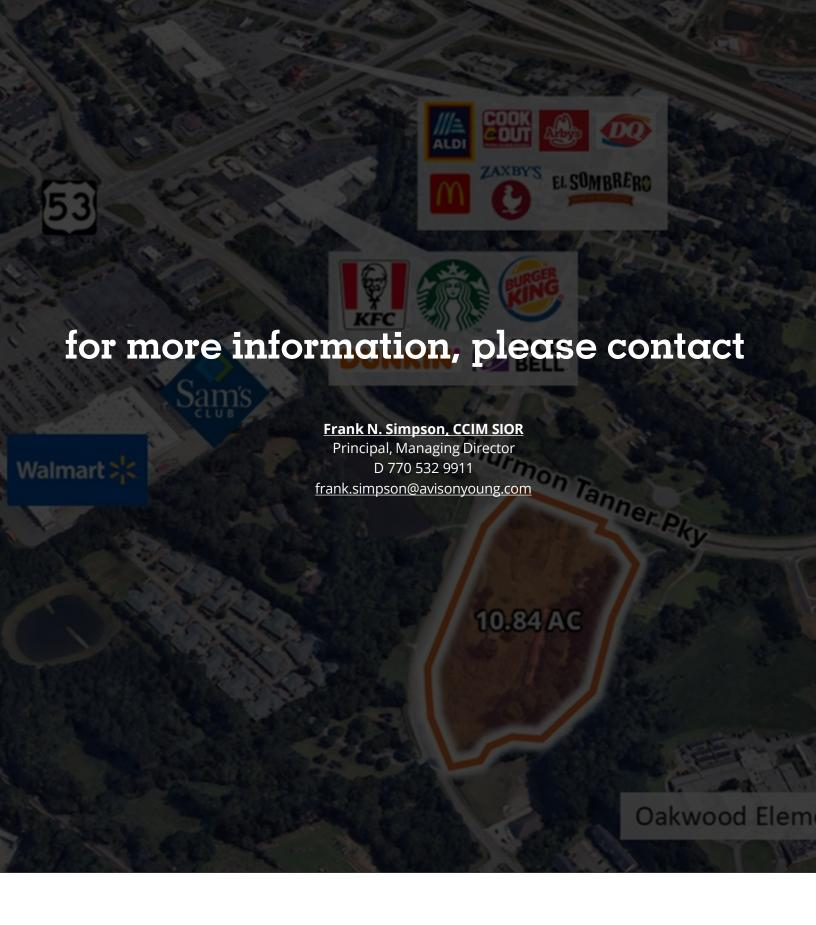


Population	1 Mile	3 Miles	5 Miles
Total Population	2,965	25,726	68,467
Average Age	31.9	34.1	34.5
Average Age (Male)	30.8	32.3	33.1
Average Age (Female)	32.6	38.0	36.9
Households & Income	1 Mile	3 Miles	5 Miles
Total Households	1,048	8,850	23,654
# of Persons per HH	2.8	2.9	2.9
Average HH Income	\$57,518	\$76,589	\$74,397
Average House Value	\$182,614	\$207,071	\$211,732

<sup>\*</sup> Demographic data derived from 2020 ACS - US Census



Frank N. Simpson, CCIM SIOR
Principal, Managing Director
D 770 532 9911
frank simpson@avisonyoung.co



Avison Young - Gainesville | 425 Spring Street SE, Suite 200 | Gainesville, GA 30501

© 2024. Avison Young - Gainesville. Information contained herein was obtained from sources deemed reliable and, while thought to be correct, have not been verified. Avison Young - Gainesville does not guarantee the accuracy or completeness of the information presented, nor assumes any responsibility or liability for any errors or omissions therein.