

LOCATION MAP SCALE: 1'' = 250'

PLAN NOTES

MBC PROPERTIES, LP 950 EAST MAIN STREET SCHUYLKILL HAVEN, PA 17972 UPI No.: 68-30-0022.004-

BEING A PORTION OF PROPERTY CONVEYED TO MILLER BROTHERS CONTRACTING. A GENERAL

ALSO BEING LOT 3 AS SHOWN ON THE SUBDIVISION PLAN DATED MARCH 13, 2013 TITLED "MILLER BROTHERS CONTRACTING, SHARP MOUNTAIN PLAZA, LOT 2B SUBDIVISION" AND APPROVED BY THE POTTSVILLE PLANNING COMMISSION ON APRIL 2, 2013 AND THE POTTSVILLE CITY COUNCIL ON MAY 13, 2013 AND RECORDED IN THE SCHUYLKILL COUNTY RECORDER OF DEED OFFICE IN

ZONING INFORMATION (C-2 COMMUNITY COMMERCIAL)

ITEM	LOT 3	
MINIMUM LOT SIZE	REQUIRED	PROPOSED
AREA	NONE	2.267 AC.
WIDTH	NONE	370.00 FT.
DEPTH	NONE	254.26 FT.
MINIMUM YARDS		
FRONT	20 FT.	28.3 FT.
REAR	20 FT.	127.2 FT.
EACH SIDE YARD	15 FT.	18.8 FT.
MAXIMUM BUILDING HEIGHT		
NUMBER OF STORIES	3	1
HEIGHT	45 FT	<45 FT
MAXIMUM BUILDING COVERAGE	70%	10.6%

4. LAND USE

5. INTENT OF PLAN CONSTRUCT COMMERCIAL/OFFICE BUILDINGS, PARKING AND UTILITES.

TRACT ACREAGE

2.267 AC.

NEW CONNECTION TO PUBLIC WATER SUPPLY BY SCHUYLKILL COUNTY MUNICIPAL.

NEW CONNECTION TO PUBLIC SEWER PROVIDED BY GREATER POTTSVILLE AREA SEWER AUTHORITY. A PRIVATE SEWAGE GRINDER PUMP STATION WILL BE INSTALLED.

ELEVATIONS AND CONTOURS SHOWN ARE BASED ON GREATER POTTSVILLE SEWER AUTHORITY DATUM. BENCHMARK - TOP OF SEWER MANHOLE AT THE INTERSECTION OF WEST MARKET STREET AND S.R. 904, RIM EL. 677.00

10. PARKING REQUIREMENTS

I SPACE PER 300 SF REQUIRED - 10,500/300 = 35 SPACES PROVIDED = 45 SPACES

A FIRE HYDRANT EXISTS ON SITE AS SHOWN HEREON.

NO WETLANDS EXIST ON THE PROPERTY.

THE AREA IS LOCATED WITHIN ZONE C, AREAS DETERMINED TO BE OUTSIDE THE 500 YEAR FLOOD AS SHOWN ON THE FEMA FLOOD INSURANCE RATE MAPS FOR THE CITY OF POTTSVILLE, PA, COMMUNITY No. 420785B, PANEL H&I-0I, DATED JULY 5, 1977.

14. SURVEY INFORMATION

SURVEY INFORMATION SHOWN IN ACCORDANCE WITH A SUBDIVISION PLAN, PREPARED BY WJP ENGINEERS, TITLED "MILLER BROTHERS CONTRACTING, SHARP MOUNTAIN PLAZA, LOT 2B SUBDIVISION", DATED MARCH 13TH, 2013, RECORDED IN THE SCHUYLKILL COUNTY RECORDER OF DEEDS OFFICE, MAP BOOK 58, PAGE 315.

NPDES PERMIT # PAG02-0054-04-005 RR EXISTS AS DATED APRIL 25TH, 2014 AND EXPIRING ON

APRIL 24TH, 2019.

16. EASEMENTS

THE FOLLOWING EXISTING EASEMENTS ARE SHOWN ON THIS PLAN:

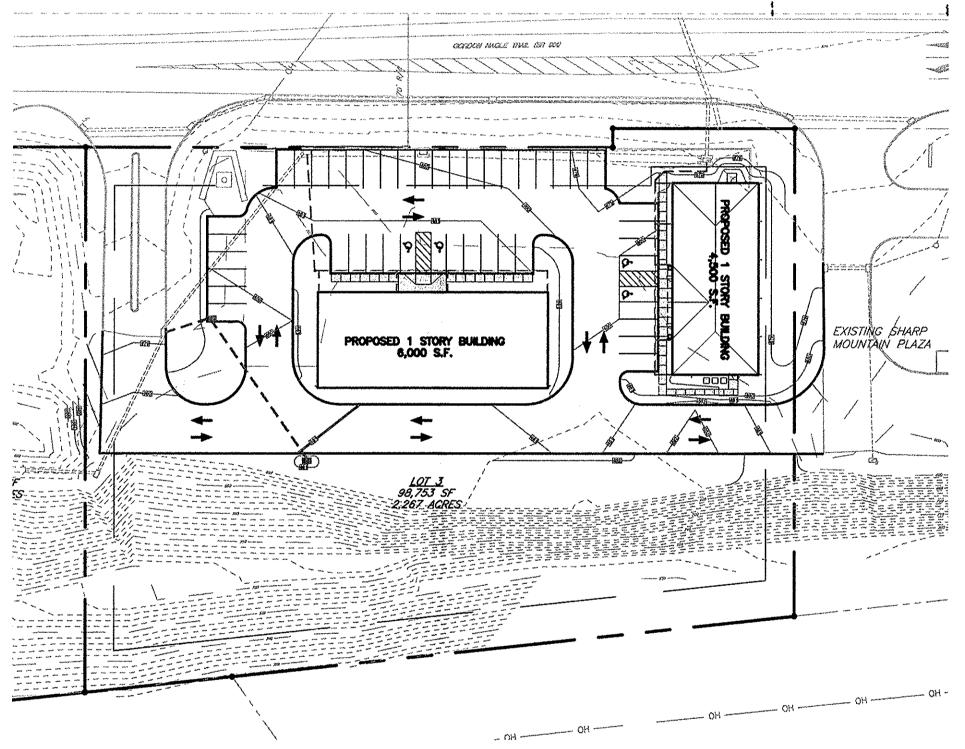
EXISTING CROSS ACCESS EASEMENT FOR LOT No. 4, RECORDED IN R.B. 2472, PG. 2355

 EXISTING CROSS EASEMENT AGREEMENT/ACCESS EASEMENT, RECORDED IN R.B. 2087, PG. 636, M.B. 48, PG. 16

PRELIMINARY/FINAL LAND DEVELOPMENT PLAN

SHARP MOUNTAIN PLAZA LOT 3

GORDON NAGLE TRAIL CITY OF POTTSVILLE, SCHUYLKILL COUNTY, PA



* T-I

* EX-I

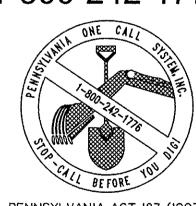
* SP-I

TITLE PAGE

SITE PLAN

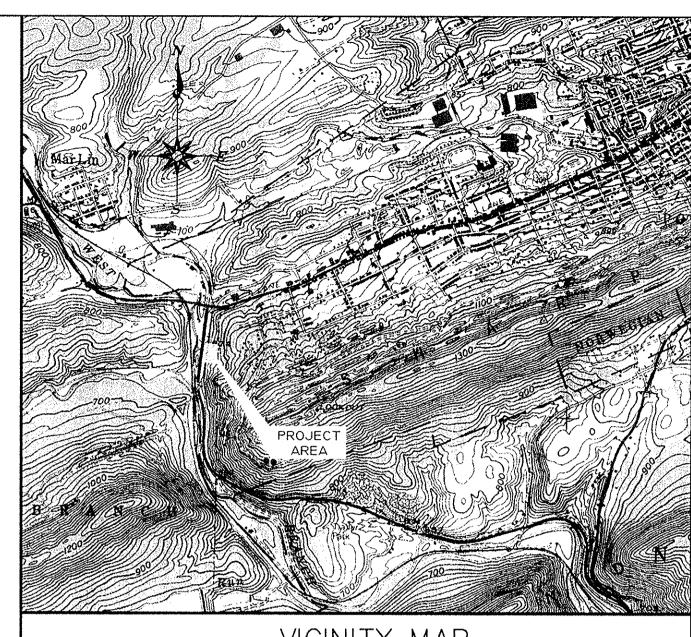
EXISTING CONDITIONS

STOP-CALL BEFORE YOU DIG! Pennsylvania One Call System, Inc 1-800-242-1771




PENNSYLVANIA ACT 187 (1997) REQUIRES NOTIFICATION OF EXCAVATORS, DESIGNERS, OR ANY PERSON PREPARING TO DISTURB THE EARTH'S SURFACE ANYWHERE IN THE COMMONWEALTH.

2011221283




CERTIFICATE OF OWNERSHIP, ACKNOWLEDGEMENT OF PLAN COMMONWEALTH OF PENNSYLVANIA




CERTIFICATE OF PLANNING COMMISSION APPROVAL

COUNTY OF SCHUYLKILL

AT A MEETING HELD ON JULY 14 , 20 14, THE PLANNING COMMISSION OF THE CITY OF POTTSVILLE APPROVED THE LAND DEVELOPMENT PLAN AS SHOWN HEREON



CERTIFICATE OF MUNICIPAL APPROVAL AT A MEETING HELD ON UNITY 14 , 2014, THE CITY COUNCIL OF THE CITY OF POTTSVILLE APPROVED THE LAND DEVELOPMENT PLAN AS SHOWN HEREON.



CERTIFICATE OF ACCURACY

HEREBY CERTIFY THAT THE PLAN SHOWN AND DESCRIBED HEREON, AS WELL AS ALL DRAWINGS BEARING MY SEAL, ARE TRUE AND CORRECT TO THE ACCURACY REQUIRED BY THE COMMISSION AND WAS PREPARED BY ME OR UNDER MY DIRECTION AND FOR WHICH I ACCEPT FULL

EDWARD E. DAVIS (P.E. #39521-R) 7/9/2014 DATE

PLAN SET INDEX WAIVERS REQUESTED COUNTY PLANNING COMMISSION THE FOLLOWING WAIVERS HAVE BEEN REQUESTED AS PART OF

THIS PLAN BY THE CITY OF POTTSVILLE BOARD OF SUPERVISORS

CONSTRUCTION DETAILS PLAN CONSTRUCTION DETAILS PLAN (*) DENOTES PLANS TO BE RECORDED

UPI No. 68-30-0022.001

REVIEWED SCHUYLKILL COUNTY PLANNING COMMISSION This review does not include an in depth examination of the plan relative to subdivision or land development design standards or other ordinance requirements of the municipality or a judgment as to the merit or adequacy of the development layout since these items

201400008790 Filed for Record in SCHUYLKILL COUNTY, PA MARCIE SCHULTZ, RECORDER OF DEEDS 07-22-2014 At 11:48 am. MAP OR SUBD 87.00 201400008790

RECORDED OF DEEDS

MBC PROP / SHARP MTN PLAZA LOTS CITY OF POTTSVILLE MAP BK 58 PG 451 PRE-FINAL

TITLE TITLE PAGE

SHEET No.:

AS NOTED

CHECKED BY:

MANAGER Bros Decklingingerings Projects MSC Sharp Mountains Drawings (CADA14-044 LD Flanding 7/9/2014 4/457 PM, DWG To PDF acid

• EXISTING BILLBOARD EASEMENT, RECORDED IN R.B. 2472, PG. 2343 OF THIS DOCUMENT SCHUYLKILL COUNTY ASSESSMENT BUREAU

CERTIFICATION OF PARCEL NUMBERS ONLY DOES NOT CERTIFY CONTENTS

nereov CERTIFY

that this document is

recorded in the office

Deeds in and for the County of Schuylkill

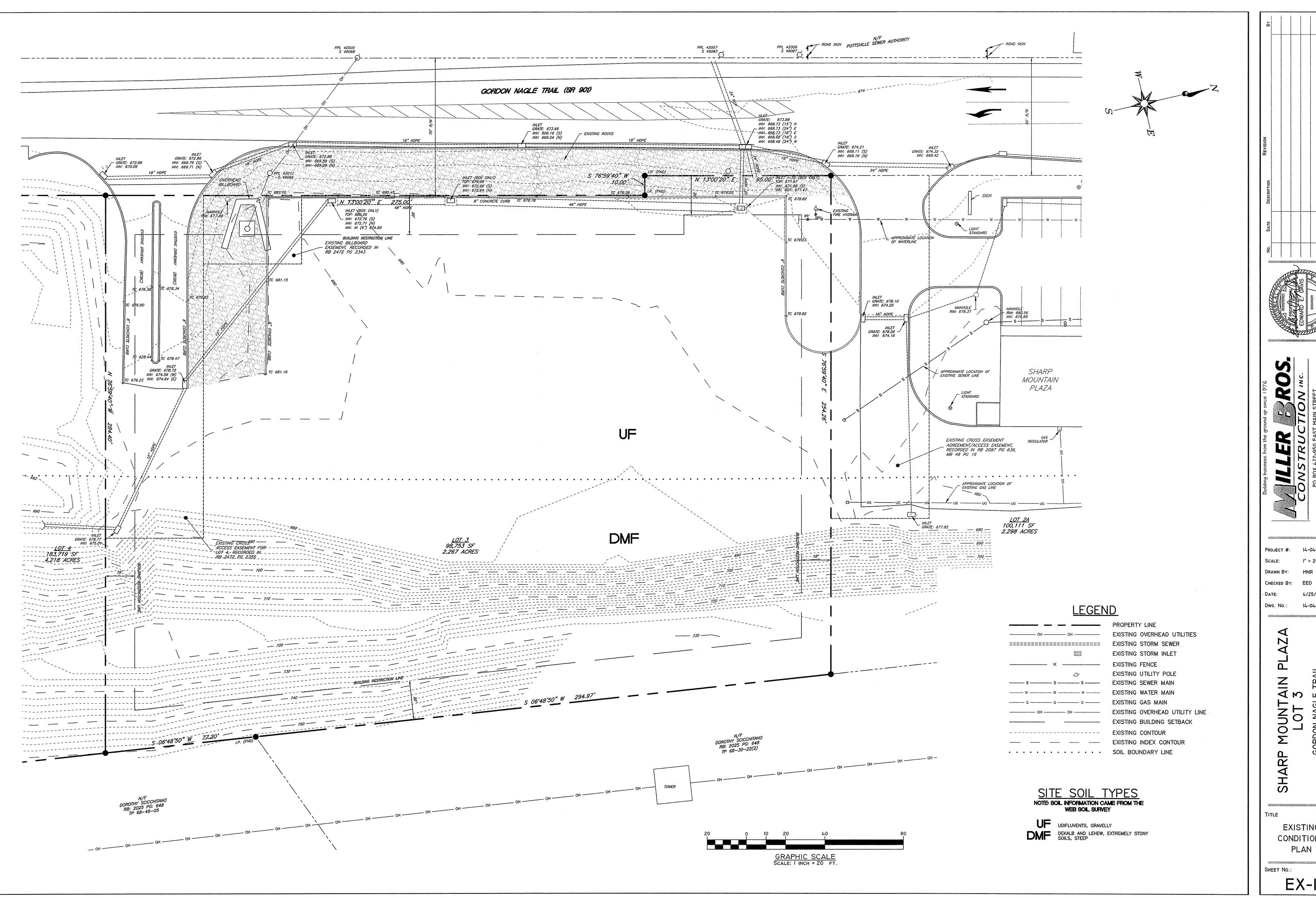
and Commonwealth of


A. Matthew Dudisn

of the Recorder of

APPROVAL DATE

are covered in the municipal level review.



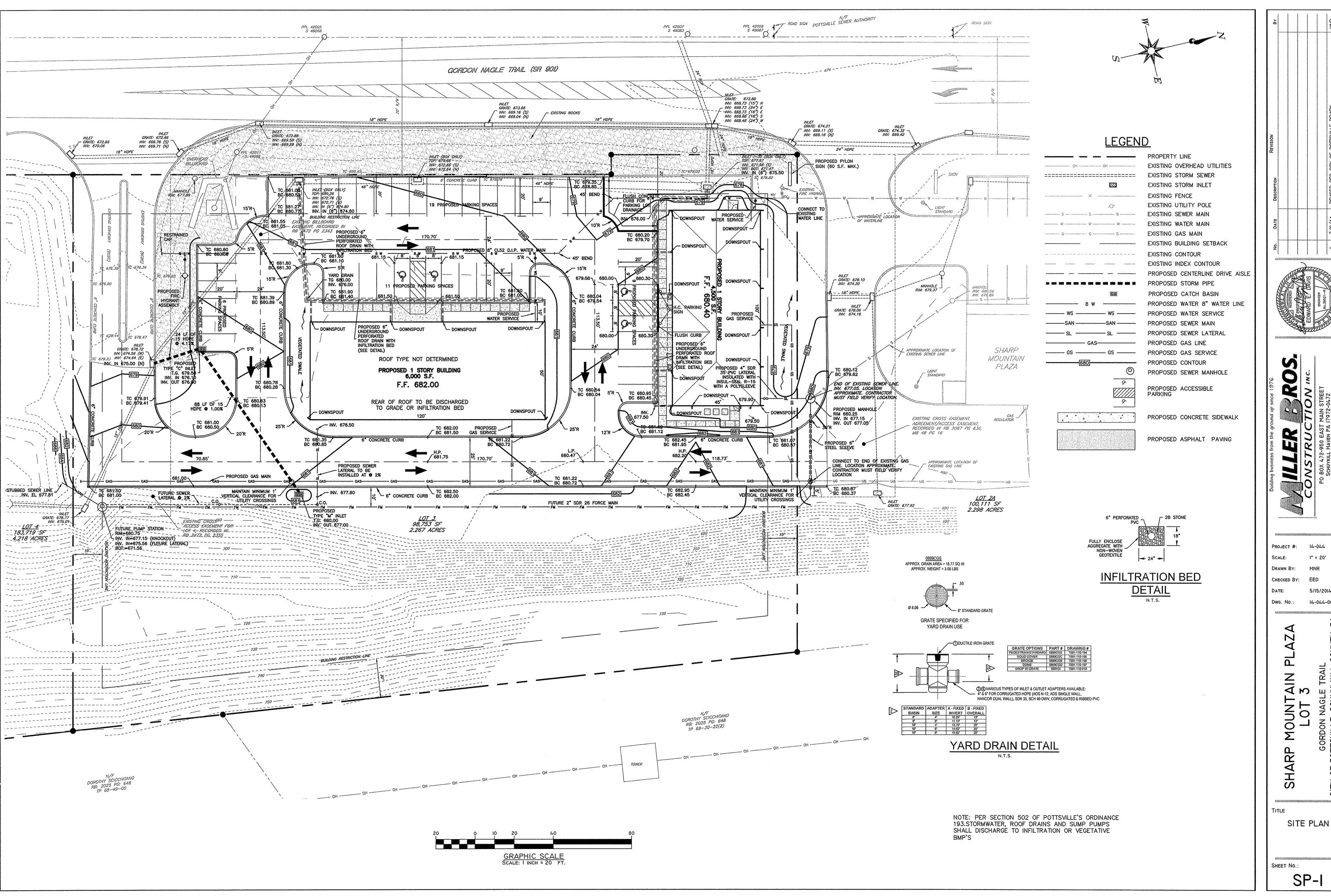


PROJECT #: 14-044 4/25/2014

14-044-002

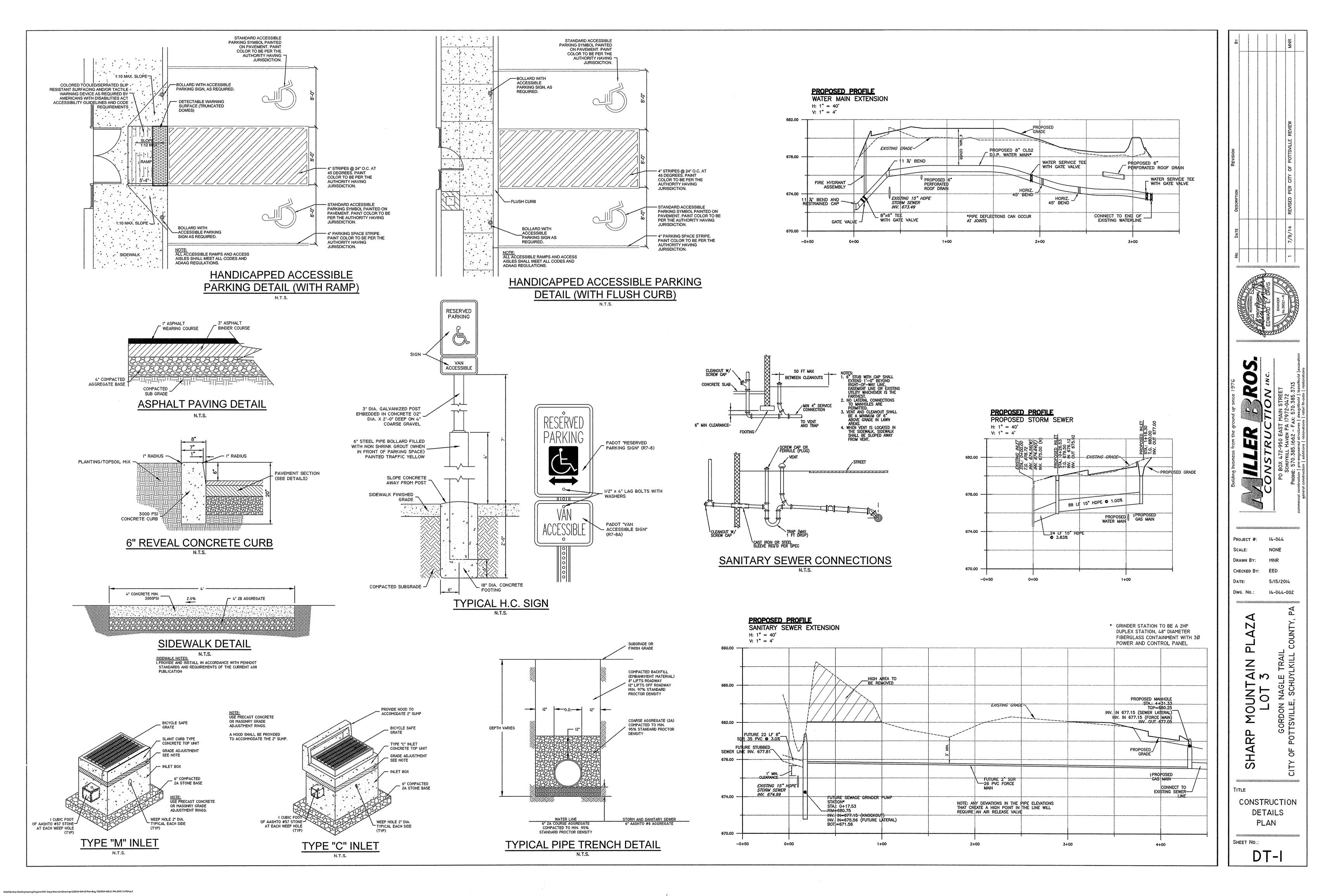
EXISTING CONDITIONS PLAN

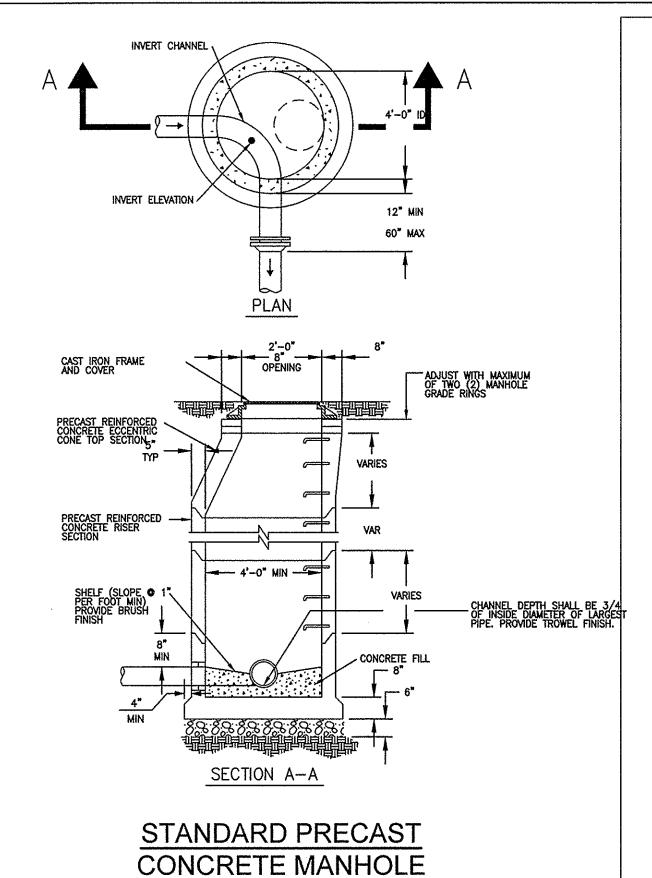
EX-I

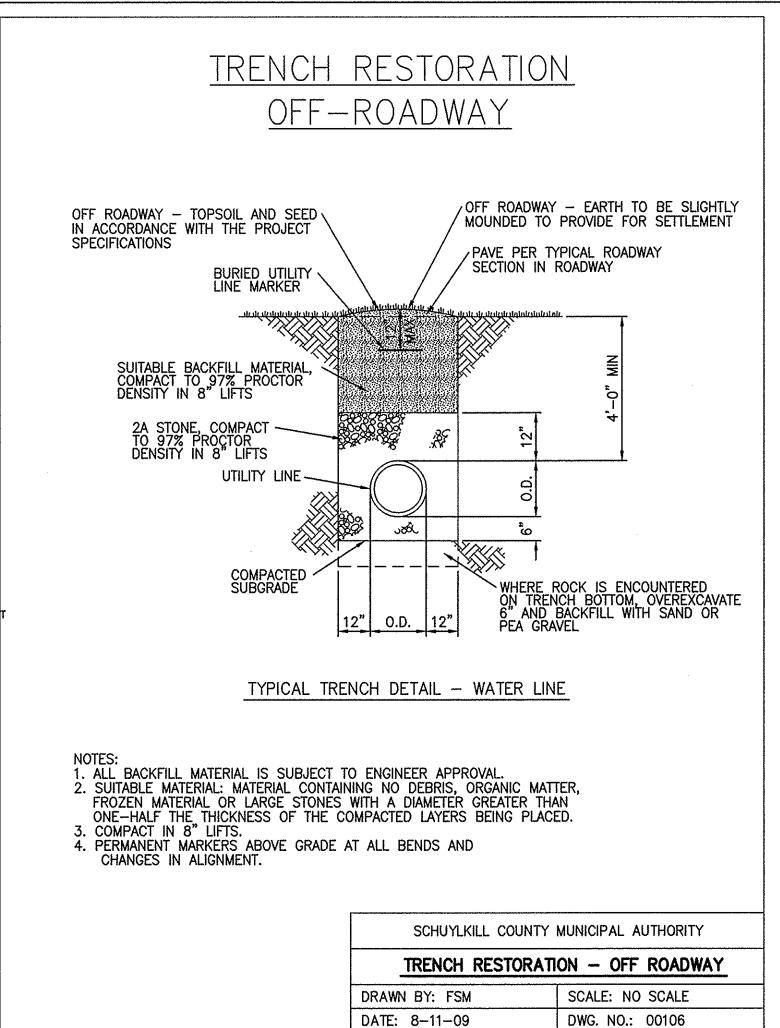


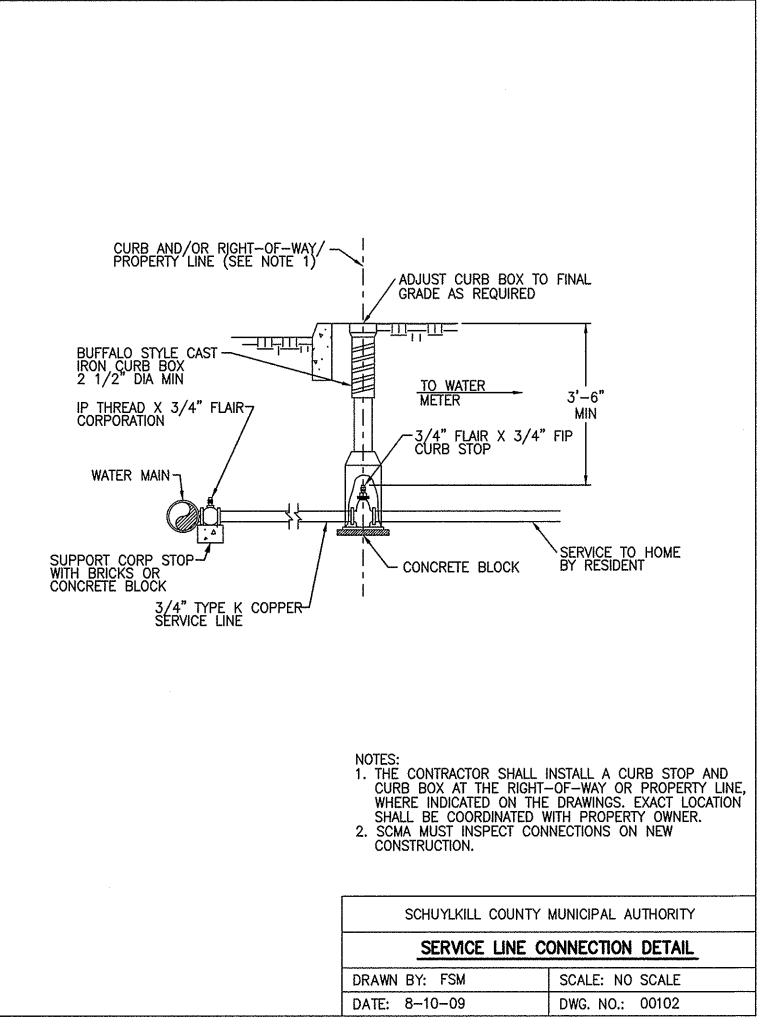


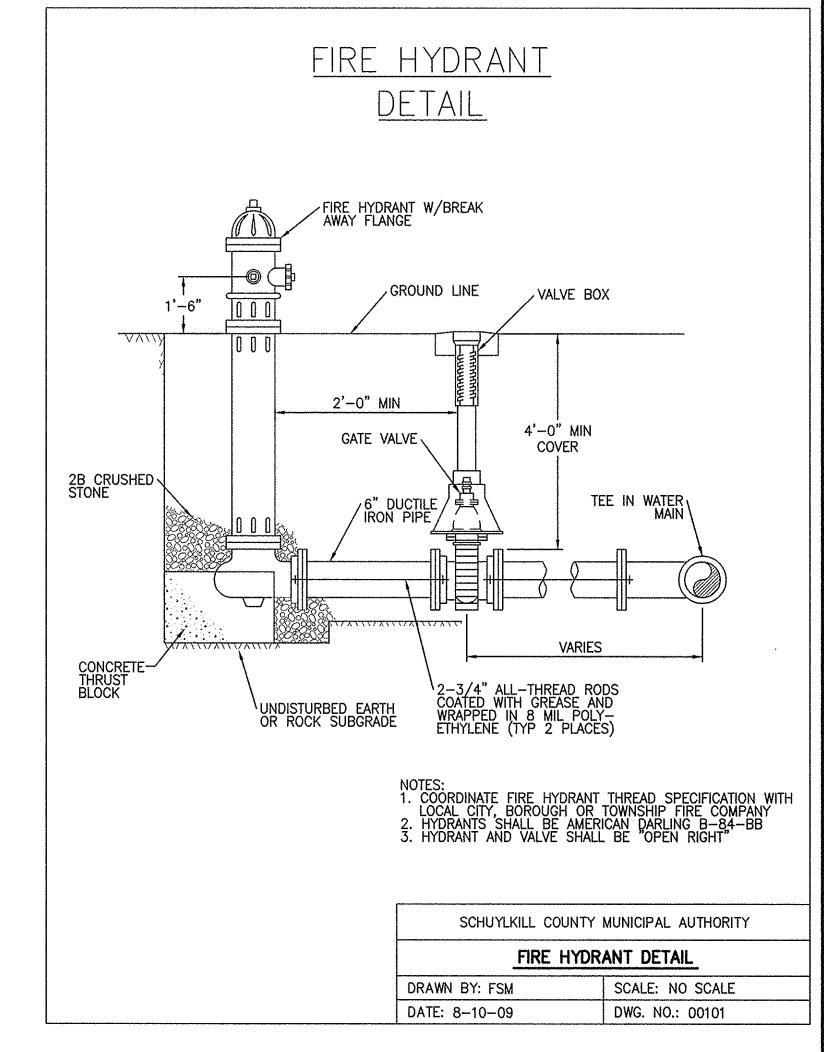
14-044-002

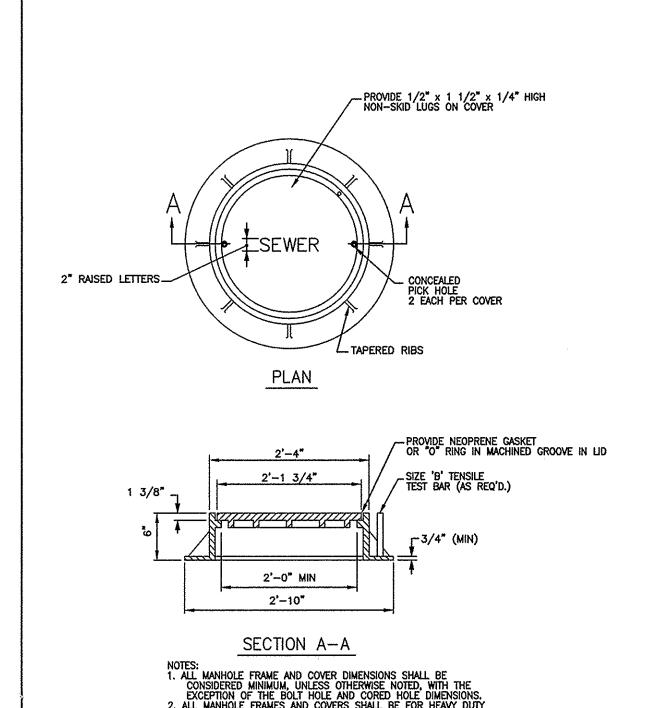










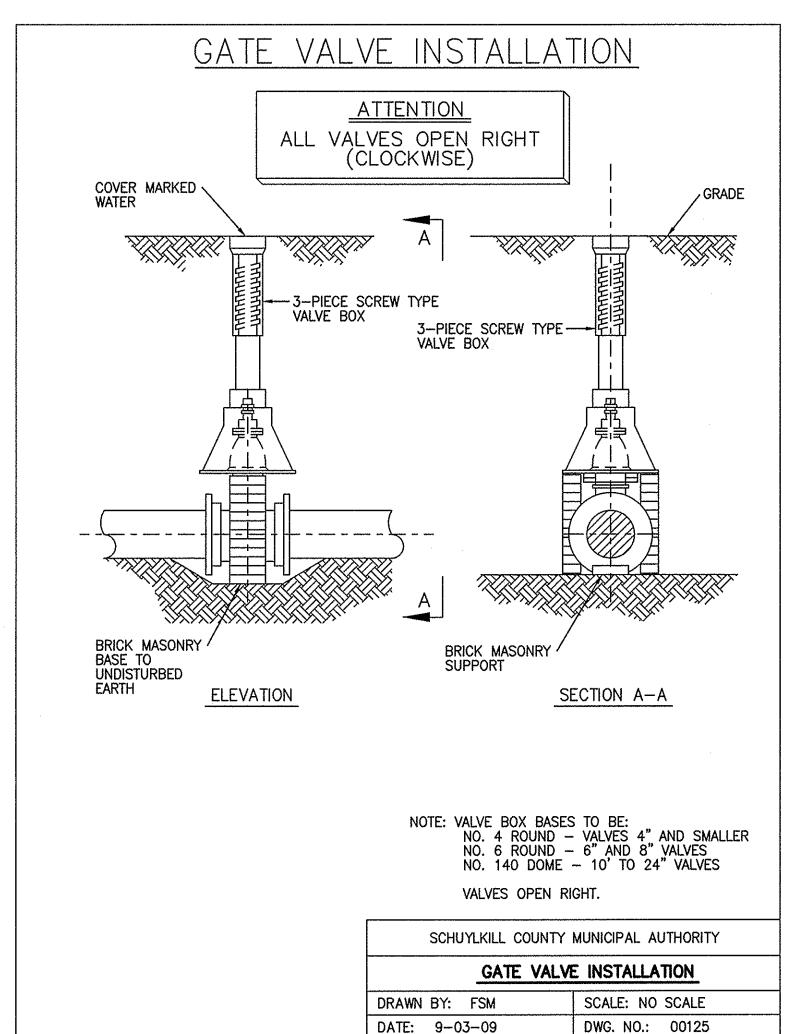


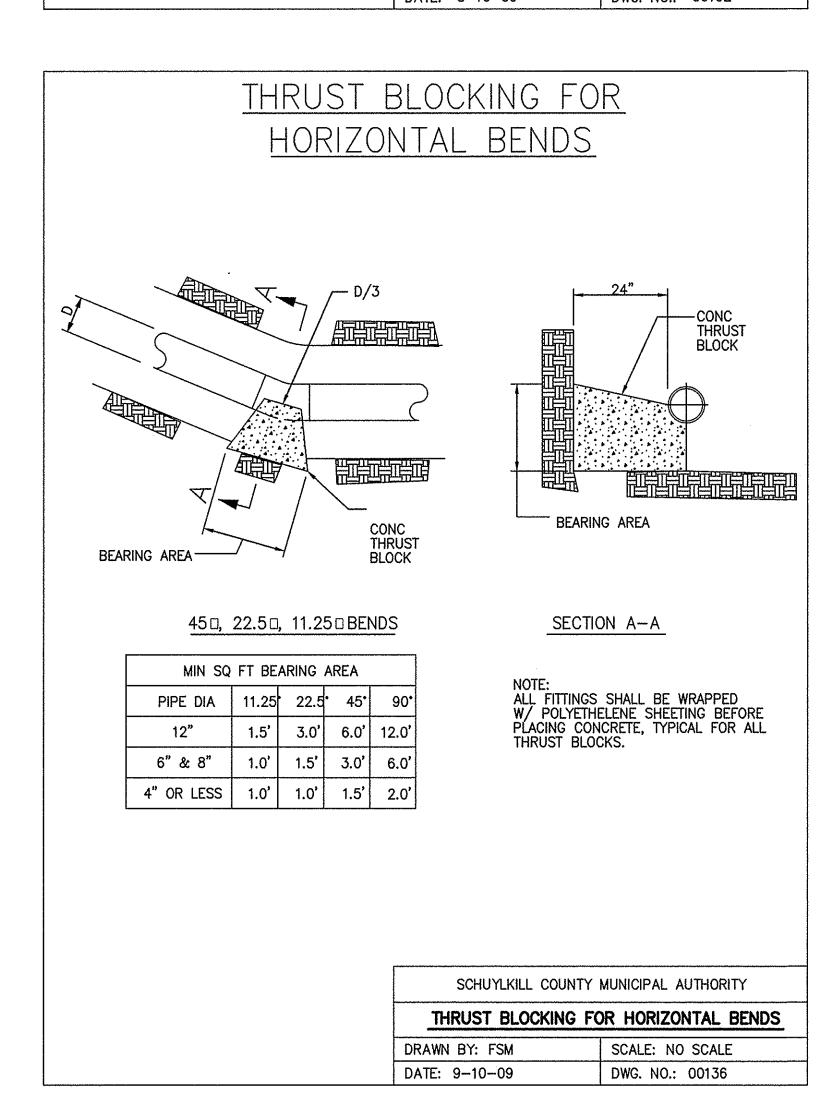
STANDARD MANHOLE

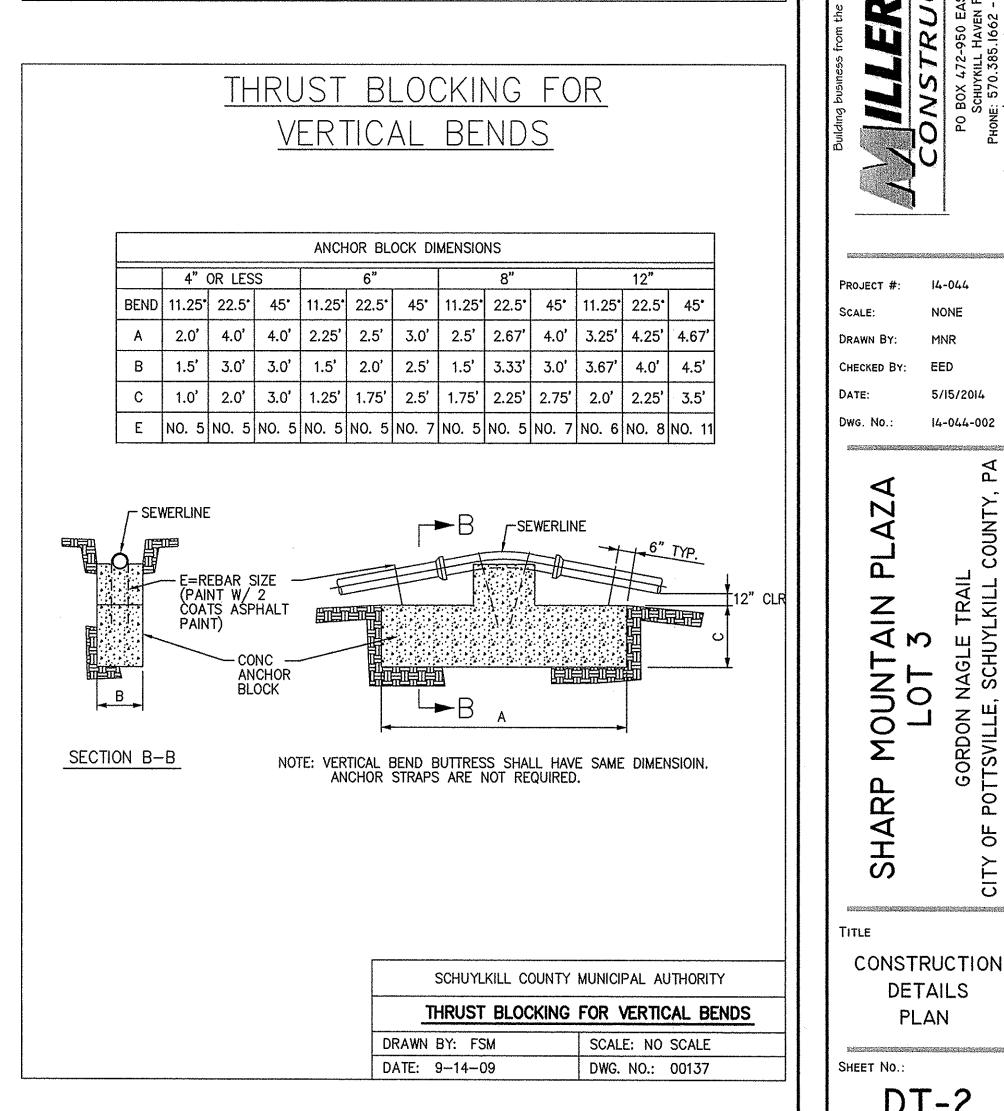
FRAME AND COVER


N.T.S.

MARSHU Bros DockEnglasering/Frojects/MSC Sharp Macmalah/Drawlaga/CAD/14-044 LD Flunding. 7/9/7014 4:55:15 PM, DWG To PDF-pic









ARP

DETAILS

PLAN

DT-2