

## **CCG-2 ZONED RETAIL STRIP CENTER**

5806 St Augustine Road, Jacksonville, FL 32207



### PROPERTY DESCRIPTION

Retail strip center unit centrally located building in south Jacksonville. This recently renovated multi-tenant building is ideal for most professional businesses and is close proximity to other strip centers, business developments and residential properties.

### **LOCATION DESCRIPTION**

Located in Southside/San Marco area just NW of University Blvd W and St. Augustine Road intersection less than a mile from US1/Philips Highway and I-95.

## **PROPERTY HIGHLIGHTS**

- 15,900 Annual Avg. Daily Traffic (AADT)!
- Available Immediately!

#### **OFFERING SUMMARY**

Lease Rate:		\$19.00 SF/yr (NNN)		
Available SF:			890 SF	
Building Size:			5,216 SF	
DEMOGRAPHICS	0.3 MILES	0.5 MILES	1 MILE	
Total Households	125	594	3,357	
			,	
Total Population	316	1,419	7,994	
Total Population  Average HH Income	316 \$97,252	1,419 \$94,460	7,994 \$81,569	



# LEASE

# **5806 ST AUGUSTINE ROAD**

Jacksonville, FL 32207







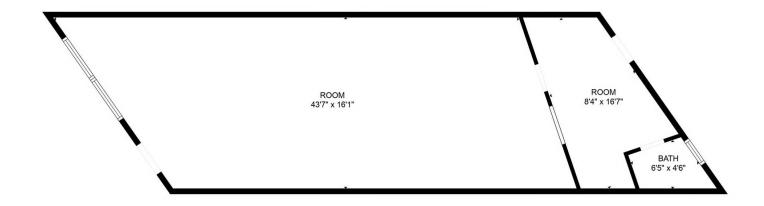






# **5806 ST AUGUSTINE ROAD**

Jacksonville, FL 32207



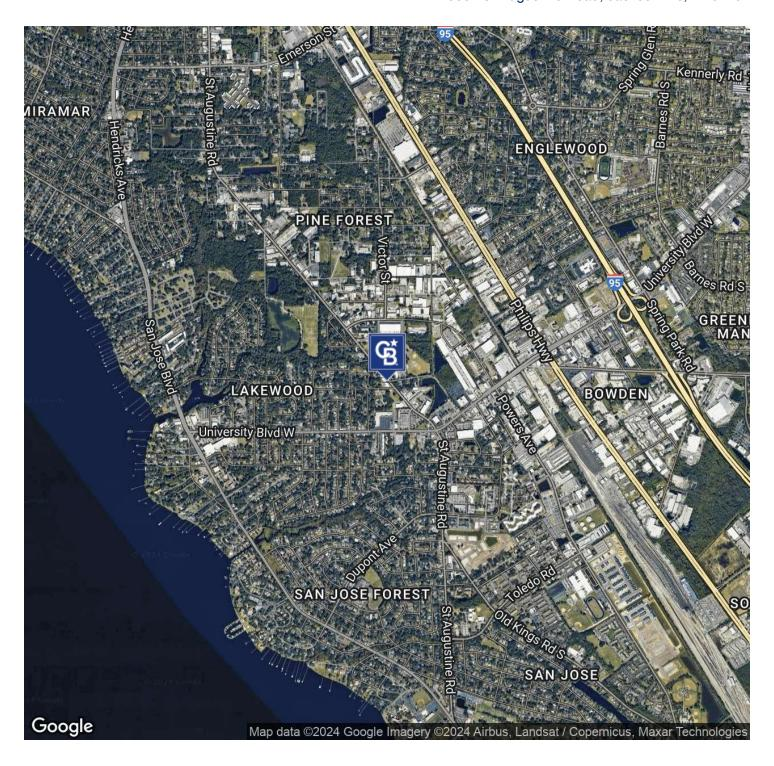
FLOOR PLAN CREATED BY CUBICASA APP. MEASUREMENTS DEEMED HIGHLY RELIABLE BUT NOT GUARANTEED.





## **CCG-2 ZONED RETAIL STRIP CENTER**

5804 St Augustine Road, Jacksonville, FL 32207

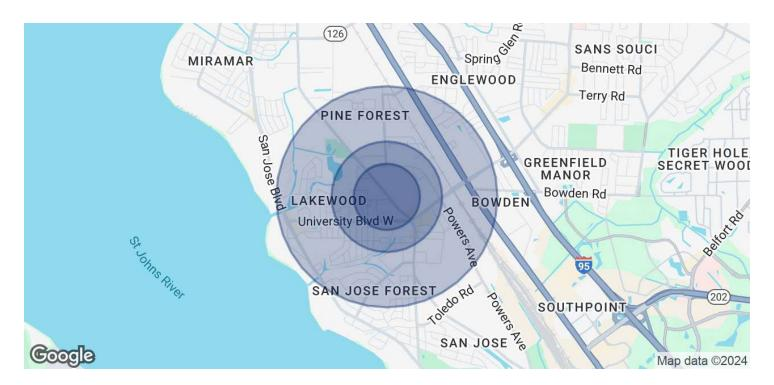






## **CCG-2 ZONED RETAIL STRIP CENTER**

5804 St Augustine Road, Jacksonville, FL 32207



POPULATION	0.3 MILES	0.5 MILES	1 MILE
Total Population	316	1,419	7,994
Average Age	42	43	43
Average Age (Male)	41	42	41
Average Age (Female)	43	45	45
HOUSEHOLDS & INCOME	0.3 MILES	0.5 MILES	1 MILE
Total Households	125	594	3,357
# of Persons per HH	2.5	2.4	2.4
Average HH Income	\$97,252	\$94,460	\$81,569

Demographics data derived from AlphaMap

