





ZONED M1 & B2

24,675 SF PLANNED WAREHOUSE

GREAT LOCATION

Business

Friendly

RICHMOND HWY STAFFORD COUNTY, VA

Executive Summary

Significant opportunity, offering 6 Parcels totaling 34.81 acres of mixed-use land in Stafford County, Virginia. The property can be purchased as-is or available for individual parcel purchase through an overall development plan.

Located in Stafford County Virginia and fronting Richmond Hwy (Route 1), this property is just down the street from Stafford Airport and 75 industrial businesses. The property is located less than 2 miles from 1-95. The 34.81 acres consists of 2 remaining M1 lots and 2 remaining B2 lots. This project is located within a premier location in Stafford County for industrial users and is adjacent to a cluster of 850,000 SF of industrial space.

Low business tax (including no Business License Tax) and real estate tax rates in Stafford County are designed to promote commercial growth and expand job opportunities. The county is also projected to be the fastest growing suburb of Washington D.C. through 2040 with over 141% population growth.

LOCATION Stafford County Virginia #1 Fastest Growing DC Suburb/ County through 2040 LOW **TAXES** HIGHLY **EDUCATED** WORKFORCE



Stafford County is situated less than 30 miles from Washington D.C. in northern Virginia. Stafford County has a population of approximately 130,000 people, which represents an increase of 40% over the past decade. This population consists largely of professionals operating in the federal civil service, US military and private companies which contract to furnish services to the federal government. The United States Marine Corps Base Quantico (located in northern Stafford County just off Interstate 95) has a daytime population of 27,000 military personnel and civilians and an economic impact of over \$5.88 billion yearly.

The residential base in Stafford County is highly educated, young, and family oriented. Stafford County's highly educated workforce comprises of residents and commuters from outside the county. In 2016, an estimated 46.6% of Stafford County's at-place workers had a 2-year College degree or higher. Stafford combines this pro-business approach with amenities like first-rate commercial developments, beautiful parks, award-winning law enforcement, championship golf courses, and nationally ranked schools to create an ideal quality of life, attracting expanding businesses and residential growth.

Stafford County continues to have a budget surplus, positive job growth and a AAA bond rating (Standard & Poor and Fitch). All are indicators of very strong financial health and potential for growth. Few markets in the nation can claim any of these indicators, yet Stafford claims all three. Stafford County also consistently ranks in top 10 wealthiest localities in the USA with a median household Income of \$102,171 (ESRI), and is currently the 5th wealthiest county in the USA (U.S. Census Bureau).

• Total Population: 129,446

Total Households: 42,313

Median Household Income: \$102,171 (ESRI)

• 47% College degree attainment

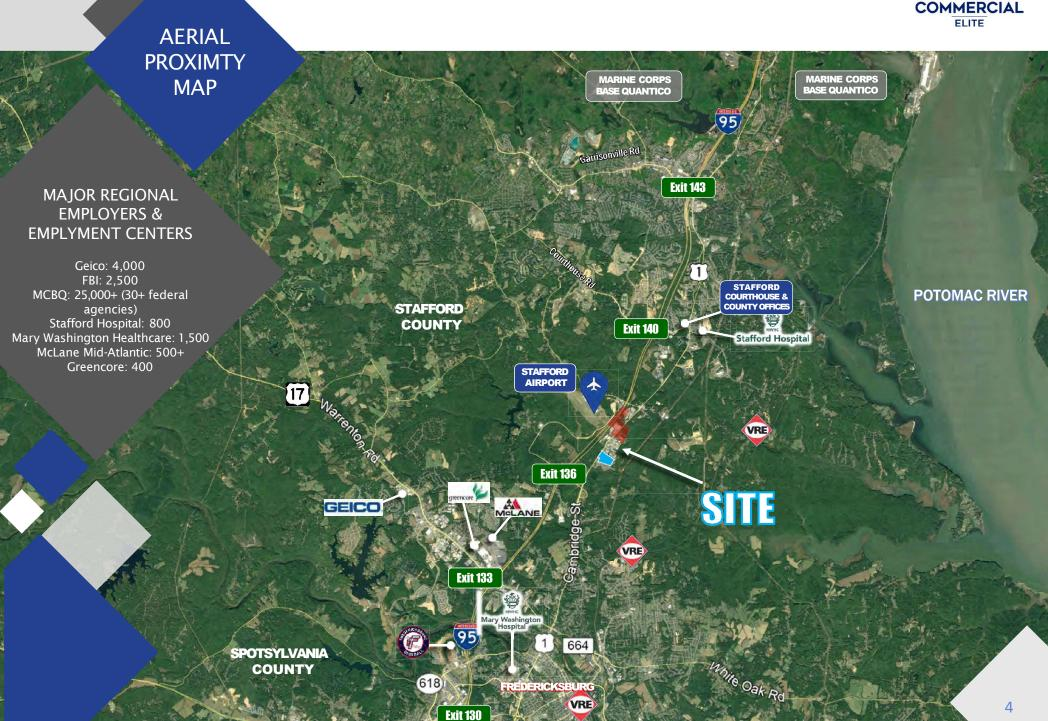
• (4) I-95 Interchanges

No Business License Tax

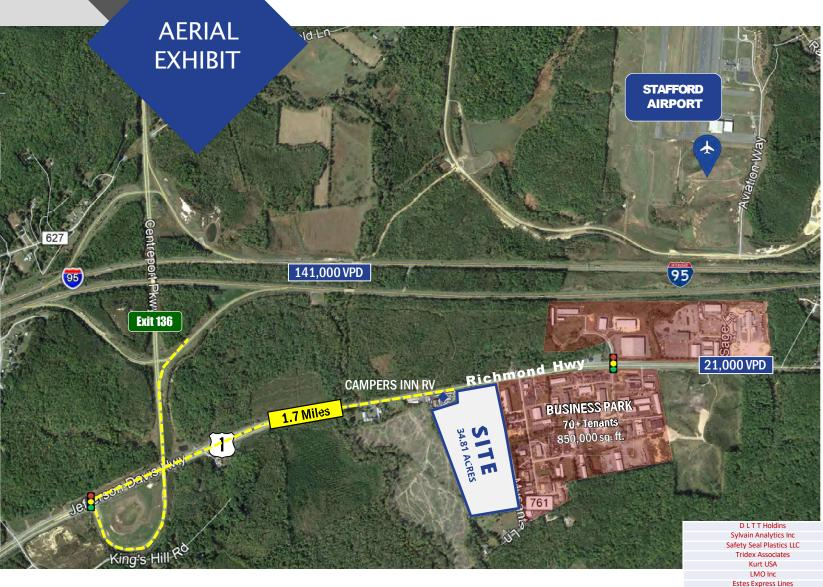
• (3) VRE/Amtrak stations (commuter rail lines)

- Home to Marine Corps Base Quantico with annual economic impact over \$5.8 billion (MCB Quantico Economic Impact Assessment Technical Report, 2012)
- 79.5% Home ownership rate
- Projected to be the fastest growing suburb of Washington D.C. through 2040 with over 141% growth
- Ranked the 5th wealthiest county in the Nation (forbes)











- 1.7 Miles to I-95 (Exit 136)
- Adjacent to major industrial park with over 75 businesses
- · Direct access from Route 1
- Close proximity to Stafford Regional Airport
- 3 Miles from Stafford Hospital
- 3.5 miles from Stafford Courthouse

TENANTS AT INDUSTRIAL PARI Ramsey Masonry Co Inc Railplan International Inc Kwicksilver of Virginia

Jss Services LLC Willmar Corporation SMT Electric Inc

Fairfax Electric Plumbing & Ga

U-Haul Fish Window Cleaning L and G Service

Granite Plus Inc
Fredericksburg Powder Coating LL
Calypso Boarding Kennels

Calypso Boarding Kennels
Twin Jugs Cycle Parts & Service
FinishMaster

Potomac Creek Automotive Enterprise Rent-A-Car Curbmasters & Concrete Inc

Pro Tech
Rand J Automotive Rebuilders

Aquia Stafford Area Plumbing Inc

ServiceMaster Clean F W Devito Inc

Heritage Landscape Services S Coraluzzo Inc

Seasonal Maintenance Co

Wilsey Roofing & Home Improvements Rescue'diesel

> CrossFit Shenanigans Eurotech Auto Service Inc

Capitol Contractors
Stafford Heating & Air Inc

A To Z Carpet & Upholster
Cuzs Tdi Werks LLC

Centerline Fabricators

Brandonbilt Foundations Inc Abs Van Rentals Dominion Recycling

United Transmission Inc

Jm Installations LLC Servoro

Imperial Granite & Marble Inc Pup N Iron Canine Fitness & Learning Cente Donnelly Properties LLC

East Coast Strength and Power LLC
Inspired Touch Signs and Graphics

Sherwin-Williams

Bc Chassis Fabrication LLC

Quarles Fleet Fueling
Apple Transfer

Southeastern Freight Line

United Granite Midco Incorporated

Williams Power Washing Cleaning Serv

Nautical Healers Mare Of Aquia Jon Properties LLC American Traffic Control

Camber Corp

Hawkins Glass Wholesalers LLC

FedEx Ground

Virginia Paving

Richmond Traffic Control









21,000
VEHICLES PER DAY
ON RTE 1 AT SITE



850,000

SQUARE FEET OF INDUSTRIAL SPACE ADJACENT TO SITE











RICHMOND HWY STAFFORD COUNTY, VA



ZONED B-2

3.775 ACRES & 5.719 ACRES

◆ Price: Contact for Pricing

B-2 Zoning - General Business allows for retail and office uses

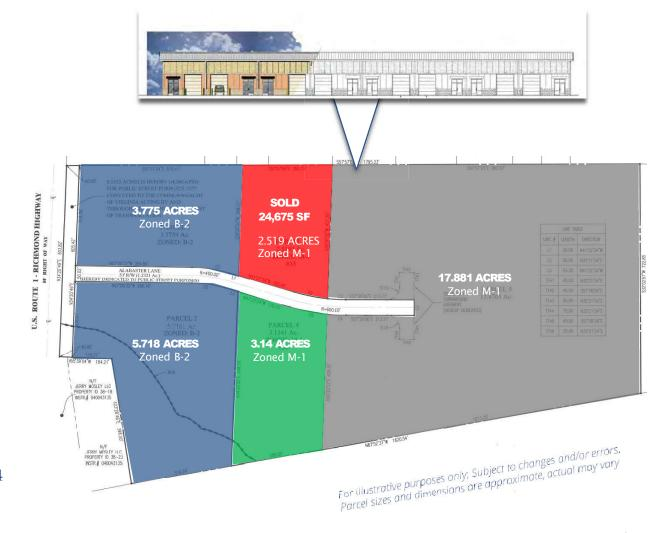


ZONED M-1


2.5193 AC (SOLD)17.881 ACRES3.134 ACRES

Price: Contact for Pricing

- ◆ M-1 Zoning Light Industrial allows for a variety of light industrial business uses
- ♠ Rough graded building sites Lots 1, 2, 3, and 4 (excludes Lot 5).











Permitted Uses | B-2

Adult day care center.

Bakery

Bank and lending institution.

Barber/beauty shop.

Building material sale and storage yard and mulch sale.

Car wash.

Childcare center.

Clinic, medical and dental.

Club. lodge, fraternal organization.

Convenience center.

Convenience store

Dance studio.

Data and computer services

centers.

Drug store.

Dry cleaner/laundry.

Flex office.

Florist.

Funeral home.

General office use.

Gift/antique shop.

Hotel.

Indoor flea market.

Low intensity commercial retail.

Lumber/building/electrical/ plumbing supply with covered storage.

Machinery sale and service.

Medical/dental office.

Medium intensity commercial retail.

Motel.

Pet store.

Place of worship.

Plant and tree nursery/greenhouse.

Printing, publishing, engraving.

Professional office.

Recreational enterprise.

Restaurant.

Retail bakery.

Retail food shop.

School.

School, vocational.

Tailor shop.

Tailor shop.

Veterinary clinic.

Warehousing, mini-storage.

Wholesale business.

Permitted Uses M-1

Aquaculture.

Automobile assembling,

disassembling, painting,

upholstering, repairing,

rebuilding, reconditioning, body

and fender work, truck repairing

or overhauling, tire retreading

or battery manufacture.

Building materials sales and

service yards.

Commercial kennels.

Contractors equipment and

storage yards.

Convenience center.

Convenience store.

Data and computer services

centers.

Fleet parking.

Flex office.

General office uses.

Hotel.

Light industrial uses.

Light manufacturing uses.

Machinery sales and service. Maintenance, rental, and repair of modular units designed for temporary office or classrooms.

Microbrewery

Motor vehicle rental.

Parking and storage of tractor

trailers.

Printing, publishing, engraving.

Railroad sidings.

Restaurants without drive-

through.

School, vocational.

Selected indoor recreational enterprises within industrial

parks.

Storage warehouse.

Veterinary clinic.

Vocational school.

Warehousing, mini-storage.

Welding or machine shops

Wholesale business.





DEMOGRAPHICS	3 MILES	5 MILES	10 MILES	20 MILES	30 MILES
POPULATION	11,915	62,809	207,584	547,198	1,218,452
HOUSEHOLDS	4,092	20,938	72,851	187,333	418,558
AVERAGE HH INCOME	\$108,465	\$128,770	\$114,248	\$112,707	\$119,516

Source: ESRI

