PROPERTY REPORT

306 E White Horse Pike, Galloway, NJ 08205



Presented by

Robert Salvato

New Jersey Real Estate License: 0903215 New Jersey Appraisal License: 0903215 Virginia Other License: Auctioneer 2907004126



Mobile: (609) 705-9143 | Fax: (888) 391-4303

Main: rs@acauctions.net Office: www.acauctions.net

AC Auctions Realty 5216 Atlantic Ave Ventnor City, NJ 08406





306 E White Horse Pike, Galloway, NJ 08205

Off Market

Sold Date: 1/11/1997
Public Record

Property Facts	Public Facts	Listing Facts
Property Type	Commercial	_
Property Subtype	Commercial (General)	-
Number of Units	1	-
Number of Stories	2	-
Lot Size	0.59 acres	-
Lot Dimensions	25592 SF	-
Year Built	1997	_
Garage (spaces)	0	_

Extended Property Facts

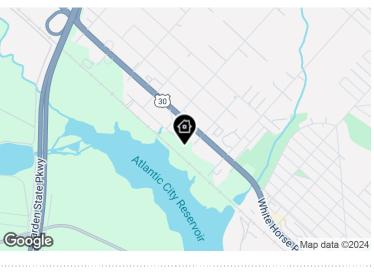
Exterior Details

Lot Size - Square Feet	25592 sq ft
Lot Size - Frontage Feet	108.9 sq ft
Lot Size - Depth Feet	235.0 sq ft
Lot Size - Acres	0.588 ac

This report contains data and information that is publicly available and/or licensed from third parties and is provided to you on an "as is" and "as available" basis. The information is not verified or guaranteed. Neither this report nor the estimated value of a property is an appraisal of the property. Any valuation shown in this report has been generated by use of proprietary computer software that assembles publicly available property records and certain proprietary data to arrive at an approximate estimate of a property's value. Some portions of this report may have been provided by an RPR user; RPR is not responsible for any content provided by its users. RPR and its information providers shall not be liable for any claim or loss resulting from the content of, or errors or omissions in, information contained in this report.







Tenant Data - Total Tenants Found: 2

Tenant / Contact	Suite/ Unit	Move-in Date	Type of Business	Business Start Date
Deluxe Inn	_	_	_	_
_ 6098131489				
Park Inn	_	_	_	_



Public Facts

Owner Information

Owner Name

Mailing Address

Contact Title

Number of Tenants

Legal Description

APN	11 00902-0000-00004
FIPS Parcel Number	3400111 00902-0000-00004
Zoning	СН
Census Tract	340010105.061013
Abbreviated Description	LOT:4 BLK:902 DIST:11 CITY/MUNI/TWP:GALLOWAY TOWNSHIP MAP REF:TAX MAP 2201
City/Municipality/Township	Galloway, NJ 08205
Building Sqft Est.	7,134
General Use	Commercial (General)
Overall Use	GENERAL COMMERCIAL

Assessed Values

Date	Improvements	Land	Total	Тах	
2024	\$570,900	\$149,100	\$720,000	_	
2023	\$570,900	\$149,100	\$720,000	\$23,947	
2022	\$570,900	\$149,100	\$720,000	\$23,119	
2021	\$570,900	\$149,100	\$720,000	\$22,658	
2020	\$570,900	\$149,100	\$720,000	\$22,298	
2019	\$570,900	\$149,100	\$720,000	\$21,888	
2018	\$570,900	\$149,100	\$720,000	\$22,198	
2017	\$570,900	\$149,100	\$720,000	-	
2016	\$570,900	\$149,100	\$720,000	\$22,003	
2015	\$570,900	\$149,100	\$720,000	\$21,902	
2014	\$570,900	\$149,100	\$720,000	\$21,175	
2013	\$667,000	\$341,000	\$1,008,000	\$22,226	
2012	\$667,000	\$341,000	\$1,008,000	\$20,704	
2011	\$919,000	\$341,000	\$1,260,000	\$25,439	
2010	_	_	_	\$24,809	



Deed Records

Recording Date	1/24/1997
Document Type	Deed
Sales Price	-
Sales Price Code	_
Buyer Name	
Seller Name	
Document #	
County Transfer Tax	
Total Transfer Tax	_
Book #	6081
Page #	127
Contract Date	1/16/1997
Inter-family Transfer	- 1

Distressed Activity

Recording Date	4/6/2017
Auction City	MAYS LANDING
Auction Date	7/13/2017
Auction Time	1200P
Auction Location	4997 UNAMI BLVD
Document Type	Notice of Foreclosure Sale
Past Due Amount	0
Trustee Name	PELLEGRINO AND FELDSTEIN LLC

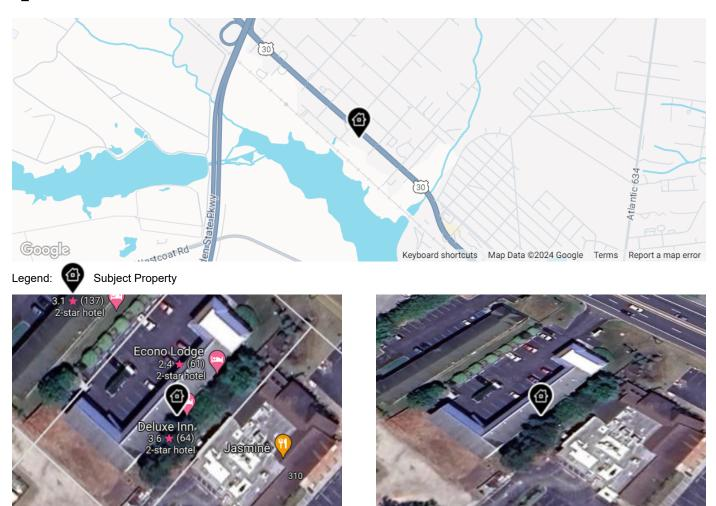
Financial Details

Adjusted Prop. Value	\$720,000
Est. Prop Change Current Owner	88%
Default History	PRIOR DEFAULT, THIS OWNER
New Applicant Underwriting Score	84
Property Use Reliability Score	84
Property Use Risk Score	С
Financial Risk Score	84
Local Area Credit Risk Score	С
Special Risk Characteristics	OWNER HAS HAD PROPERTY OVER 10 YRS - LOWER RISK





Maps





Google

Subject Property

Keyboard shortcuts | Map Data | Terms | Report a map error

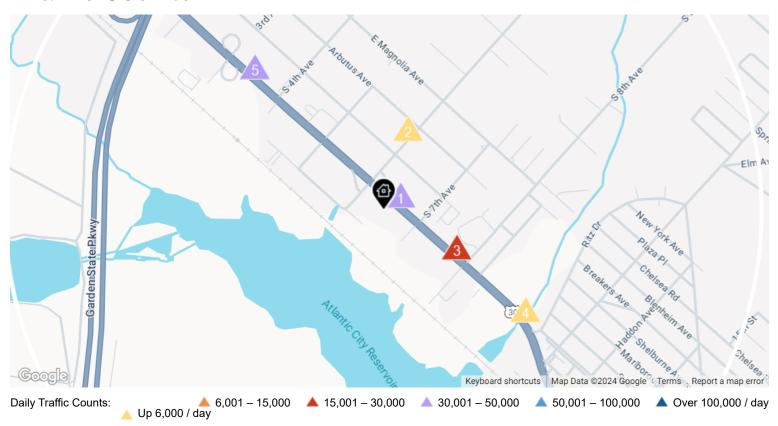


Google

Subject Property

Keyboard shortcuts | Map Data | Terms | Report a map error

Traffic Counts





38,090

2023 Est. daily traffic counts

Street: E White Horse Pike Cross: 7th Ave

Cross Dir: SE Dist: 0.06 miles

Historical counts

Year	Count	Type
2005 🔺	39,212	AADT



5,669

2023 Est. daily traffic counts

Street: 6th Ave Cross: Oakborne Ave

Cross Dir: NE Dist: 0.05 miles

Historical counts

i ilotorioai c	, carrie	
Year	Count	Туре
2020 🔺	5,706	AADT
2004 🔺	5,789	AADT
1998 🔺	4,966	AWDT



27,170

2023 Est. daily traffic counts

Street: White Horse Pike Cross: PkSt

Cross Dir: N Dist: 0.06 miles

Historical counts

Year		Count	Туре
2020	A	23,694	AADT
2018	_	32,825	AADT



5,026

2023 Est. daily traffic counts

Street: Absecon Boulevard Cross: New Jersey Ave

Cross Dir: S Dist: 0.01 miles

Historical sounts

HISTORICE	ai counts	
Year	Count	Type
2017	5,075	AADT



30,543

2023 Est. daily traffic counts

Street: White Horse Pike Cross: S 4th Ave

Cross Dir: NW Dist: 0.04 miles

Historical counts

29,413 AADT

Count Type

▲ 30,741 AADT

2017 🔺 33,790 AADT

NOTE: Daily Traffic Counts are a mixture of actual and Estimates (*)





About RPR (Realtors Property Resource)

- Realtors Property Resource® is a wholly owned subsidiary of the National Association REALTORS®.
- RPR offers comprehensive data including a nationwide database of 164 million properties – as well as powerful analytics and dynamic reports exclusively for members of the NAR.
- RPR's focus is giving residential and commercial real estate practitioners, brokers, and MLS and Association staff the tools they need to serve their clients.
- This report has been provided to you by a member of the NAR.



About RPR's Data

RPR generates and compiles real estate and other data from a vast array of sources. The data contained in your report includes some or all of the following:

- Listing data from our partner MLSs and CIEs, and related calculations, like estimated value for a property or median sales price for a local market.
- **Public records data** including tax, assessment, and deed information. Foreclosure and distressed data from public records.
- Market conditions and forecasts based on listing and public records data.
- Census and employment data from the U.S. Census and the U.S. Bureau of Labor Statistics.
- Demographics and trends data from Esri. The data in commercial and economic reports includes Tapestry Segmentation, which classifies U.S. residential neighborhoods into unique market segments based on socioeconomic and demographic characteristics.
- Business data including consumer expenditures, commercial market potential, retail marketplace, SIC and NAICS business information, and banking potential data from Esri.
- · School data and reviews from Niche.
- Specialty data sets such as walkability scores, traffic counts and flood zones.

Update Frequency

- · Listings and public records data are updated on a continuous basis.
- Charts and statistics calculated from listing and public records data are refreshed monthly.
- · Other data sets range from daily to annual updates.



Learn more

For more information about RPR, please visit RPR's public website: https://blog.narrpr.com







