

Property Summary


Lot Size: Price: 3.24 Acres \$7.50/SF

Property Overview

Approximately 3.24 acres of land behind Bank of the Ozarks on Summerhill Road. This property is situated in a great area with high visibility. A few surrounding businesses in the area include Collom & Carney Eye Institute, Texarkana Surgery Center, Commercial National Bank, AT&T, T-Mobile, Applebee's Grill + Bar, and Waffle House. This property is perfect for retail and office use.

Location Overview

Located on Summerhill Road and Galleria Oaks Drive.



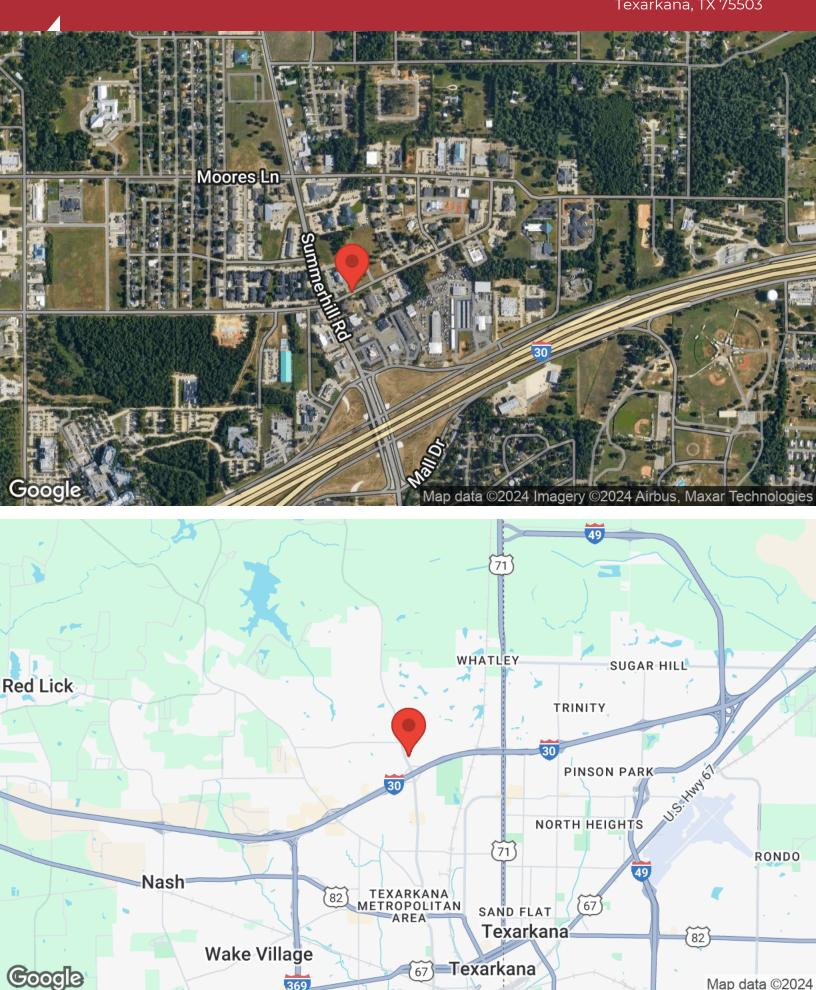


2131 Galleria Oaks Drive Texarkana, TX 75503



Map data ©2024

2131 Galleria Oaks Drive Texarkana, TX 75503

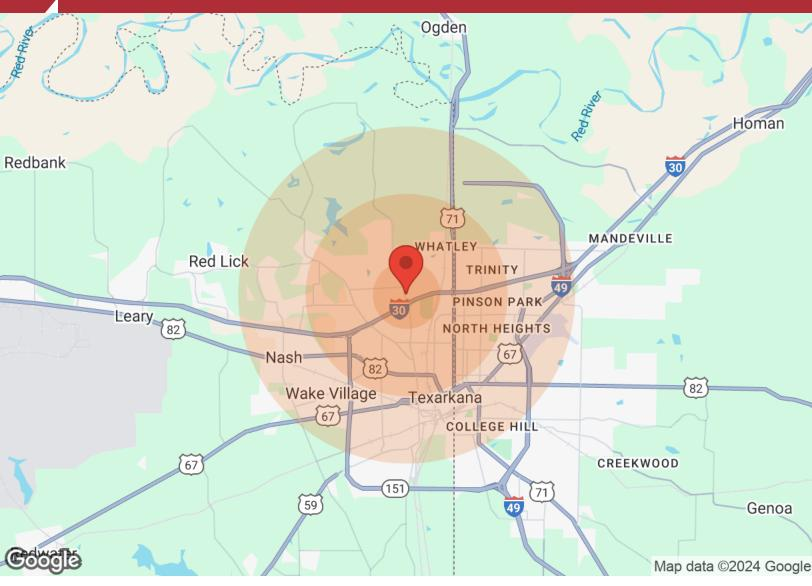


369

2131 Galleria Oaks Drive Texarkana, TX 75503



2131 Galleria Oaks Drive Texarkana, TX 75503



Population	1 Mile	3 Miles	5 Miles
Male	2,205	16,823	30,932
Female	2,455	19,288	33,711
Total Population	4,660	36,111	64,643
Age	1 Mile	3 Miles	5 Miles
Ages 0-14	804	7,670	13,899
Ages 15-24	612	5,071	9,174
Ages 25-54	1,524	13,847	24,769
Ages 55-64	667	4,082	7,125
Ages 65+	1,053	5,441	9,676
Race	1 Mile	3 Miles	5 Miles
White	3,939	21,826	38,148
Black	521	12,400	23,207
Am In/AK Nat	N/A	24	55
Hawaiian	N/A	N/A	N/A
Hispanic	153	1,936	3,413
Multi-Racial	224	3,232	5,794

Income	1 Mile	3 Miles	5 Miles
Median	\$72,129	\$42,427	\$40,643
< \$15,000	88	2,826	5,305
\$15,000-\$24,999	131	1,909	3,230
\$25,000-\$34,999	188	1,930	3,052
\$35,000-\$49,999	286	2,526	4,140
\$50,000-\$74,999	518	2,912	5,063
\$75,000-\$99,999	274	1,355	2,124
\$100,000-\$149,999	264	1,074	2,080
\$150,000-\$199,999	101	355	693
> \$200,000	93	269	411
Housing	1 Mile	3 Miles	5 Miles
Total Units	1,868	15,623	26,823
Occupied	1,755	13,941	24,107
Owner Occupied	1,160	7,118	12,585
Renter Occupied	595	6,823	11,522
Vacant	113	1,682	2,716