

#### PROPERTY SUMMARY





#### OFFERING SUMMARY

LEASE RATE:	\$12.00 SF/yr (NNN)		
NUMBER OF UNITS:	2		
AVAILABLE SF:	3,000 - 19,500 SF		
LOT SIZE:	1.42 Acres		
BUILDING SIZE:	19,500 SF		

#### PROPERTY DESCRIPTION

2 Buildings Totaling 19,500 SF on Two Parcels - 1.42 Acres Will Divide to +/- 3,000 SF

Building 1 - 12,000 SF, 12'+ Ceiling Height, 900 SF Office 6 Roll Up Doors, 3 Phase Power, WH Dimensions 200' X 50' Deep

Building 2 - 7,500 SF, 14'+ Ceilings, 4 Roll Up Doors, 125'X 60'

Easy Access Directly From Dunlawton Ave Additional 0.53 Acres May Be Available for Outside Storage Ample Parking and Tractor Trailer Access


NNN Expenses Anticipated @ +/- \$4.45 / SF

CARL W. LENTZ IV, MBA, CCIM

O: 386.566.3726 carl.lentz@svn.com FL #BK3068067 TIM C. DAVIS, CCIM



### PROPERTY LAYOUT

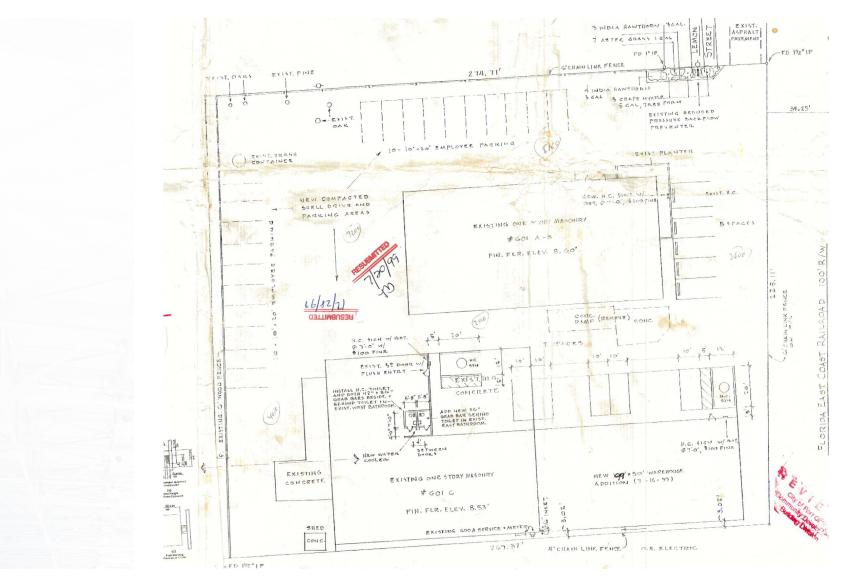


CARL W. LENTZ IV, MBA, CCIM

O: 386.566.3726 carl.lentz@svn.com FL #BK3068067 TIM C. DAVIS, CCIM



# SITE PLAN



CARL W. LENTZ IV, MBA, CCIM

O: 386.566.3726 carl.lentz@svn.com FL #BK3068067 TIM C. DAVIS, CCIM



# **ADDITIONAL PHOTOS**













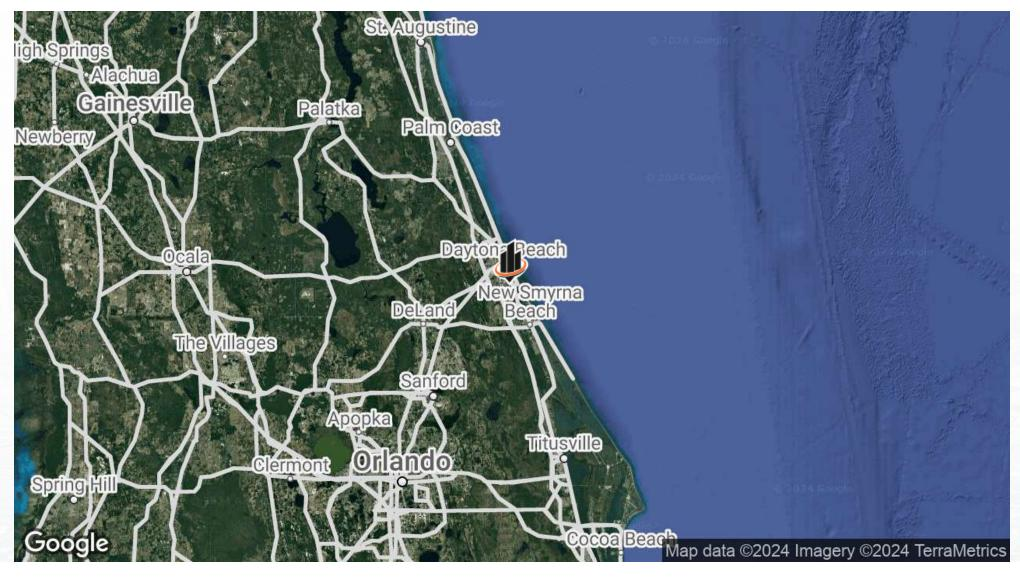


CARL W. LENTZ IV, MBA, CCIM

O: 386.566.3726 carl.lentz@svn.com FL #BK3068067 TIM C. DAVIS, CCIM



# **LOCATION MAP**



CARL W. LENTZ IV, MBA, CCIM

O: 386.566.3726 carl.lentz@svn.com FL #BK3068067 TIM C. DAVIS, CCIM



### **DEMOGRAPHICS MAP & REPORT**

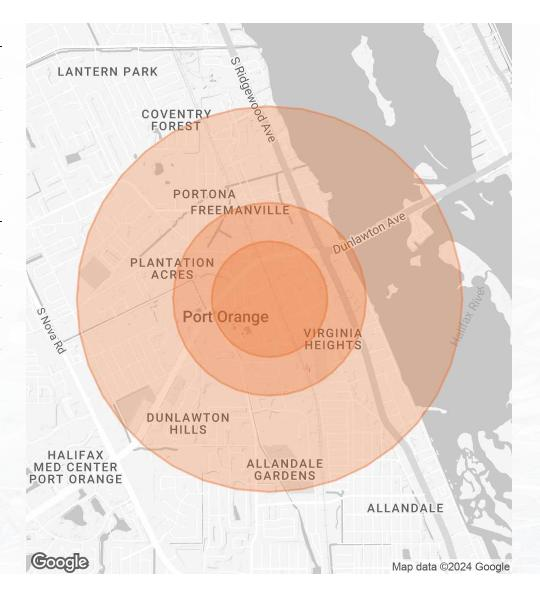
POPULATION	0.3 MILES	0.5 MILES	1 MILE
TOTAL POPULATION	544	1,531	6,012
AVERAGE AGE	49	47	47
AVERAGE AGE (MALE)	48	46	46
AVERAGE AGE (FEMALE)	50	48	48
HOUSEHOLDS & INCOME	0.3 MILES	0.5 MILES	1 MILE
TOTAL HOUSEHOLDS	264	720	2,790
# OF PERSONS PER HH	2.1	2.1	2.2
AVERAGE HH INCOME	\$47,294	\$50,819	\$56,967

\$205,247

\$223,295

Demographics data derived from AlphaMap

**AVERAGE HOUSE VALUE** 



CARL W. LENTZ IV, MBA, CCIM

O: 386.566.3726 carl.lentz@svn.com

FL #BK3068067

TIM C. DAVIS, CCIM

O: 386.566.4917 tim.davis@svn.com

\$193,249



