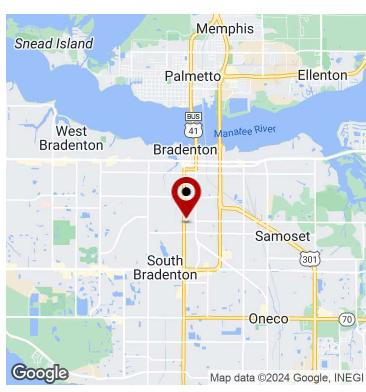


1266 28th Ave W, Bradenton, FL 34205

Warehouse with IOS

Executive Summary





OFFERING SUMMARY

Asking IOS: \$3.00/SF Lease Rate: Warehouse: \$14.00/SF

OpEx: \$3.56/SF

Available SF: IOS: 16,065 SF (approx) Warehouse: 6,000 SF

Total Bldg. Size: 17,400 SF

Number of Units: 4

Zoning: Heavy Commercial (HC)

Market: Tampa/St Petersburg

Submarket: Manatee

Traffic Count: 21.000+ VPD

PROPERTY OVERVIEW

Prime industrial leasing opportunity at 1266 28th Ave W, Bradenton. The 6,000 SF warehouse space and approximately 16,065 SF outdoor storage area can accommodate many industrial uses. With ample parking and excellent visibility, this property ensures convenience for both employees and customers. It is a 5 minute drive south of downtown Bradenton in the heart of Manatee County. The location offers easy access to major highways and transportation hubs, such as US-41 (S Tamiami Trail), US-301, and I-75.

The 6,000 SF warehouse includes 2 drive-in bays, 18' ceiling height, office space and has plenty of space to accommodate parking. The approximately 16,065 SF (0.37 AC) outdoor storage area is approximately 119' by 135'. Water and electricity are available to hook up.

Allowable uses include but are not limited to: outdoor storage IOS, lumberyard, office, auto repair, retail sales & leasing, automotive retail sales & leasing, and equipment repair sales & leasing.

PROPERTY HIGHLIGHTS

- Approx. 16,065 square feet (0.37 acres) Vacant Land for IOS
- · 6,000 SF Warehouse with ample parking
- 18' Clear Height
- 2 Drive-In Bays
- Corner Property with Multiple Ingress/Egress Points



Property Details

LOCATION INFORMATION

Building Name Warehouse with IOS
Street Address 1266 28th Ave W
City, State, Zip Bradenton, FL 34205
County Manatee
Market Tampa/St Petersburg
Sub-market Manatee
Cross-Streets 14th St W/US-41/N Tamiami Trl
Nearest Highway I-75

Sarasota Bradenton

International Airport

PROPERTY INFORMATION

Property Type Industrial
Property Subtype Warehouse/Distribution
Zoning Heavy Commercial (HC)
Corner Property Yes
Traffic Count 21,000+ VPD
Traffic Count Street 14th St W x 27th Ave W

BUILDING INFORMATION

Nearest Airport

Building Size 17,400 SF
Occupancy % 75.0%
Tenancy Multiple
Ceiling Height 18 ft
Number of Floors 1



Additional Photos







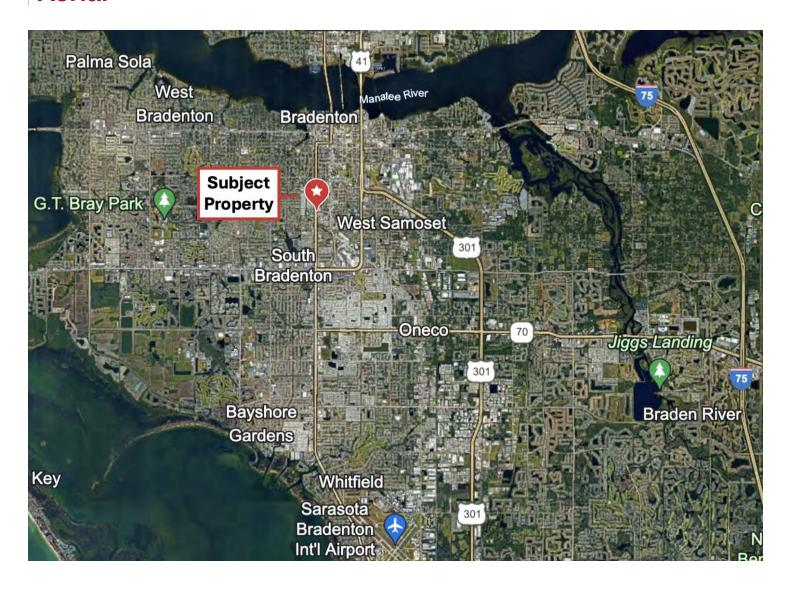


Retailer Map



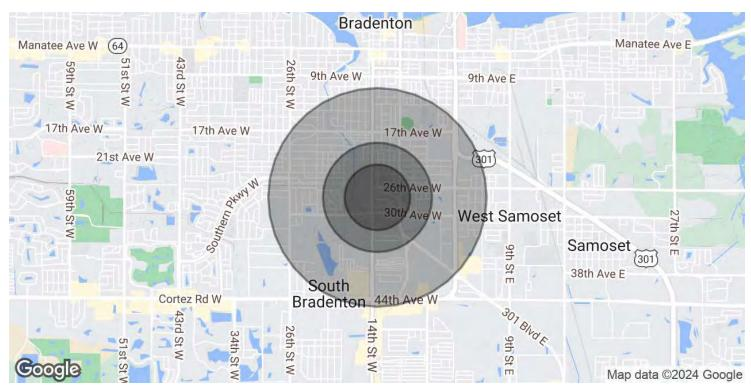


Aerial





Demographics Map & Report



POPULATION	0.3 MILES	0.5 MILES	1 MILE
Total Population	1,213	4,992	20,576
Average Age	40	44	43
Average Age (Male)	40	42	41
Average Age (Female)	41	45	44
HOUSEHOLDS & INCOME	0.3 MILES	0.5 MILES	1 MILE
Total Households	468	1,956	8,384
# of Persons per HH	2.6	2.6	2.5
Average HH Income	\$49,941	\$54,550	\$58,206
Average House Value	\$193,536	\$179,682	\$186,881
Demographics data derived from AlphaMap			

