

260 N ROUTE 303, WEST NYACK, NY 10994



## **OFFERING SUMMARY**

Available SF: 6.889 SF

Lease Rate: Call For Details

## **REAR EXTERIOR**



## **PROPERTY OVERVIEW**

Office Building/Pad Site

## **PROPERTY HIGHLIGHTS**

- Available Immediately
- 6,889 SF Office Building/Pad Site on .59 Acres
- Not Divisible
- 21 Parking Spaces
- Strong Market Area
- Convenient Access to NYS Thruway, Route 87, Route 287, & the Mario Cuomo Bridge


FOR MORE INFORMATION CONTACT:

#### SCOTT MILICH






260 N ROUTE 303, WEST NYACK, NY 10994










#### FOR MORE INFORMATION CONTACT:

#### SCOTT MILICH





# WEST NYACK, NY 260 N ROUTE 303, WEST NYACK, NY 10994



#### FOR MORE INFORMATION CONTACT:

#### **SCOTT MILICH**





260 N ROUTE 303, WEST NYACK, NY 10994



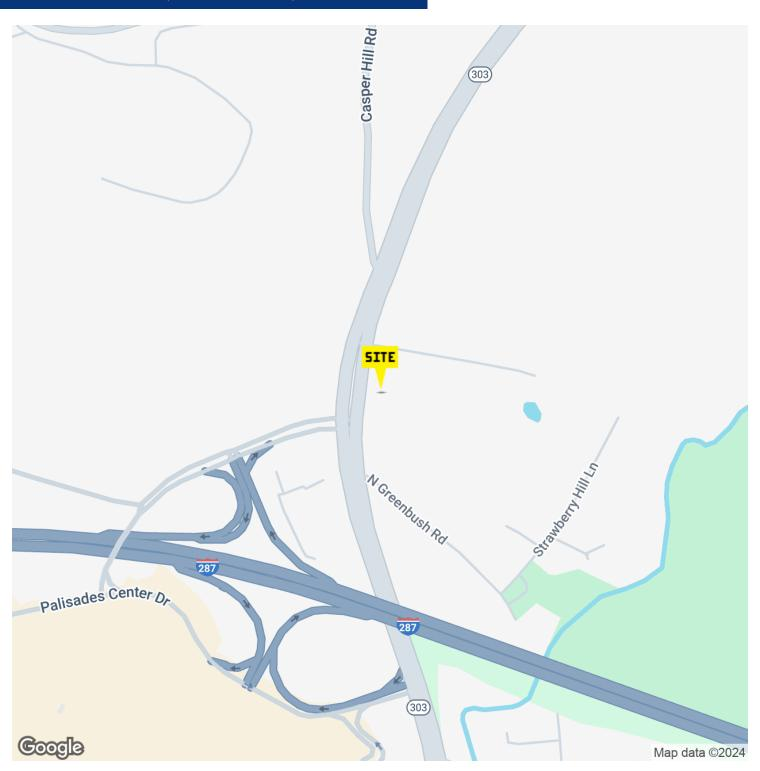
FOR MORE INFORMATION CONTACT:

#### SCOTT MILICH





260 N ROUTE 303, WEST NYACK, NY 10994



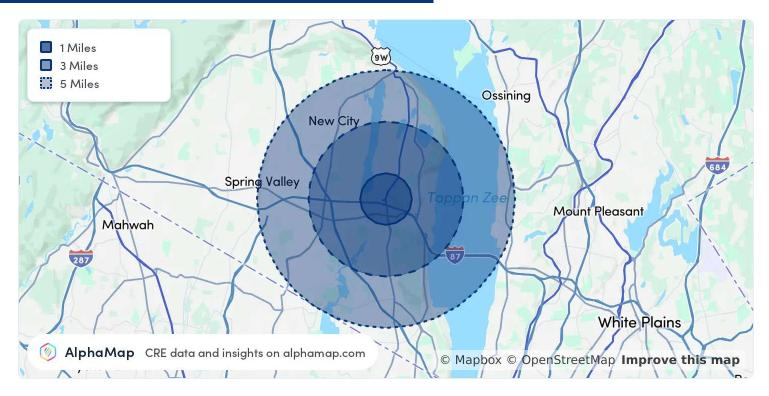
#### FOR MORE INFORMATION CONTACT:

#### **SCOTT MILICH**





260 N ROUTE 303, WEST NYACK, NY 10994



POPULATION	1 MILE	3 MILES	5 MILES
Total Population	4,315	48,291	145,485
Average Age	44	44	42
Average Age (Male)	42	43	40
Average Age (Female)	45	45	43

HOUSEHOLD & INCOME	1 MILE	3 MILES	5 MILES
Total Households	1,665	17,965	49,004
Persons per HH	2.6	2.7	3
Average HH Income	\$143,053	\$175,291	\$172,801
Average House Value	\$559,325	\$685,625	\$658,250
Per Capita Income	\$55,020	\$64,922	\$57,600

Map and demographics data derived from AlphaMap

#### FOR MORE INFORMATION CONTACT:

#### SCOTT MILICH

