PIKESVILLE, MD DEVELOPMENT PARCEL - 1.5 (+/-) ACRES



Property Summary

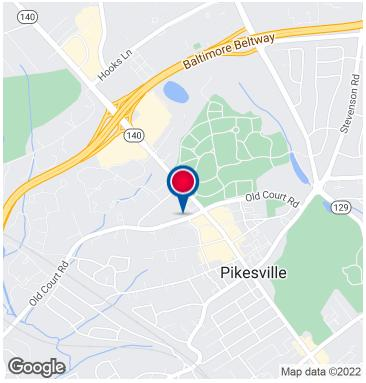


PROPERTY DESCRIPTION

- * Rare highly-visible OR-1 zoned 1.5 +/- acre development parcel in the heart of Pikesville
- * Easy access to I-695 and I-795
- * A perfect place for your signature office
- * 15,800 average daily traffic volume on Old Court Road

PERMITTED USES INCLUDE:

- Office Buildings
- Houses of worship
- Child care centers (with certain limits)
- Schools
- Approximately 8 housing units

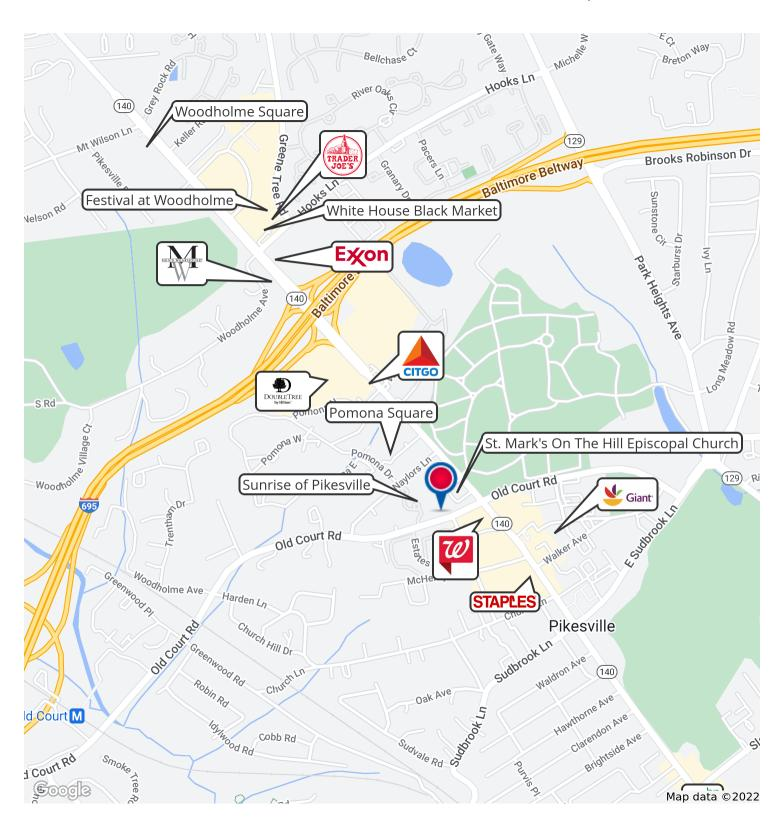


OLD COURT ROAD NEAR REISTERSTOWN ROAD, PIKESVILLE, MD 21208

PIKESVILLE, MD DEVELOPMENT PARCEL - 1.5 (+/-) ACRES



Retailer Map



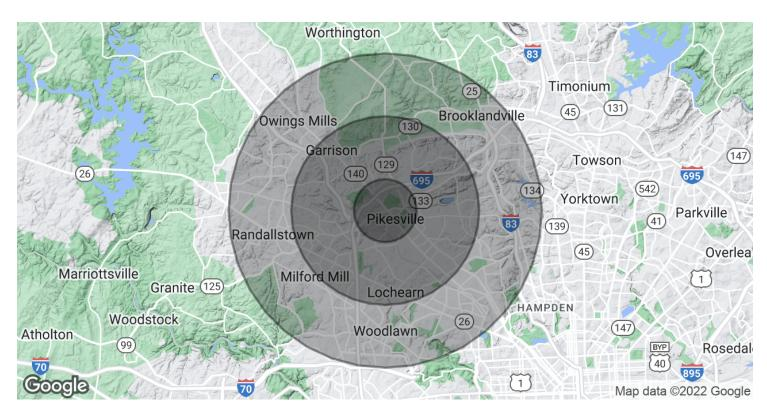
443.921.9326 aputzel@troutdaniel.com

The information contained in this marketing brochure has been obtained from sources we believe to be reliable; however, Trout Daniel & Associates LLC has not verified, and will not verify any of the information contained herein, nor has Trout Daniel & Associates LLC conducted any investigation regarding these matters and makes no warranty or representation whatsoever regarding the accuracy or completeness of the information provided. An agent indicated by an asterisk (*) has a direct or indirect ownership interest in this property.

PIKESVILLE, MD DEVELOPMENT PARCEL - 1.5 (+/-) ACRES



Demographics Map & Report



| POPULATION | 1 MILE | 3 MILES | 5 MILES |
|--------------------------------------|---------------------|-----------------------|------------------------|
| Total Population | 10,676 | 101,390 | 268,166 |
| Average Age | 48.9 | 40.9 | 39.3 |
| Average Age (Male) | 46.7 | 38.1 | 37.1 |
| Average Age (Female) | 51.1 | 43.4 | 41.1 |
| | | | |
| | | | |
| HOUSEHOLDS & INCOME | 1 MILE | 3 MILES | 5 MILES |
| HOUSEHOLDS & INCOME Total Households | 1 MILE 5,335 | 3 MILES 42,482 | 5 MILES 105,968 |
| | | | |
| Total Households | 5,335 | 42,482 | 105,968 |

^{*} Demographic data derived from 2020 ACS - US Census