

Lincor Park Shopping Center

2113-2125 S Linden Flint, Michigan 48532

Property Highlights

- Located on Linden Rd and Corunna Rd
- Close Proximity to the Major Expressways I-75 and I-69
- Anytime Fitness Outlot 4,400 SF Available
- Former Inline Yoga Studio 1,400 SF Available
- Former Kabob City 3,950 SF Available
- Former Jewelry Store 1,550 SF Available
- Notable Area Retailers Include: Gordon Food Service, Sam's Club, Home Depot, ALDI, Salvation Army, and Walmart
- Great Tenant Mix

OFFERING SUMMARY			
Available SF	1,400 - 4,400 SF		
Lease Rate	\$15.00/PSF NNN		
Lot Size	7.05 Acres		
Building Size	52,243 SF		

DEMOGRAPHICS					
Stats	Population	Avg. HH Income			
1 Mile	3,465	\$47,712			
3 Miles	34,911	\$55,069			
5 Miles	104,489	\$51,501			

For more information

Ron Goldstone

O: 248 351 4371 goldstone@farbman.com

Brandon Ben-Ezra

O: 947 517 6226 ben-ezra@farbman.com









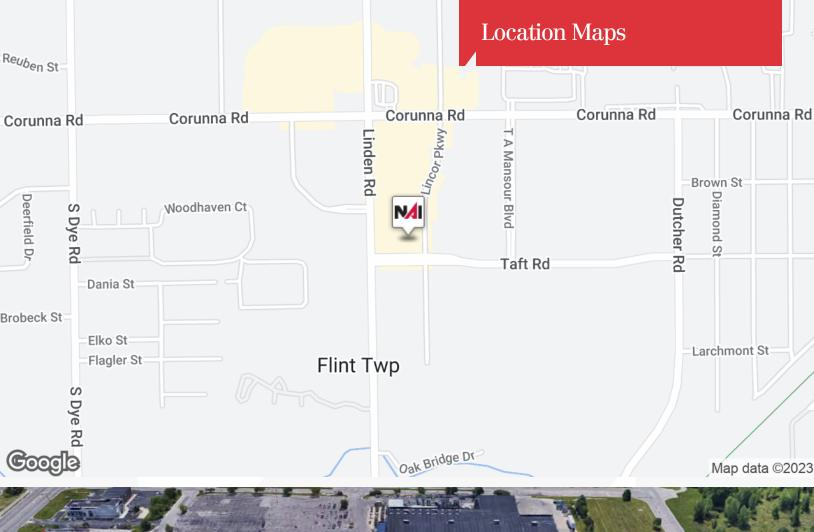








28400 Northwestern Hwy Fourth Floor Southfield, MI 48034 248 353 0500 tel





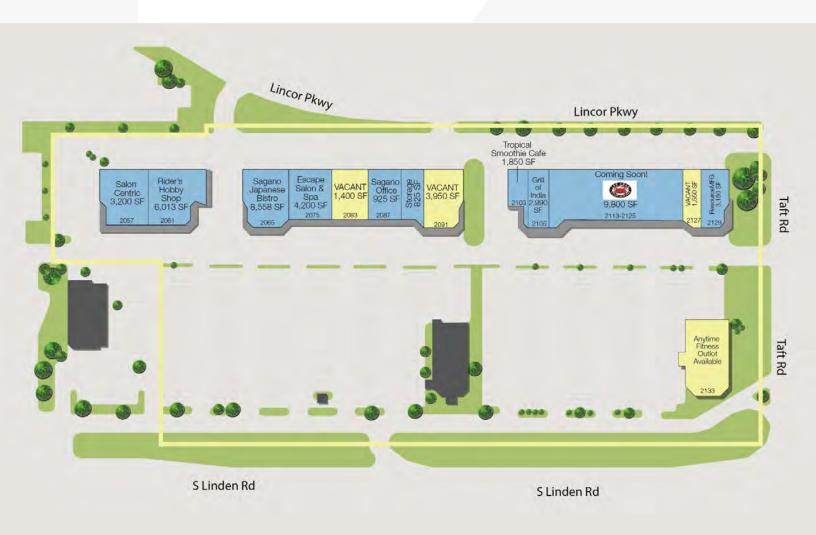




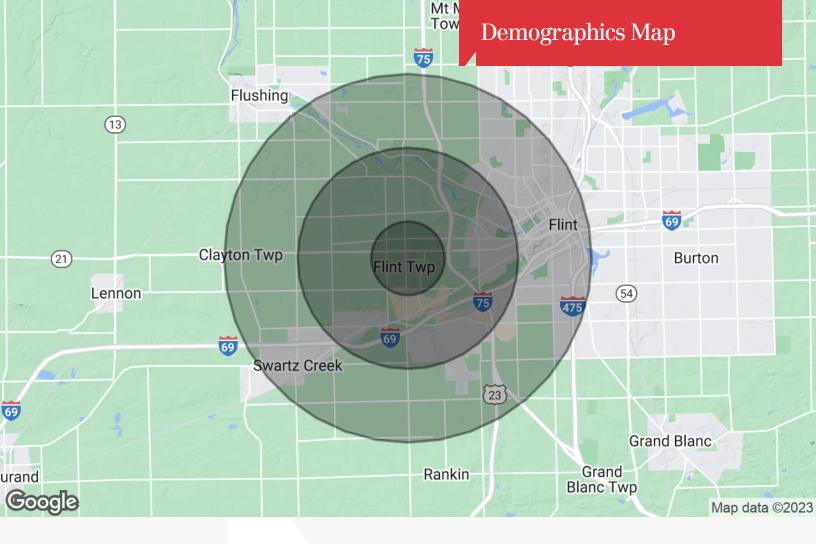


28400 Northwestern Hwy Fourth Floor Southfield, MI 48034 248 353 0500 tel naifarbman.com

Site Plan







Population	1 Mile	3 Miles	5 Miles	
TOTAL POPULATION	3,465	34,911	104,489	
MEDIAN AGE	43.4	38.5	36.6	
MEDIAN AGE (MALE)	37.3	35.0	34.4	
MEDIAN AGE (FEMALE)	47.2	42.4	38.8	
Households & Income	1 Mile	3 Miles	5 Miles	
TOTAL HOUSEHOLDS	1,595	14,730	41,953	
# OF PERSONS PER HH	2.2	2.4	2.5	
AVERAGE HH INCOME	\$47,712	\$55,069	\$51,501	
AVERAGE HOUSE VALUE	\$148,327	\$127,887	\$106,901	
Race	1 Mile	3 Miles	5 Miles	
% WHITE	82.7%	70.6%	62.0%	
% BLACK	11.8%	24.8%	35.1%	
% ASIAN	4.0%	3.1%	1.7%	
% HAWAIIAN	0.0%	0.0%	0.0%	
	2.20/	2 12/	. = 0 /	
% INDIAN	0.9%	0.4%	0.5%	
% INDIAN % OTHER	0.5%	0.4% 1.0%	0.5%	

^{*} Demographic data derived from 2020 ACS - US Census

