

# One Story Multi-Tenant Retail Building

10,200 SF • 3 Units 320 East 204th Street • Bronx • NY Offered at \$6,000,000



# **Property Summary**

320 East 204th Street, Bronx, NY 10467



## Location Overview

Located in the Norwood neighborhood of the Bronx between Hull Ave & Perry Ave near the Norwood -205th St subway station.

Nearest Transit: D train at Norwood - 205th St and the BX34, BX28, BX38, & BX16 bus lines.

Nearby tenants include Dunkin', McDonald's, Foodtown, Crunch Fitness, Capital One Bank, Subway, Chase Bank, Family Dollar, Domino's Pizza, Popeyes, Metro by T-Mobile, Texas Chicken & Burgers, and more!

## Main Highlights

- One story building
- 3 fully occupied commercial units
- Ground floor retail + cellar
- Desired neighborhood with a busy traffic corridor



**10,200 SF** Total Building Size



5,150 SF Lot Size







# **Financial Summary**

320 East 204th Street, Bronx, NY 10467

### **Income Statement Summary**

#### **Current Rent Roll Breakdown**

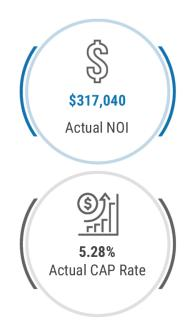
		Lease	e Term		Actual Base Rent	
Unit #	Sq Ft	From Date	To Date	Per Mo.	Per Yr.	Per SF
Ridgewood Savings Bank	2,561	11/20/2020	07/24/2030	\$13,445	\$161,340	\$63
204th Medical LLC	2,400	01/01/2025	01/01/2030	\$12,000	\$144,000	\$60
Talukta Corp	5,000	01/01/2024	12/31/2029	\$7,000	\$84,000	\$17
Totals	9,961			\$32,445	\$389,340	\$39

#### **Actual Revenues:**

Total Revenue	\$389,340.00
Actual Base Rent	\$389,340.00

#### **Operating Expenses**

Total Expenses	\$72,300.00
Repairs & Maintenance	\$5,000.00
Management	\$6,000.00
Real Estate Taxes	\$50,000.00
Electrics	\$5,000.00
Insurance	\$6,300.00



Purchase Price

\$6,000,000

FOR SALE • 3 Units • 10,200 SF • Offered at

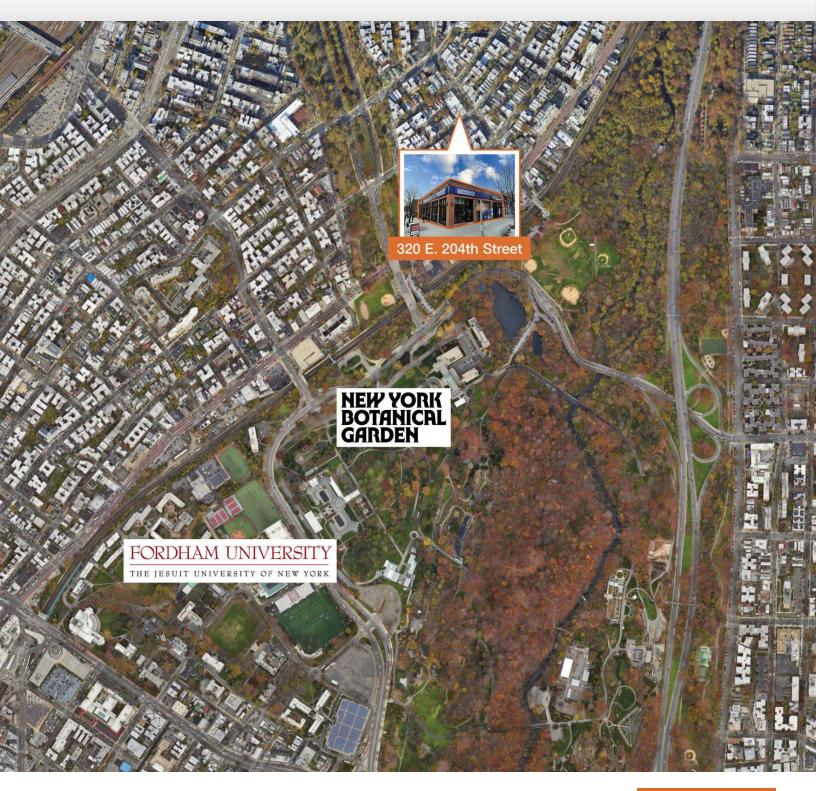


Broker is relying on Landlord or other Landlord-supplied sources for the accuracy of said information and has no knowledge of the accuracy of it. Broker makes no representation and/or warranty, expressed or implied, as to the accuracy of such information.



# Location Map

320 East 204th Street, Bronx, NY 10467



FOR SALE • 3 Units • 10,200 SF • Offered at

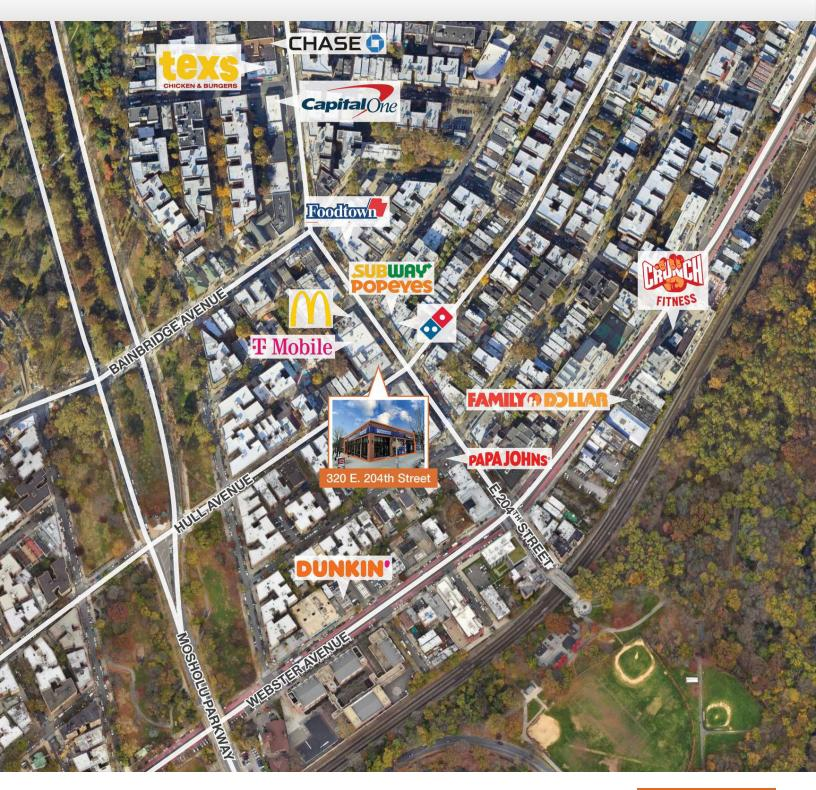


Broker is relying on Landlord or other Landlord-supplied sources for the accuracy of said information and has no knowledge of the accuracy of it. Broker makes no representation and/or warranty, expressed or implied, as to the accuracy of such information.



# **Retailer Map**

320 East 204th Street, Bronx, NY 10467



FOR SALE • 3 Units • 10,200 SF • Offered at



Broker is relying on Landlord or other Landlord-supplied sources for the accuracy of said information and has no knowledge of the accuracy of it. Broker makes no representation and/or warranty, expressed or implied, as to the accuracy of such information.



# Area Demographics

320 East 204th Street, Bronx, NY 10467

2nd St KINGSBRIDGE White Plair SPUYTEN Coulden ALo NORWOOD DUYVIL WILLIAMSBRIDGE -school Conco ... EAST BRONX 87 1 Ave INWOOD HIROMS QUAN 95 Laconia Allerton Ave 9 Bronx Eastchester Rd æ RT GEORGE - University Aug MORRIS HEIGHTS (5) E 187th St E Fordham Rd Riv PKWY Pelham Pkwy N PELHAM outhern Blvd Neill Ave PARKWAY Bronx Rip Bronxdale MORRIS PARK WEST BRONX Map data ©2025 Google

POPULATION	0.25 MILES	0.5 MILES	1 MILE
Total Population	12,393	42,441	145,337
Average Age	33.6	33.7	34.4
Average Age (Male)	33.5	33.1	33.2
Average Age (Female)	35.0	34.2	35.0
HOUSEHOLDS & INCOME	0.25 MILES	0.5 MILES	1 MILE
HOUSEHOLDS & INCOME Total Households	<b>0.25 MILES</b> 4,790	0.5 MILES	<b>1 MILE</b> 55,310
Total Households	4,790	16,884	55,310



145,337 People within 1 Mile



\$52,172 Avg Household Income

FOR SALE • 3 Units • 10,200 SF • Offered at



Broker is relying on Landlord or other Landlord-supplied sources for the accuracy of said information and has no knowledge of the accuracy of it. Broker makes no representation and/or warranty, expressed or implied, as to the accuracy of such information.





# TriStateCR.com

# 10,200 SF | 320 E 204th St One Story Multi-Tenant Retail Building for Sale

3 Units • 10,200 SF • Offered at\$6,000,000320 East 204th Street • Bronx • NY