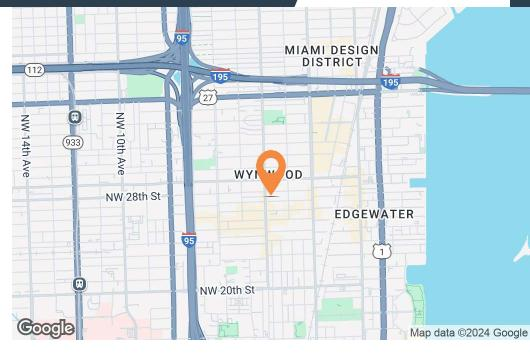
HOTEL/MIXED USE DEVELOPMENT | WYNWOOD The Nomad 329 units R House Wynwood SUBJECT Wynwood Block



EXECUTIVE SUMMARY LAND FOR SALE





SALE PRICEContact Broker

LOT SIZE 5,600 SF

ZONING T5-O

PROPERTY OVERVIEW

Introducing a prime investment opportunity located at 175 Northwest 27th Street in vibrant Miami, FL. This property, zoned T5-O, offers developers the potential to create dynamic residential, commercial, or hospitality-driven projects, with the current allowance for up to 8 stories (with bonuses). Boasting versatile uses including hotel, residential, restaurant, and office spaces, this site presents numerous possibilities for tenant/lease opportunities. It also offers the potential for lucrative land assemblage to accommodate a 120-key hotel, solidified by an LOI with Krymwood Hotel. Take advantage of Miami 21 parking reductions and corporate guarantee for the development's success. This is an exceptional opportunity for forward-thinking investors seeking diverse and promising development potential.

PROPERTY HIGHLIGHTS


- Miami 21 for up tp 30% parking reduction for properties located within a 1/2 mile of a TOD or 1/4 mile of a transit corridor
- The site provides developers with the potential to develop residential, commercial, or hospitality driven projects
- Currently, the site allows for the development of up to 8 stories (with bonuses)
- Uses may include hotel, residential, restaurant, or office




PROPERTY PHOTOS LAND FOR SALE









1 BIRD'S-EYE VIEW



OKEY MAP



2 EAST VIEW - 28TH ST



4 SOUTH VIEW - 27TH ST



3 NORTH VIEW - 28TH ST



5 WEST VIEW - 2ND AVE



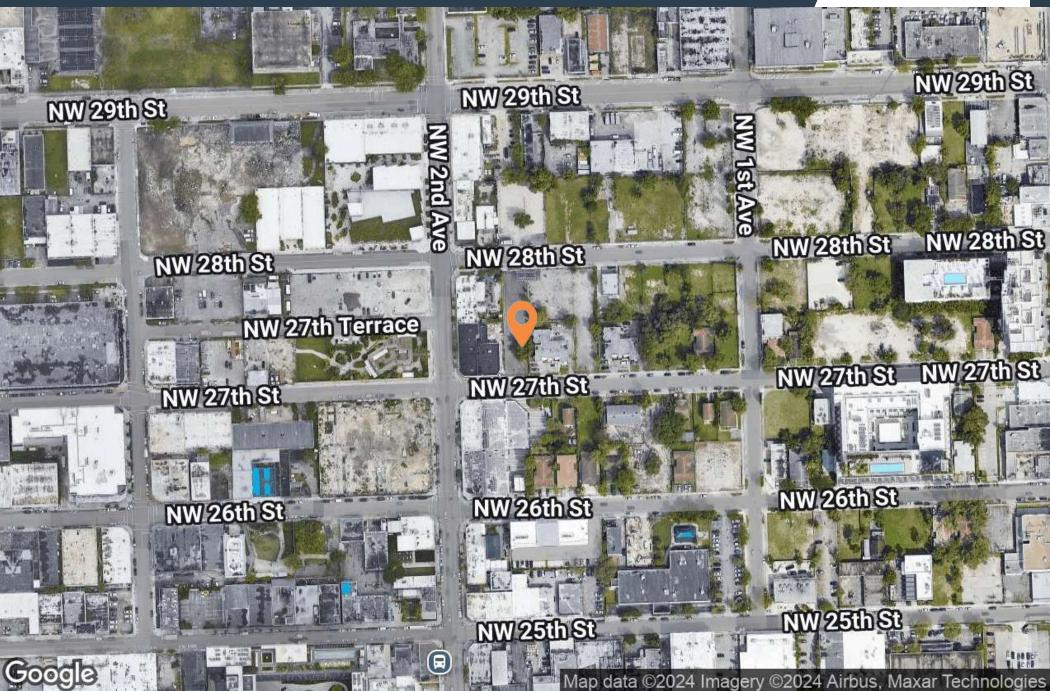
HOTEL RENDER LAND FOR SALE






LOCATION MAP

LAND FOR SALE











PROPERTY PHOTOS LAND FOR SALE





NORTH VIEW LAND FOR SALE





SOUTH VIEW LAND FOR SALE





LAND FOR SALE

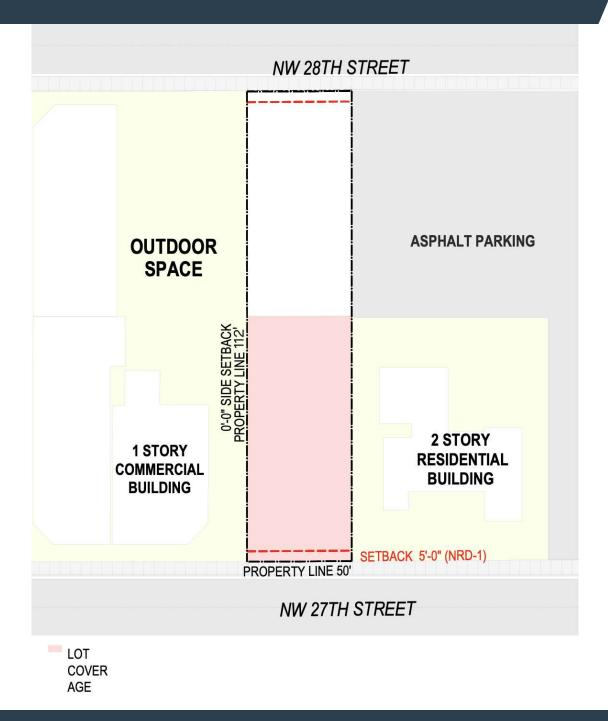


EAST VIEW LAND FOR SALE











SENTAL Iconiq Capital 175 Units



SOCIETY PMG 326 Units



MOHAWK Rilea Group 225 vUnits



THE RIDER Rilea Group 131 Units



WYNWOOD 25 Related + East End 289 Units



ALCHEMY WYNWOOD Alchemy/ABR 186 Units



STRATA Rockpoint 257 Units



ARTEM WYNWOOD Lennar Multifamily 189 Units



W HOUSE Related 248 Units



PRH N MIAMI Related 317 Units



DIESEL Bel Invest 143 Condos



WYND 27&38 BlockCapital/Kushner 152 Units



WYNWOOD PLAZA L&L & Oak Row 509 Units



THE COLLECTIVE
Gamma Real Estate
180 Units



FB WYNWOOD
Fisher Brothers
308 Units



WYNWOOD HOUSE Lineaire/Black Salmon 224 Units



URBY Urby, Brookfield, Clearline 289 Units



FIFIELD WYNWOOD Fifield 210 Units



THE DORSEY Related 306 Units



LIVWRK LIVWRK Brooklyn 236 Units



WYNWOOD QUARTERS
Related
200 Units



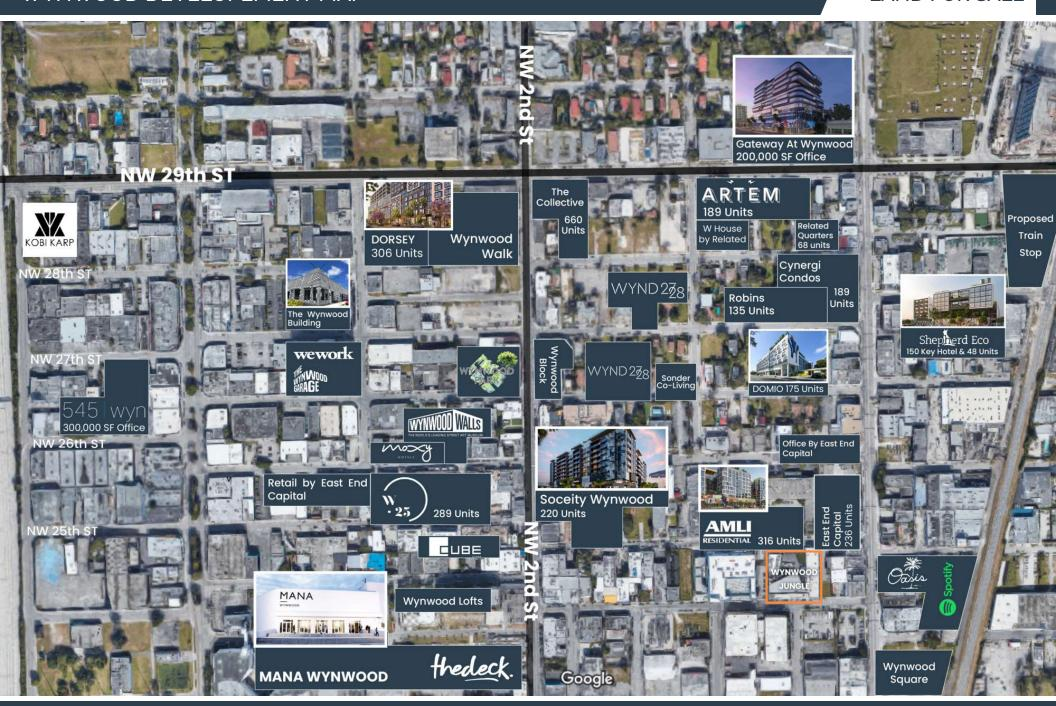
NOMAD RESIDENCES Related, LNDMRK 329 Units



200 N MIAMI AVE Clearline 300 Units



AMLI WYNWOOD AMLI 316 Units





THE CAMPUS ON 5TH
Big Move Properties
35,000 SF



CORE WYNWOOD Goldman Properties 115,000 SF



545 WYN Sterling Bay 300,000 SF



TRACKSIDE
Big Move Properties
50,000 SF



LYNQ WYNWOOD Tricap 331,000 SF



THE OASIS Oak Row 20,000 SF



THE 1900 Big Move Properties 60,000 SF



WYNWOOD PLAZA L&L & Oak Row 212,962 SF



WYNWD 27 7 28 BlockCapital/Kushner 46,678 SF



2920 NW 5 AVENUEBig Move Properties
23,000 SF



WYNWOOD BUILDING Goldman Properties 45,000 SF



THE ANNEX Brick & Timber 60,000 SF



THE 2900 WYNWOOD Big Move Properties 212,962 SF



CUBE WYNWD LNDMRK & Tricera 80.000 SF



THE PRINT SHOP Link & Jameson 17,000 SF



GATEWAY AT WYNWOOD
R&B
45,000 SF

















LAND FOR SALE



















POPULATION	0.3 MILES	0.5 MILES	1 MILE
Total Population	842	6,661	39,037
Average Age	40	38	38
Average Age (Male)	39	37	38
Average Age (Female)	40	38	38
HOUSEHOLDS & INCOME	0.3 MILES	0.5 MILES	1 MILE
Total Households	349	3,209	18,693
# of Persons per HH	2.4	2.1	2.1
Average HH Income	\$60,715	\$81,353	\$93,214
Average House Value	\$680,670	\$665,344	\$598,558
ETHNICITY (%)	0.3 MILES	0.5 MILES	1 MILE
Hispanic	66.0%	61.3%	56.0%
RACE	0.3 MILES	0.5 MILES	1 MILE
Total Population - White	230	2,273	13,694
Total Population - Black	152	931	6,451
Total Population - Asian	0	110	841
	9	110	- 1-
Total Population - Hawaiian	1	4	13
Total Population - Hawaiian Total Population - American Indian			
<u> </u>	1	4	13

LIBERTY CITY 944 NE 2nd Ave N Miami Ave Biscayne Blvd NW 46th St MIAMI DESIGN DISTRICT (112) 195 (933) WYNWOOD NW 28th St EDGEWATER NW 20th St NE 2nd Ave NE 15th St TOWN SQUARE MacArthur Csu • OVERTOWN Biscayne By Map data ©2024 Google SPRING GARDEN 0 NW 6th St Coople



Demographics data derived from AlphaMap

CONFIDENTIALITY & DISCLAIMER

All materials and information received or derived from FA Commercial Advisors, LLC its directors, officers, agents, advisors, affiliates and/ or any third party sources are provided without representation or warranty as to completeness, veracity, or accuracy, condition of the property, compliance or lack of compliance with applicable governmental requirements, developability or suitability, financial performance of the property, projected financial performance of the property for any party's intended use or any and all other matters.

Neither FA Commercial Advisors, LLC its directors, officers, agents, advisors, or affiliates makes any representation or warranty, express or implied, as to accuracy or completeness of any materials or information provided, derived, or received. Materials and information from any source, whether written or verbal, that may be furnished for review are not a substitute for a party's active conduct of its own due diligence to determine these and other matters of significance to such party. FA Commercial Advisors, LLC will not investigate or verify any such matters or conduct due diligence for a party unless otherwise agreed in writing.

EACH PARTY SHALL CONDUCT ITS OWN INDEPENDENT INVESTIGATION AND DUE DILIGENCE. Any party contemplating or under contract or in escrow for a transaction is urged to verify all information and to conduct their own inspections and investigations including through appropriate third party independent professionals selected by such party. All financial data should be verified by the party including obtaining and reading applicable documents and reports and consulting appropriate independent professionals. FA Commercial Advisors, LLC makes no warranties and/or representations regarding the veracity, completeness, or relevance of any financial data or assumptions. FA Commercial Advisors, LLC does not serve as a financial advisor to any party regarding any proposed transaction. All data and assumptions regarding financial performance, including that used for financial modeling purposes, may differ from actual data or performance. Any estimates of market rents and/or projected rents that may be provided to a party do not necessarily mean that rents can be established at or increased to that level. Parties must evaluate any applicable contractual and governmental limitations as well as market conditions, vacancy factors and other issues in order to determine rents from or for the property.

Legal questions should be discussed by the party with an attorney. Tax questions should be discussed by the party with a certified public accountant or tax attorney. Title questions should be discussed by the party with a title officer or attorney. Questions regarding the condition of the property and whether the property complies with applicable governmental requirements should be discussed by the party with appropriate engineers, architects, contractors, other consultants, and governmental agencies. All properties and services are marketed by FA Commercial Advisors, LLC in compliance with all applicable fair housing and equal opportunity laws.



786.262.9966



info@facommercial.com





