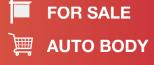
## **1305 COOPER STREET**

Deptford, Gloucester County, NJ 08096





1,200+/- SF





#### PROPERTY DESCRIPTION

- · Located at high traffic triangular corner in front of a Heritage's Dairy Store
- · 25,700 vehicles per day pass through triangle
- Reception area 14'x15'
- Private office 7'x7'
- Shop area 30'x31'
- Shop area ceiling 12'
- Two 10'x10' bay doors
- 3 phase electric and gas heat
- Water & sewer at site
- · Zoned R10A Medium Density Residential
- Block 577/Lot 36
- Real Estate Taxes: \$10,256 (2023)

#### **OFFERING SUMMARY**

Sale Price:		\$395,000	NEGOTIABLE
Lot Size:			0.58+/- Acres
Building Size:			1,200+/- SF
DEMOGRAPHICS	1 MILE	3 MILES	5 MILES
Total Households	<b>1 MILE</b> 3,017	<b>3 MILES</b> 28,753	<b>5 MILES</b> 80,437

### FOR MORE INFORMATION

Roy Kardon, SIOR



(([)) 856.724.4265



roy.kardon@naimertz.com

NAI MERTZ DISCLAIMER: NO WARRANTY OR REPRESENTATION, EXPRESS OR IMPLIED, IS MADE AS TO THE ACCURACY OF THE INFORMATION CONTAINED HEREIN, AND THE SAME IS SUBMITTED SUBJECT TO ERRORS, OMISSIONS, CHANGE OF PRICE, RENTAL OR OTHER CONDITIONS, PRIOR SALE, LEASE OR FINANCING, OR WITHDRAWAL WITHOUT NOTICE, AND OF ANY SPECIAL LISTING CONDITIONS IMPOSED BY OUR PRINCIPALS NO WARRANTIES OR REPRESENTATIONS ARE MADE AS TO THE CONDITION OF THE PROPERTY OR ANY HAZARDS CONTAINED THEREIN ARE ANY TO BE IMPLIED. OUTLINES ARE APPROXIMATE AND SHOWN ONLY TO IDENTIFY THE PARCEL IN CONSIDERATION.









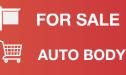


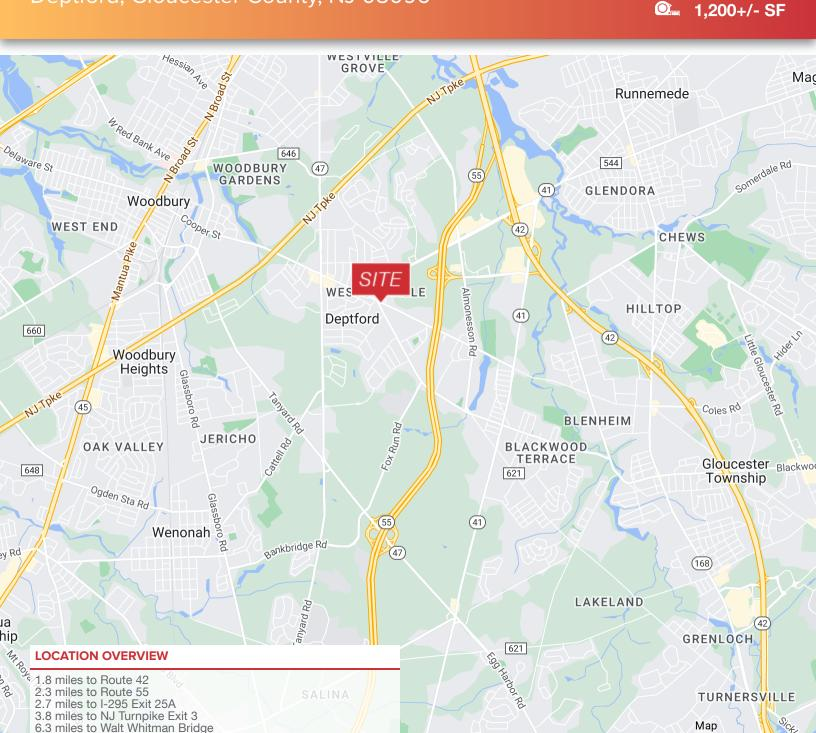




## **1305 COOPER STREET**

Deptford, Gloucester County, NJ 08096





(47)

### FOR MORE INFORMATION

Roy Kardon, SIOR



Google

ıa

(□) 856.724.4265



roy.kardon@naimertz.com

SEWELL

NAI MERTZ DISCLAIMER: NO WARRANTY OR REPRESENTATION, EXPRESS OR IMPLIED, IS MADE AS TO THE ACCURACY OF THE INFORMATION CONTAINED HEREIN, AND THE SAME IS SUBMITTED SUBJECT TO ERRORS, OMISSIONS, CHANGE OF PRICE, RENTAL OR OTHER CONDITIONS, PRIOR SALE, LEASE OR FINANCING, OR WITHDRAWAL WITHOUT NOTICE, AND OF ANY SPECIAL LISTING CONDITIONS IMPOSED BY OUR PRINCIPALS NO WARRANTIES OR REPRESENTATIONS ARE MADE AS TO THE CONDITION OF THE PROPERTY OR ANY HAZARDS CONTAINED THEREIN ARE ANY TO BE IMPLIED. OUTLINES ARE APPROXIMATE AND SHOWN ONLY TO IDENTIFY THE PARCEL IN CONSIDERATION.

# **N**AIMertz

data

©2024

Google











