Montgomery Rail Center

Aucutt & Knell, Montgomery, IL 60538





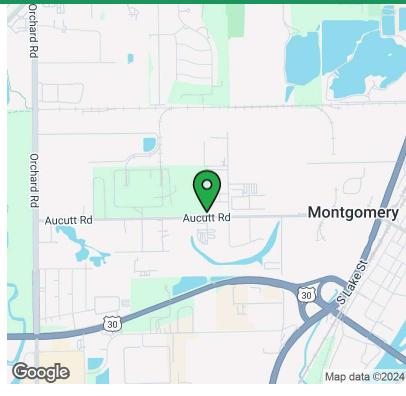
43.344 Acres of Industrial Land with Rail Service.

Location Description

Located on the north side of Aucutt Rd. between Orchard Rd. & Route 31. Access via Aucutt Rd and Commerce Dr. Site is located 4 1/2 miles south of I-88. Approximately 32,100 VPD on Route 30 & 16,800 VPD on Route 31.

Property Highlights

- Includes 43 + Acres usable with offsite detention
- · Located in Orchard TIF District 2
- BNSF rail service spur available
- · Annexed and zoned in the village of Montgomery
- Nearby neighbors include General Mills, United Facilities, Old Dominion, NexeoPlastics, and United Sugar Corporation
- Drone Video: https://tinyurl.com/y8prm8nb



Offering Summary

Sale Price:	\$5.50 / SF
Total Acreage:	43.344 Acres
Lot 1:	15.952 Acres
Lot 3:	10.991 Acres
Lot 5:	16.401 Acres

Demographics	1 Mile	3 Miles	5 Miles
Total Households	1,254	28,712	68,677
Total Population	3,297	84,660	206,148
Average HH Income	\$108,248	\$88,078	\$85,290

Brian Dolan

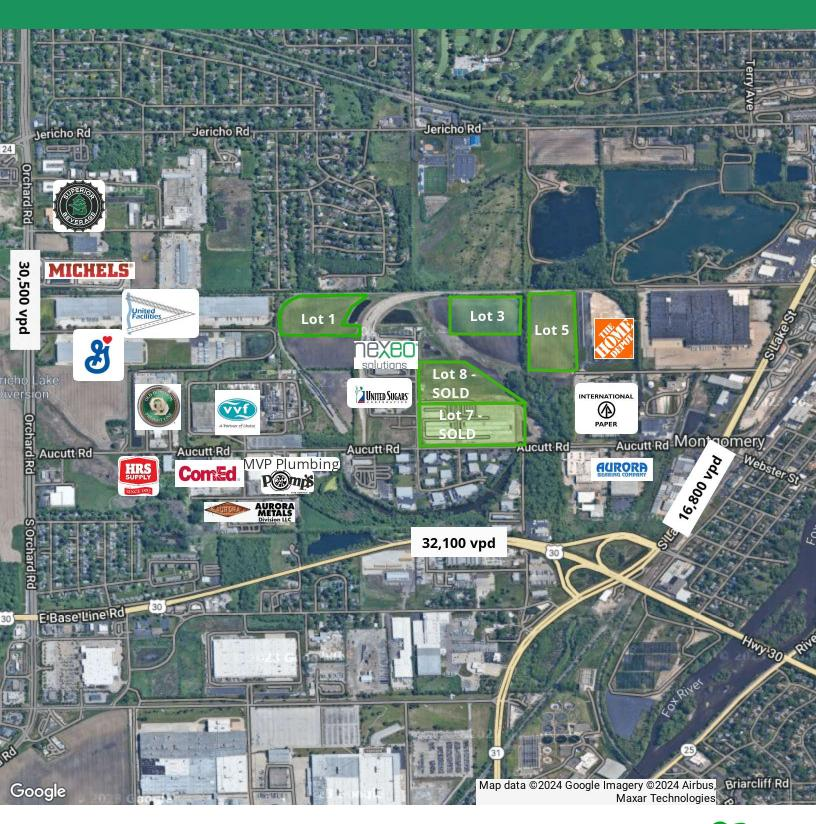
630.774.8524

bdolan@dolanmurphy.com



Montgomery Rail Center

Aucutt & Knell , Montgomery, IL 60538



Brian Dolan

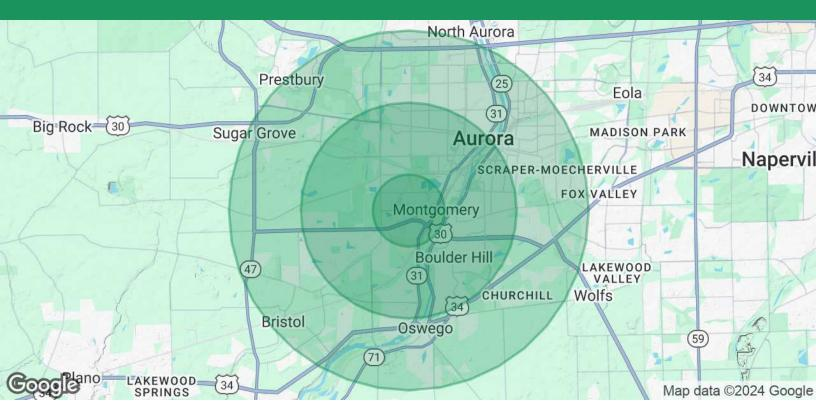
630.774.8524

bdolan@dolanmurphy.com



Montgomery Rail Center

Aucutt & Knell , Montgomery, IL 60538



1 Mile	3 Miles	5 Miles
3,297	84,660	206,148
38.3	34.5	33.7
30.9	32.9	33.1
44.2	35.8	35.1
1 Mile	3 Miles	5 Miles
1,254	28,712	68,677
2.6	2.9	3.0
\$108,248	\$88,078	\$85,290
\$208,300	\$192,806	\$190,841
	3,297 38.3 30.9 44.2 1 Mile 1,254 2.6 \$108,248	3,297 84,660 38.3 34.5 30.9 32.9 44.2 35.8 1 Mile 3 Miles 1,254 28,712 2.6 2.9 \$108,248 \$88,078

2020 American Community Survey (ACS)

Brian Dolan

630.774.8524

bdolan@dolanmurphy.com

