




20117 WEST CATAWBA AVE CORNELIUS, NC 28031 704.929.7941 LAKENORMANREALTY.COM

FORMER BURGER KING RESTAURANT, CURRENTLY VACANT

120 EAST KAPP STREET, DOBSON, NC 27017



FOR MORE INFORMATION

DOUG SUTHERLAND





120 EAST KAPP STREET, DOBSON, NC 27017

PROPERTY DETAILS | 2

Sale Price	\$750,000
LOCATION INFORMATION	
Building Name	former Burger King restaurant, currently vacant
Street Address	120 East Kapp Street
City, State, Zip	Dobson, NC 27017
County	Surry
Cross-Streets	Main St
Signal Intersection	Yes
BUILDING INFORMATION	
Building Size	2,888 SF
Occupancy %	0.0%
Number of Floors	1
Year Built	1997
Gross Leasable Area	2,888 SF
Condition	Good
Free Standing	Yes
Floor Coverings	Tile

PROPERTY INFORMATION

Property Type	Retail
Property Subtype	Restaurant
Zoning	B1
Lot Size	1 Acres
APN#	4996-06-27-9589
Lot Frontage	110 ft
Lot Depth	297 ft
Corner Property	Yes
Power	Yes

PARKING & TRANSPORTATION

Parking Type	Surface
Number of Parking Spaces	31

UTILITIES & AMENITIES

Central HVAC	Yes
Restrooms	1



120 EAST KAPP STREET, DOBSON, NC 27017

PROPERTY DESCRIPTION | 3





PROPERTY DESCRIPTION

For Sale. Call Listing Agent.

LOCATION DESCRIPTION

Located in Downtown Dobson, NC. At corner of Main St and E Kapp St intersection (stop light). Former Burger King. Next to municipal offices, Walgreens.

SITE DESCRIPTION

Downtown corner. Near municipal offices and retail. Former restaurant with drive-thru. See attached photos.

EXTERIOR DESCRIPTION

Brick facing. 33 parking spaces includes 2 handicap spaces.

INTERIOR DESCRIPTION

Traditional QSR format. Interior dining area. Extensive kitchen area, with walk-in coolers. Plus exterior seating.



120 EAST KAPP STREET, DOBSON, NC 27017

ADDITIONAL PHOTOS | 4

















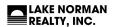








20117 WEST CATAWBA AVE , CORNELIUS, NC 28031 | 704.929.7941 | LAKENORMANREALTY.COM





120 EAST KAPP STREET, DOBSON, NC 27017

RETAILER MAP | 5

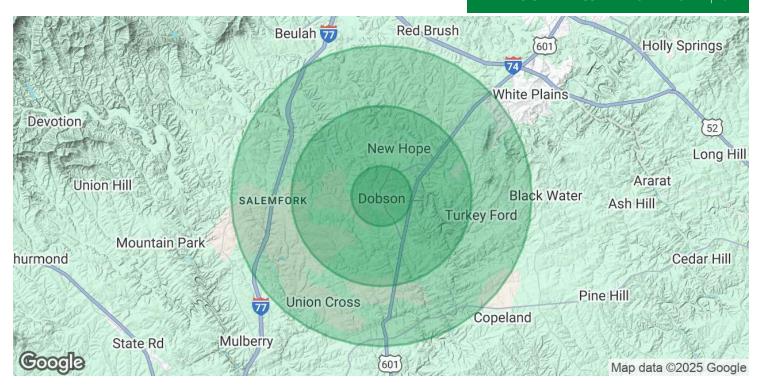


20117 WEST CATAWBA AVE , CORNELIUS, NC 28031 | 704.929.7941 | LAKENORMANREALTY.COM



120 EAST KAPP STREET, DOBSON, NC 27017

DEMOGRAPHICS MAP & REPORT | 6



POPULATION	1 MILE	3 MILES	5 MILES
Total Population	607	4,472	9,704
Average Age	38.2	39.2	41.4
Average Age (Male)	35.8	38.5	41.0
Average Age (Female)	39.0	39.4	41.7
HOUSEHOLDS & INCOME	1 MILE	3 MILES	5 MILES
TIOO3LITOLD3 & TIVCOWIL	I WILL	3 WILLS	3 WILLS
Total Households	263	1,853	4,229
# of Persons per HH	2.3	2.4	2.3
Average HH Income	\$49,801	\$57,094	\$54,544
Average House Value	\$121,741	\$126,866	\$130,547

2020 American Community Survey (ACS)