

Newly Developed Parking/Storage For Lease

3,000 SF

1395 Bristow St · Bronx · NY

For Pricing

Call: 718-437-6100



Property Summary

1395 Bristow St, Bronx, NY 10459



Location Overview

Located in the Crotona neighborhood of The Bronx between E 170th St & Jennings St near the Freeman St subway station.

Nearest Transit: 2, & 5 trains at Freeman St and the Bx21, Bx17, Bx11, Bx19, & Bx35 bus lines.

Nearby tenants include Dollar General, Food Universe Marketplace, The Salvation Army, Metro by T-Mobile, Bronx Music Heritage Center, Childrens Aid College Prep Charter School Elementary School, PostNet, P.S. X721 - Stephen McSweeney School, Libreria Poder y Sabiduría, Golden Krust Caribbean Restaurant, Family Dollar, Mohadd Auto Trading, Casa Boricua Senior Center, and more!

Main Highlights

- ▶ New development
- ▶ 12' ceiling
- Drive in dock





5,530 SF Lot Size



R7-1 Zoning


FOR LEASE • 3,000 SF • For Pricing

Call: 718-437-6100



Additional Photos

1395 Bristow St, Bronx, NY 10459





FOR LEASE • 3,000 SF • For Pricing

Call: 718-437-6100

Shlomi Bagdadi 718.437.6100 sb@tristatecr.com

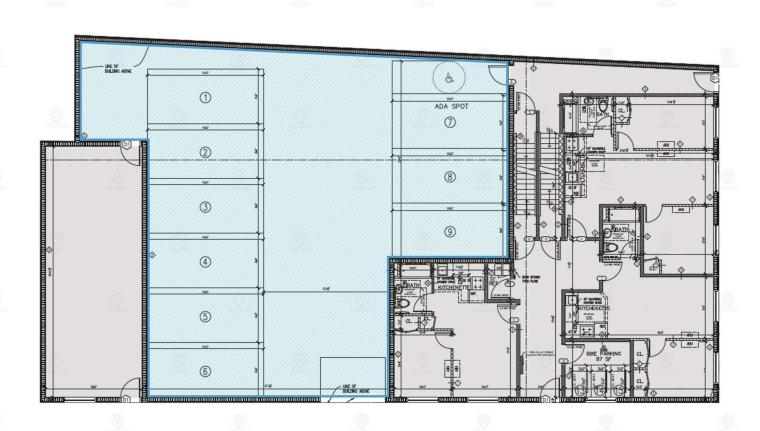
Zack Setton
718.437.6100 x113
Zack.S@TriStateCR.com

Broker is relying on Landlord or other Landlord-supplied sources for the accuracy of said information and has no knowledge of the accuracy of it. Broker makes no representation and/or warranty, expressed or implied, as to the accuracy of such information.



Floor Plans

1395 Bristow St, Bronx, NY 10459



1395 BRISTOW STREET

PARKING/STORAGE TOTAL AVAILABLE SPACE: 3,000 SF

ALL SQUARE FOOTAGE ARE APPROXIMATE.

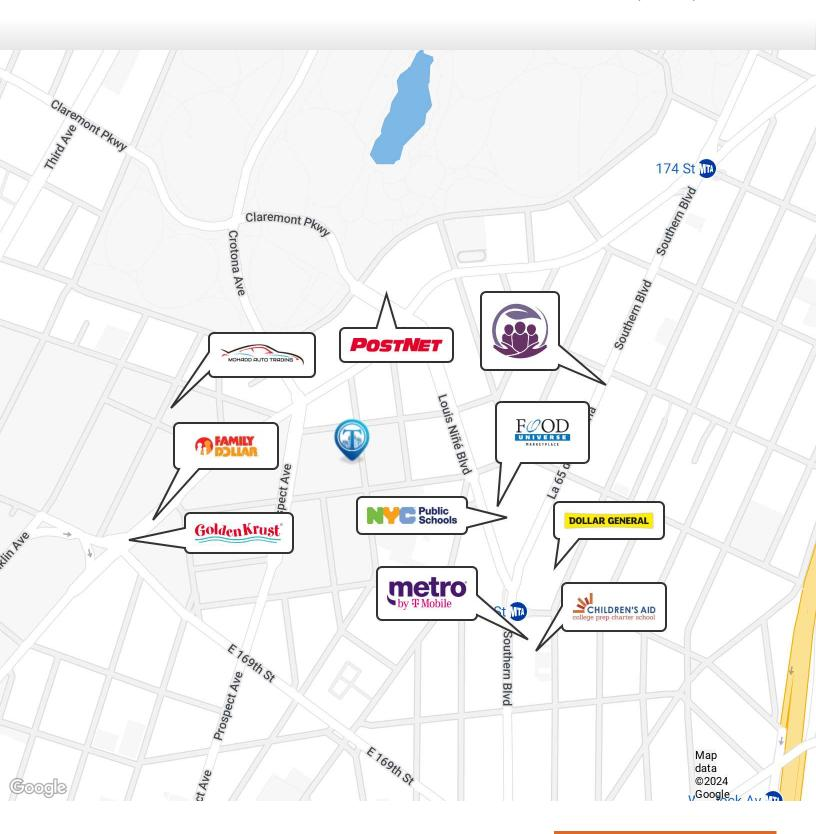
FOR LEASE • 3,000 SF • For Pricing

Call: 718-437-6100



Retailer Map

1395 Bristow St, Bronx, NY 10459



FOR LEASE • 3,000 SF • For Pricing

Call: 718-437-6100

Shlomi Bagdadi 718.437.6100 sb@tristatecr.com

Zack Setton

718.437.6100 x113

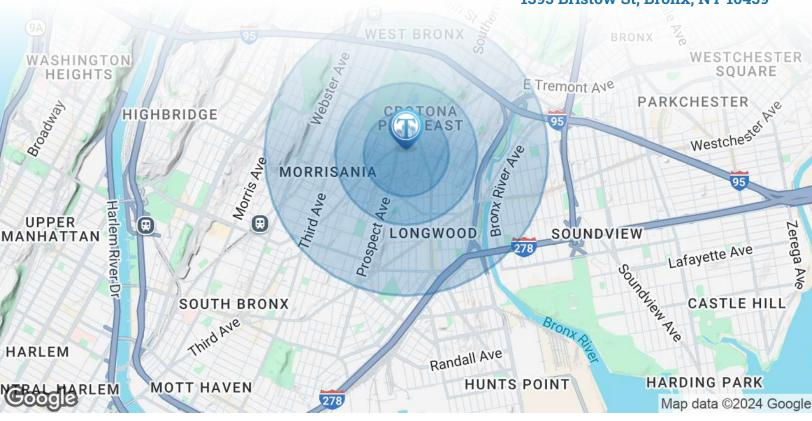
Zack.S@TriStateCR.com

Broker is relying on Landlord or other Landlord-supplied sources for the accuracy of said information and has no knowledge of the accuracy of it. Broker makes no representation and/or warranty, expressed or implied, as to the accuracy of such information.



Area Demographics

1395 Bristow St, Bronx, NY 10459



POPULATION	0.3 MILES	0.5 MILES	1 MILE
Total Population	14,185	40,562	168,417
Average Age	36	36	36
Average Age (Male)	36	35	35
Average Age (Female)	37	37	37
HOUSEHOLDS & INCOME	0.3 MILES	0.5 MILES	1 MILE
HOUSEHOLDS & INCOME Total Households	0.3 MILES 5,014	0.5 MILES 14,062	1 MILE 57,837
Total Households	5,014	14,062	57,837
Total Households # of Persons per HH	5,014	14,062	57,837 2.9



168,417 People within 1 Mile



\$51,946 Avg Household Income

FOR LEASE • 3,000 SF • For Pricing

Call: 718-437-6100

Shlomi Bagdadi 718.437.6100 sb@tristatecr.com

Zack Setton

718.437.6100 x113

Zack.S@TriStateCR.com

Broker is relying on Landlord or other Landlord-supplied sources for the accuracy of said information and has no knowledge of the accuracy of it. Broker makes no representation and/or warranty, expressed or implied, as to the accuracy of such information.





TriStateCR.com

3,000 SF | 1395 Bristow Street Newly Developed Parking/Storage For Lease

3,000 SF • For Pricing Call: 718-437-6100

1395 Bristow St • Bronx • NY



718.437.6100 sb@tristatecr.com

Zack Setton

718.437.6100 x113Zack.S@TriStateCR.com

