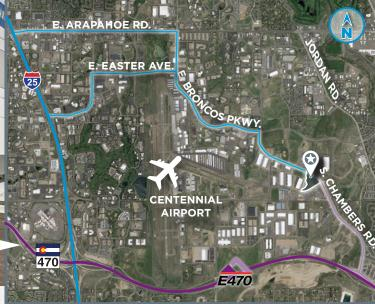
FULLY DELIVERED AWAITING TENANTS!



GREAT INTERSTATE ACCESS!



8039 S. Chambers Rd. & 14707 E. Otero Ave. Englewood, CO



2 BUILDING, **± 194,575 SF** NEW CONSTRUCTION DEVELOPMENT CLASS A INDUSTRIAL

LAST MILE LOGISTICS IN DENVER SOUTH



Superior visibility & signage from corner lot



Convenient access to Arapahoe Rd., I-25, E-470 & Parker Rd.



Abundant Neighborhood Amenities



Less than 2-Miles to Centennial Airport



Central Southeast Location



Multiple access points via
Chambers Rd. & Otero Ave.











PROPERTY INFORMATION & LOCATION

Total Project Size 194,575 SF

Site Size 14.78 Acres

Clear Height Building 1: 32'
Building 2: 28'

Loading Dock High & Drive-In

Sprinkler ESFR

Building 1: 52'x55' (60' speed bay) Column Spacing Building 2: 52'x50' (60' speed bay)

Building 1: 1,400 amps remaining, 480/277V, 3PH, 4W

City Englewood

County Arapahoe

Zoning MU

Mill Levy 107.631

Parking Ratio Building 1: 1.29/1,000 Building 2: 1.45/1,000

Trailer Parking 16 Spaces

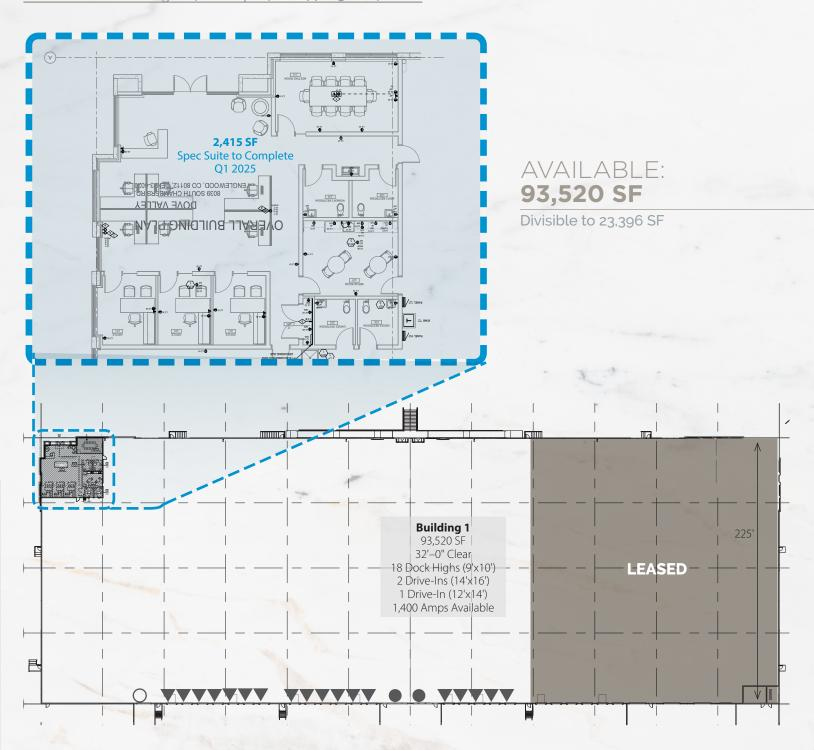
Connectivity Fiber Ready



PROJECT HIGHLIGHTS

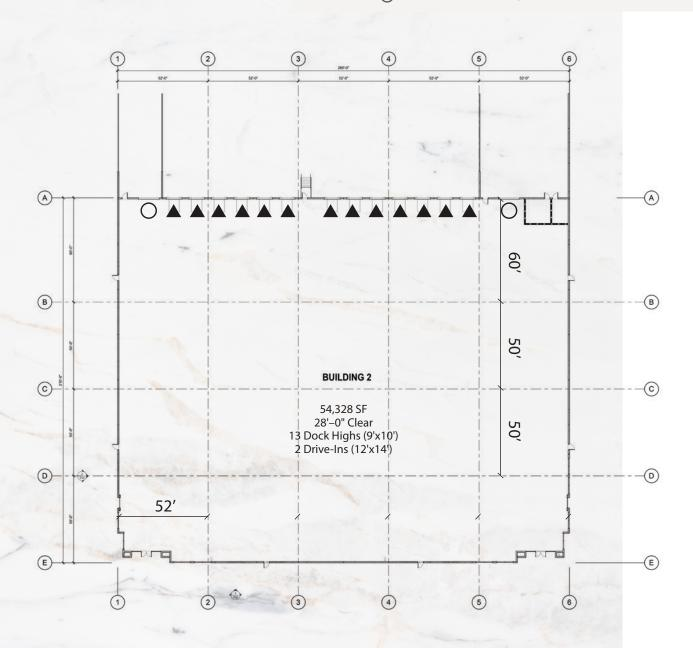
BUILDING ONE | 8039 S. Chambers Rd., Englewood, CO 80112

- · 140,247 SF
- · 32'-0" Clear
- Parking Ratio: 1.29/1,000
- Trailer Parking: 16 Spots
- Power Remaining: 1,400 Amps 480/277V, 3PH, 4W
- ▼ 18 Dock Highs (9'x10')
- 2 Drive-Ins (14'x16')
- O 1 Drive-In (12'x14')



BUILDING **TWO** 14707 E. Otero Ave. Englewood, CO 80112

- · 54,328 SF
- Minimum Divisibility: 21,704 SF
- 28'-0" Clear
- Parking Ratio: 1.45/1,000
- Power: 1,000 amps 480/277V, 3PH, 4W
- T 13 Dock Highs (9'x10')
- O 2 Drive-Ins (12'x14')



WHY ARAPAHOE COUNTY?

- Colorado's first county & Colorado's fastest growing county with approximately 671,000 residents today.
- By 2030, Arapahoe County is expected to become the largest Denver Metro county with more than 800,000 residents

2023 LABOR DEMOGRAPHICS

15 Minute Drive Time



POPULATION

482,345

GROWTH SINCE 2010

25.4%

HOUSEHOLD

183,772

GROWTH SINCE 2010

24.1%

3\ LUU

MEDIAN

HOUSEHOLD INCOME

\$115,187

2026 PROJECTED

\$132,617

30 Minute Drive Time



POPULATION

1,930,230

GROWTH SINCE 2010

22.2%

HOUSEHOLD

769,334

GROWTH SINCE 2010

21.6%

③<u>\</u>

MEDIAN HOUSEHOLD INCOME

\$95,490

2026 PROJECTED

\$111,798





LOCATION OVERVIEW

DRIVE TIMES/ACCESS	MILES	TIME
Arapahoe Road	0.4	1 min.
Parker Road	2.1	4 min.
Centennial Airport	2.0	5 min.
I-25	3.6	6 min.
C-470	3.7	10 min.
Downtown Denver	18.4	25 min.
DIA	27.7	32 min.
Colorado Springs	58.4	60 min.

T.J. SMITH, SIOR +1 303 283 4576 tj.smith@colliers.com

NICK RICE

+1 720 833 4620 nick.rice@colliers.com

NICHOLAS NASHARR

+1 303 283 4563

nicholas.nasharr@colliers.com

4643 S. Ulster Street • Suite 1000 Denver, CO 80237 +1 303 745 5800 • FAX +1 303 745 5888 colliers.com/denver








POINT

AT DENVER SOUTH

8039 S. Chambers Rd. & 14707 E. Otero Ave. Englewood, CO



This communication has been prepared by Colliers Denver for advertising and/or general information only. Colliers Denver makes no guarantees, representations or warranties of any kind, expressed or implied, regarding the information including, but not limited to, warranties of content, accuracy and reliability. Any interested party should undertake their own inquiries as to the accuracy of the information. Colliers Denver excludes unequivocally all inferred or implied terms, conditions and warranties arising out of this document and excludes all liability for loss and damages arising there from. This publication is the copyrighted property of Colliers Denver and/or its licensor(s). ©2023. All rights reserved. This communication is not intended to cause or induce breach of an existing listing agreement.