

1603 South 81st Street West Allis, WI 53214

Prepared By:

## **ALICIA ALEXANDER**

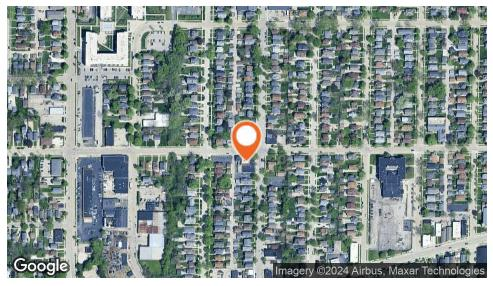
Broker 414.235.4324 sales@eccommercial.net



8575 W Forest Home Ave Ste 160 Greenfield, WI 53228 414.235.4324 | eccommercial.net

## 1603 South 81st Street, West Allis, WI 53214





#### **OFFERING SUMMARY**

Sale Price:	\$474,900
Building Size:	15,020 SF
Lot Size:	0.932 Acres
Price / SF:	\$31.62

## **PROPERTY OVERVIEW**

The City of West Allis is a growing "Hot Spot" due to support and financial options available to new business. Property is being sold As-Is; Bring your Creative Ideas!

Desirable Corner Lot Zoned C2 Ft. 3 Lots

Tax Key 452-0327-001 includes building with loading dock and .65 acre

Tak Key 452-0506-000 includes .117acre parking lot

Tax Key 452-0314-000 includes .165acre parking lot

#### **PROPERTY HIGHLIGHTS**

- Easy Freeway Access
- Minutes to Downtown Milwaukee
- Close proximity to shopping, restaurants and more
- Excellent redevelopment opportunity

## **ALICIA ALEXANDER**



## 1603 South 81st Street, West Allis, WI 53214









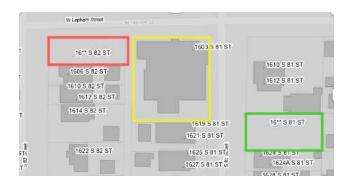




ALICIA ALEXANDER 414.235.4324 sales@eccommercial.net

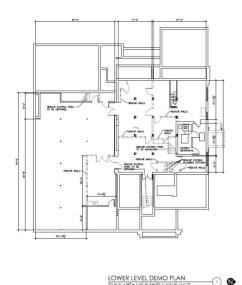


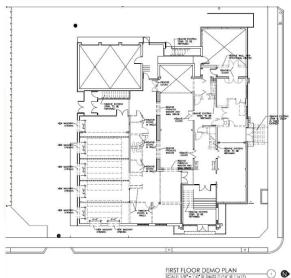
## 1603 South 81st Street, West Allis, WI 53214

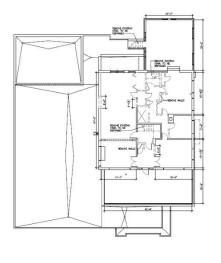










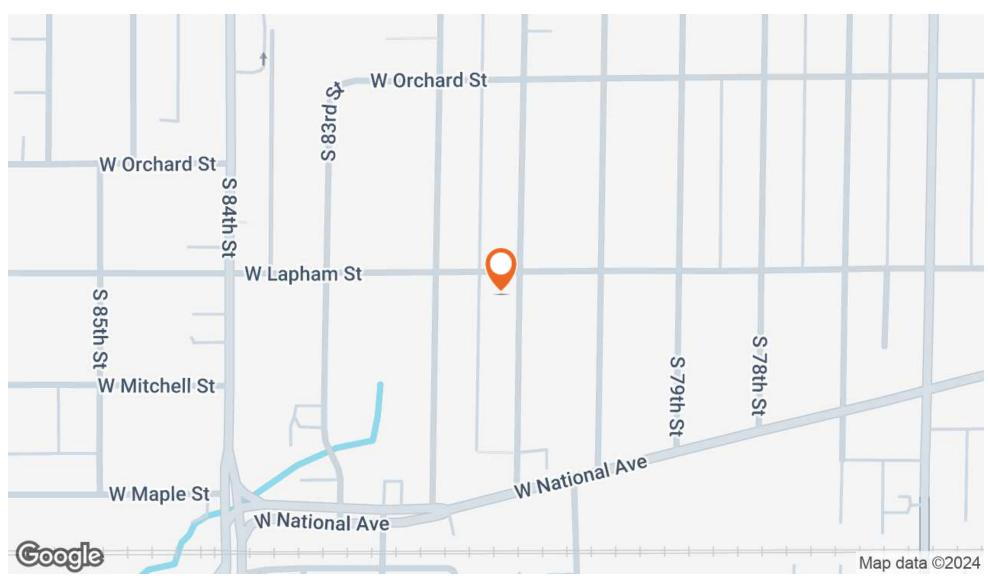


# EC COMMERCIAL REAL ESTATE

## **ALICIA ALEXANDER**



1603 South 81st Street, West Allis, WI 53214



#### **ALICIA ALEXANDER**



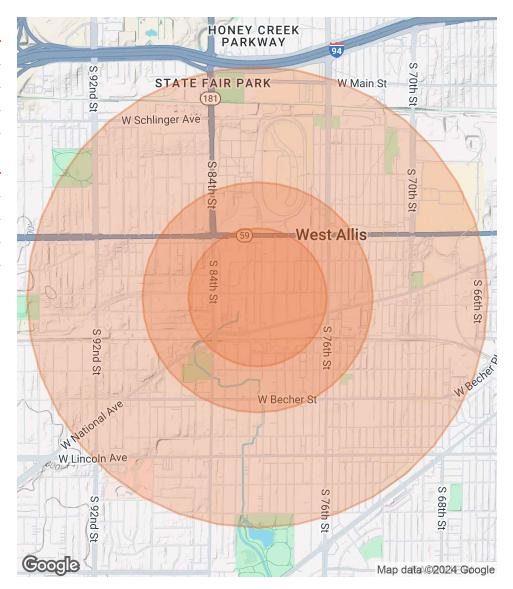


## 1603 South 81st Street, West Allis, WI 53214

POPULATION	0.3 MILES	0.5 MILES	1 MILE
Total Population	1,483	5,820	21,965
Average Age	42	41	40
Average Age (Male)	41	40	39
Average Age (Female)	43	42	41

HOUSEHOLDS & INCOME	0.3 MILES	0.5 MILES	1 MILE
Total Households	664	2,656	10,033
# of Persons per HH	2.2	2.2	2.2
Average HH Income	\$77,981	\$78,745	\$78,458
Average House Value	\$201,252	\$213,277	\$208,547

Demographics data derived from AlphaMap



## **ALICIA ALEXANDER**

