

LOT FOR SALE/GROUND LEASE BUILD TO SUIT OPPORTUNITY

Corner of N. Rolling Road and Dogwood Road



PROPERTY HIGHLIGHTS

.07 ACRE UNDEVELOPED PARCEL



140 FEET OF FRONTAGE ON N. ROLLING AND 225 FEET ON DOGWOOD ROAD.

 \checkmark

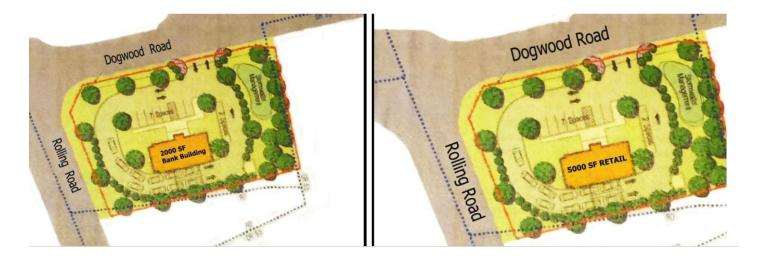
TRAFFIC COUNT VPD 56,000+

BL ZONING - ALLOWS FOR A WIDE VARIETY OF RETAIL, COMMERCIAL AND GENERAL BUSINESS USE.

LOT FOR SALE/GROUND LEASE

ROLLING ROAD





OFFF	RING SUMMARY	PROPERTY HIGHLIGHTS
SALE PRICE:	\$850,000	 07-acre undeveloped parcel in total, Walgreens Pharmacy and Dogwood Station Shopping Center located immediately across from property. Built To Suit opportunity.
LEASE RATE:	Upon request	 140 feet of frontage on N. Rolling and 225 feet on Dogwood Road. BL Zoning - allows for a wide variety of retail, commercial and general business use.
LEASE TERM:	10+ Years	 Located at signalized intersection with great frontage exposure. All public utilities including water, sewer, natural gas,
TAXES:	\$4,813	 electricity, telephone and cable service located at property. Less than a mile north of Security Boulevard via Rolling Road.
LOT SIZE:	30,484 SF (.7 AC)	
ACCESS:	Dogwood and Rolling Rd	
ZONING:	BL	Hithergreen
TRAFFIC COUNT:	56,000 +	Molton
APN:	04010111001850	

ar Google es, U.S. Geological Survey, USDA/FPAC/GEO

HELEN DELLHEIM O: (410) 258-4136 C: (410) 258-4136 helen@wincommercial.com



PROPERTY PHOTOS

Corner of N. Rolling Road and Dogwood Road

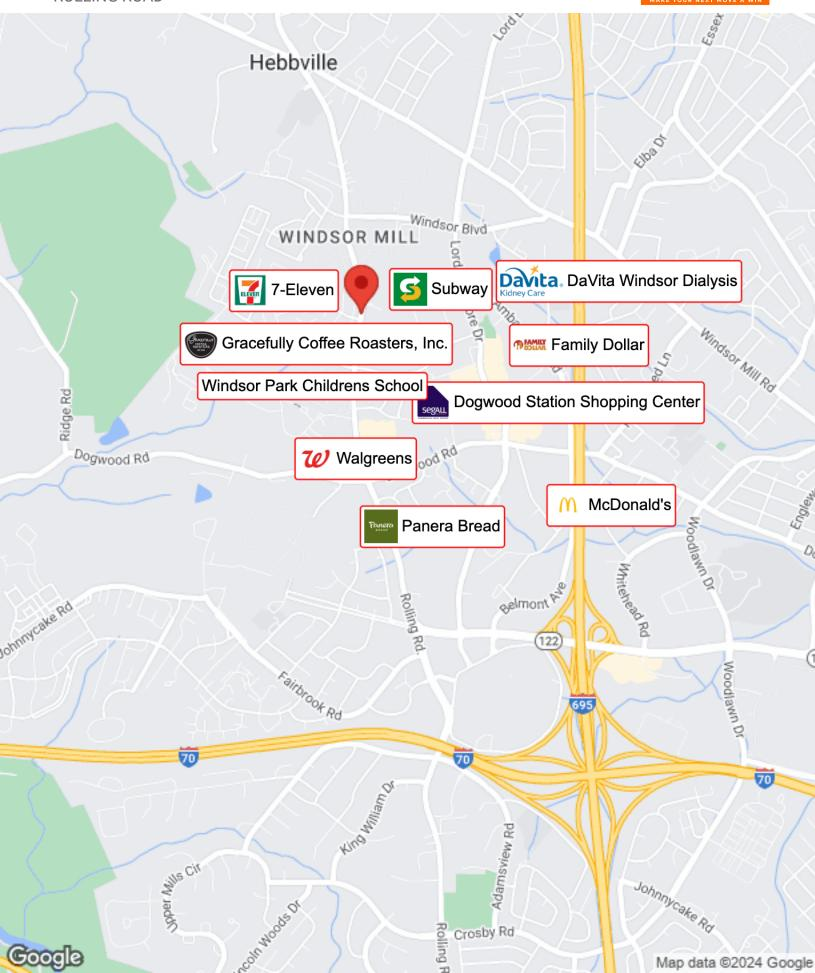




BUSINESS MAP

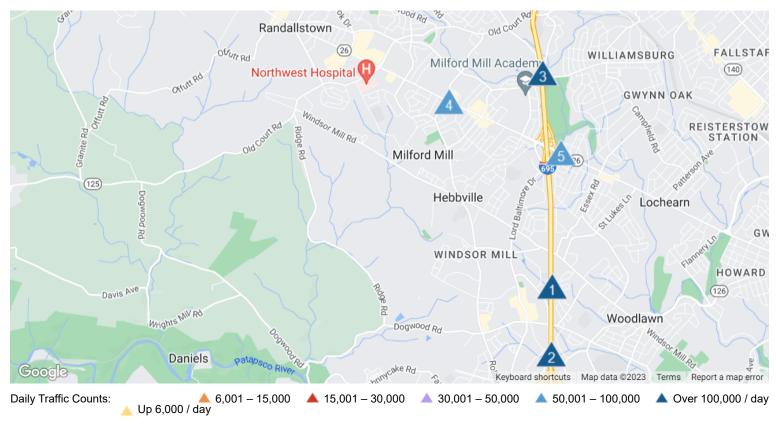
ROLLING ROAD





bright Trade Area Report

Traffic Counts



▲ 204,315

2022 Est. daily traffic counts

Street: Baltimore Beltway Cross: Dogwood Rd Cross Dir: S Dist: 0.01 miles

Historical counts

Year Count Type

2017	204 070	ΔΔΠΤ

2017 🔺 204,070 AADT

2	
203,512	

2022 Est. daily traffic counts

Street: I- 695 Cross: Dogwood Rd Cross Dir: N Dist: 0.31 miles

Historical counts

Year	Count	Туре
2018	202,851	AADT
2012	202,810	AADT
2011	202,041	AADT
2010	201,840	AADT
2009	203,902	AADT

188,375

2022 Est. daily traffic counts

Street: I- 695 Cross: Milford Mill Rd Cross Dir: S Dist: 0.05 miles

Historical counts Year Count Type 2017 A 189,716 AADT 2012 187,617 AADT 2011 186,731 AADT 2010 189,161 AADT

4 56,032

2022 Est. daily traffic counts

Street: Liberty Rd Cross: N Rolling Rd Cross Dir: NW Dist: 0.04 miles

Historical counts

motori	our o	ounto	
Year		Count	Туре
2012		56,350	AADT
		56,350	
2001		54,675	AADT
2000		42,625	AADT
1994		41,875	ADT

a 50,794

2022 Est. daily traffic counts

Street: Liberty Rd Cross: Durley Ln Cross Dir: SE Dist: 0.02 miles

Historical counts

Year	Count	Туре
2018	5,830	AADT
2012	48,352	
2011	48,741	AADT
2010	48,550	AADT
2009	46,342	AADT

NOTE: Daily Traffic Counts are a mixture of actual and Estimates (*)





HELEN DELLHEIM

MANAGING DIRECTOR



CONTACT 410-258-4136 (direct) 410-312-0000 (office)



EMAIL helen@wincommercial.com



OFFICE Keller Williams Realty Centre 8825 Stanford Blvd, Suite 100 Columbia, MD 21045

