10723 OKTOC ROAD Starkville, MS 39759

SCOTT FARMER

Broker/Owner C. 662.341.5205 scott@farmercommercialproperties.com







OFFERING SUMMARY

Sale Price: \$1,357,200.00

Price / Acre: \$145,000.00


Lot Size: 9.36 Acres

PROPERTY OVERVIEW

Starkville, MS - 10723 Oktoc Road. Incredible location for student and mixed-use development on this 9.8 +\- acres located approximately 3/10 of a mile from Mississippi State University and less than a mile from Mississippi State University Football Stadium. This is a true "feet on the ground" location to the university! This property is located near new student developments along with close proximity to Mississippi State University Veterinary School and Meteorology School. MSU has just celebrated its sixth, consecutive record enrollment. Southeastern Conference (SEC) towns are growing dramatically, making this location, in the heart of Mississippi State University Bulldog country, a most desirable venue for development.

LOCATION OVERVIEW

Directions - follow Spring Street to Blackjack Rd, take Oktoc Rd @ roundabout, located on the right.



for more information contact:

Scott Farmer
Broker/Owner
C. 662.341.5205
scott@farmercommercialproperties.com



















for more information contact:

Scott Farmer Broker/Owner C. 662.341.5205

 ${\bf scott@farmer commercial properties.com}$

A Schematic Drawing (NOT A SURVEY) For A 9.8 Acre (+/-) Parcel

In the Northwest 1/4 of Section 12, Township 18 North, Range 14 East, Choctaw Meridian, Oktibbeha County, Mississippi

- Lines represented on this drawing are deed lines.
- This drawing does not constitute a survey of the property depicted
- Aerial image overlay is approximate and is depicted for general reference only.
- Dimensions depicted were taken either directly from the deed for the property or scaled from existing documents. Scaled dimensions are indicated by an "(s)."



23-077 PROJECT NO.:

PROJECT NAME: Taylor Schematic Scott Farmer CLIENT:

> 101 S. Lafayette Street, Ste 31 Starkville, MS 39759

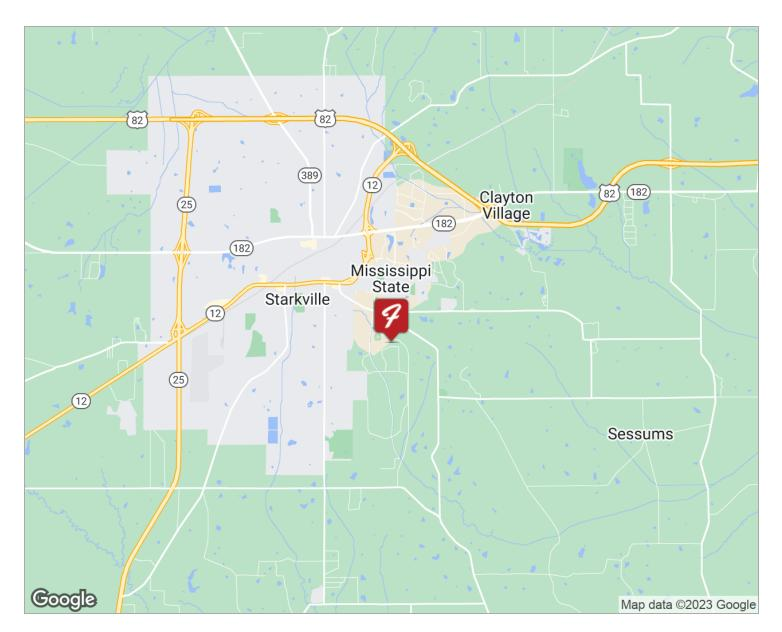
ChoctawT18NR14E01.dwg 2023-05-08-M DRAWING DATE: 1"=200' DRAWING SCALE:

WDB, RCT DRAFTED BY: CHECKED BY: **WDB** FIELD WORK BEGUN: N/A FIELD WORK FINISHED: N/A FIELD CREW: N/A



769-0383, DBLANDSURVEYSMS@GMAIL.COM 36 CHOCTAW ROAD, STARKVILLE, MS 39759

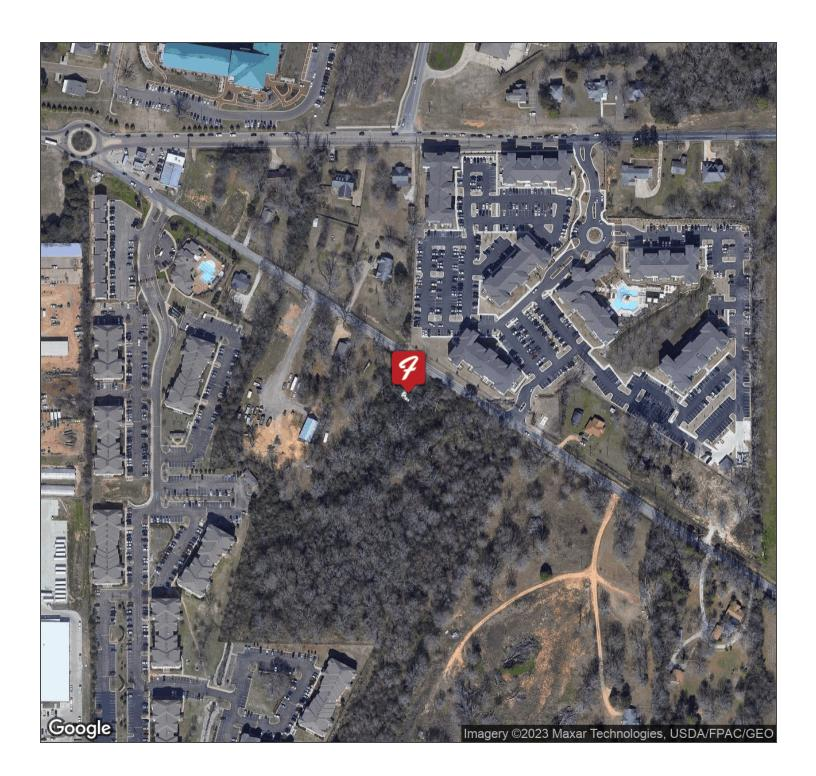
BOUNDARIES» LAND SUBDIVISION» LOT SURVEYS ALTA/NSPS SURVEYS» Topographic Surveys» Construction Staking» Elevation Certificates

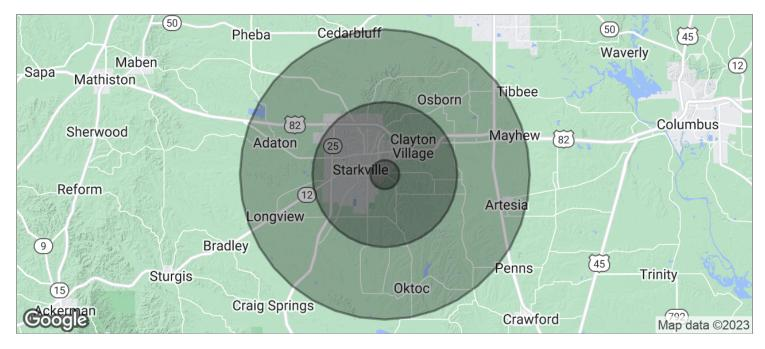


LOCATION DESCRIPTION

Directions - follow Spring Street to Blackjack Rd, take Oktoc Rd @ roundabout, located on the right.







POPULATION	1 MILE	5 MILES	10 MILES
TOTAL POPULATION	1,644	31,235	45,644
MEDIAN AGE	22.2	25.0	26.0
MEDIAN AGE (MALE)	22.0	24.3	25.5
MEDIAN AGE (FEMALE)	22.7	26.2	26.7
HOUSEHOLDS & INCOME	1 MILE	5 MILES	10 MILES
HOUSEHOLDS & INCOME TOTAL HOUSEHOLDS	1 MILE 541	5 MILES 12,294	10 MILES 17,437
TOTAL HOUSEHOLDS	541	12,294	17,437

for more information contact:

Scott Farmer Broker/Owner C. 662.341.5205

 ${\bf scott@farmer commercial properties.com}$

^{*} Demographic data derived from 2020 ACS - US Census