# 406 ESUNFLOWER RD 406 East Sunflower Road, Cleveland, MS 38732

SCOTT FARMER

Broker/Owner C. 662.341.5205 scott@farmercommercialproperties.com

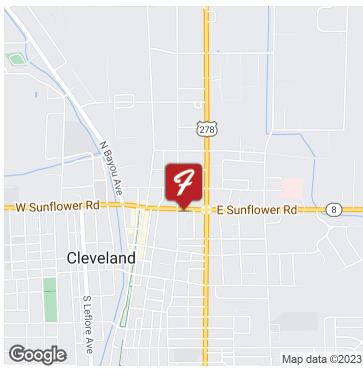




**Executive Summary** 

### 406 EAST SUNFLOWER ROAD, CLEVELAND, MS 38732





#### **OFFERING SUMMARY**

Lease Rate: \$1,968.00 month (NNN)

Available SF: 16,400 SF

Lot Size: 0.38 acres

Zoning: commercial

RE Taxes: \$2,537.71 annually

Insurance: \$1,800.00 annually

CAM: Tenant Responsibility

#### PROPERTY OVERVIEW

Cleveland, MS 406 E Sunflower Rd (Hwy8). Dynamic ground lease opportunity with this  $100 \times 164$  (0.38 acre) lot located just off Hwy 61 and Hwy 8. This property benefits from its location next to and across from an abundance of high-density commercial and retail locations. This commercial lot is also located near Delta State University and Cleveland's vibrant downtown area. This is a prime commercial location!!

Directions: Cleveland, MS to Hwy 61 and Hwy 8 intersection, left on E Sunflower Rd (Hwy 8), located on left across from under construction new McAlister's Deli. Watch for sign.

#### PROPERTY HIGHLIGHTS

406 E Sunflower Rd Additional Photos

## 406 EAST SUNFLOWER ROAD, CLEVELAND, MS 38732

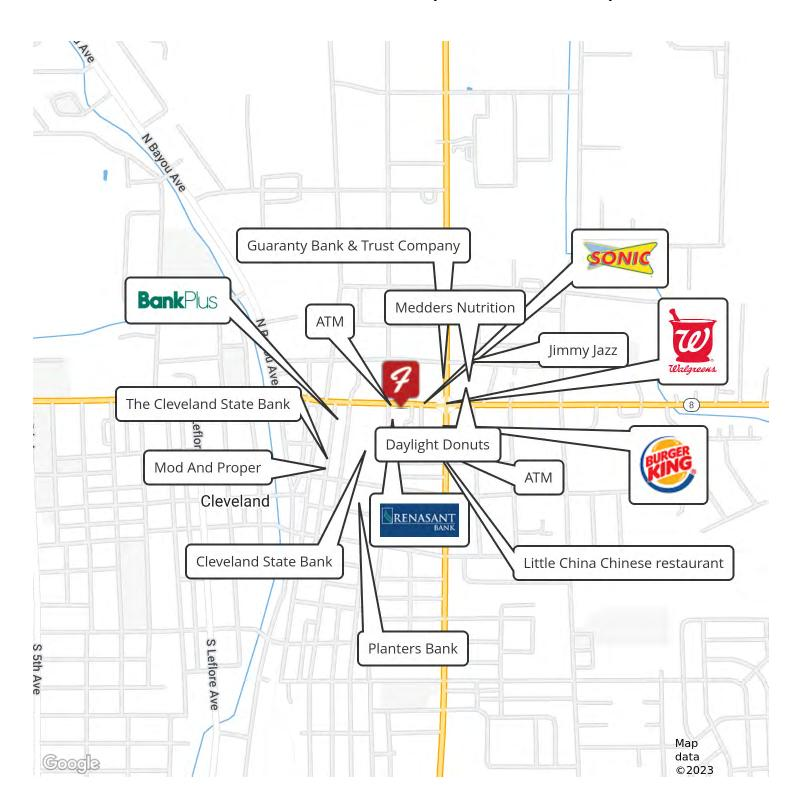


for more information contact:

Scott Farmer
Broker/Owner
C. 662.341.5205
scott@farmercommercialproperties.com

Retailer Map

## 406 EAST SUNFLOWER ROAD, CLEVELAND, MS 38732



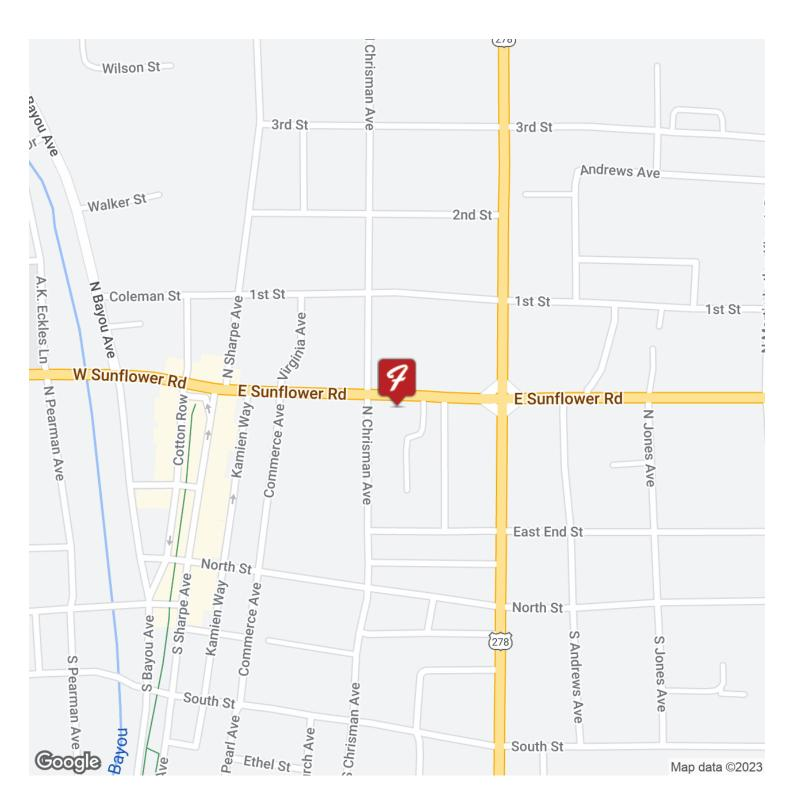
for more information contact:

Scott Farmer
Broker/Owner
C. 662.341.5205

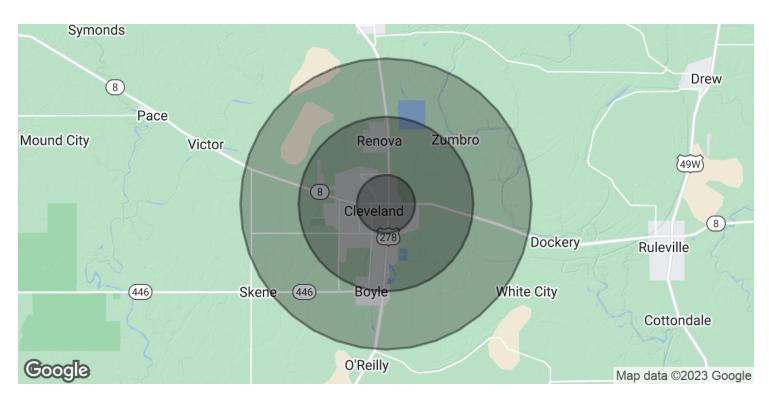
 ${\bf scott@farmer commercial properties.com}$ 

Location Map

## 406 EAST SUNFLOWER ROAD, CLEVELAND, MS 38732



## 406 EAST SUNFLOWER ROAD, CLEVELAND, MS 38732



POPULATION	1 MILE	3 MILES	5 MILES
Total Population	4,180	13,990	16,438
Average Age	35.9	36.3	36.3
Average Age (Male)	31.9	35.7	35.8
Average Age (Female)	37.4	35.5	35.8
HOUSEHOLDS & INCOME	1 MILE	3 MILES	5 MILES
Total Households	2,088	6,119	7,256
# of Persons per HH	2.0	2.3	2.3
Average HH Income	\$38,285	\$55,715	\$55,894
Average House Value	\$90,870	\$112,484	\$114,754

<sup>\*</sup> Demographic data derived from 2020 ACS - US Census