Land For Sale: Ivey Cline & Poplar Tent Road at I-85 Exit 52

5.36 Acres Zoned C-2

7323 Poplar Tent Road, Concord, NC 28027



Property Overview

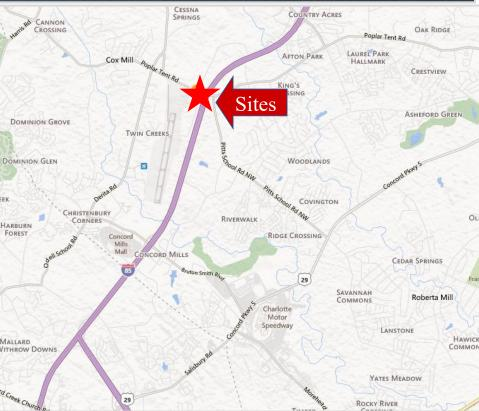
- A highly-visible site (5.36 acres) located directly off I-85 at exit 52 in Concord. Site is 1 mile north of Concord Mills Mall. NC's #1 tourist destination!
- This site is located in the heart of the area's motorsports industry, 5 minutes from Lowe's Motor Speedway, NC's #2 tourist destination!
- •Site is located approx. 1/2 mile from Concord Regional Airport, featuring a brand-new passenger terminal with expanded flight service.
- •New Amazon Distribution Center (222,500 SF) located 2 miles away on Derita Road.
- •Site is only 18 minutes from uptown Charlotte.

Daily Traffic Counts

- 89,000 vehicles/day on Interstate 85
- · 16,000 vehicles/day on Poplar Tent Rd



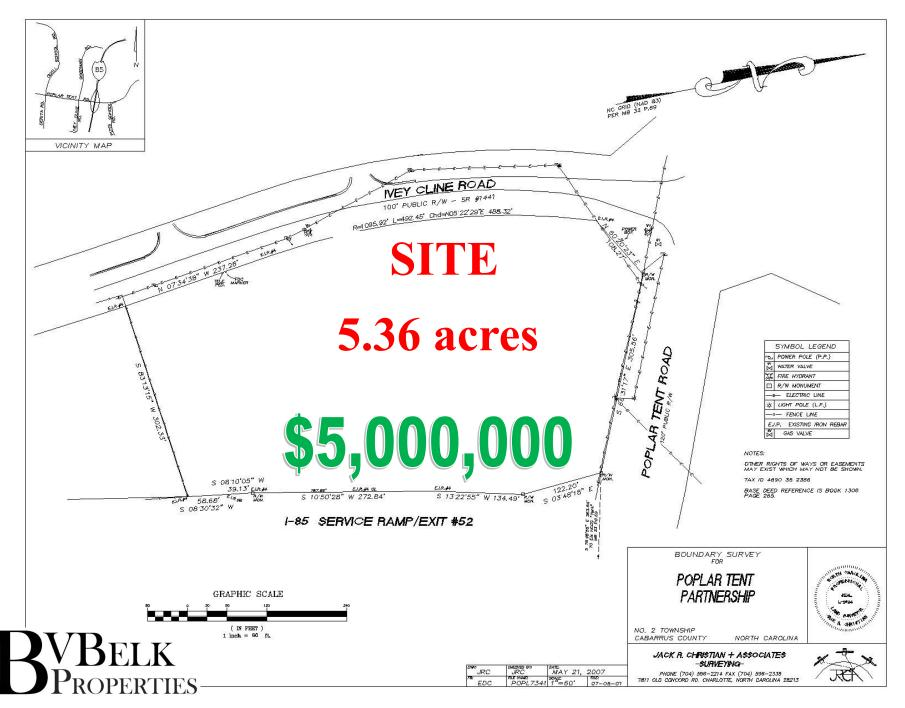


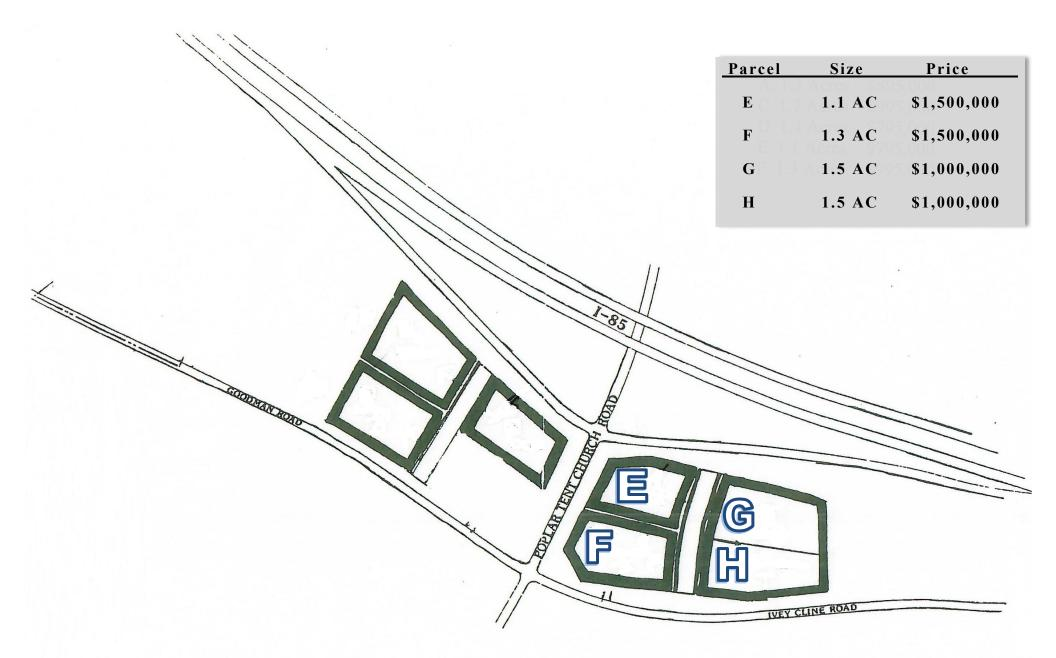




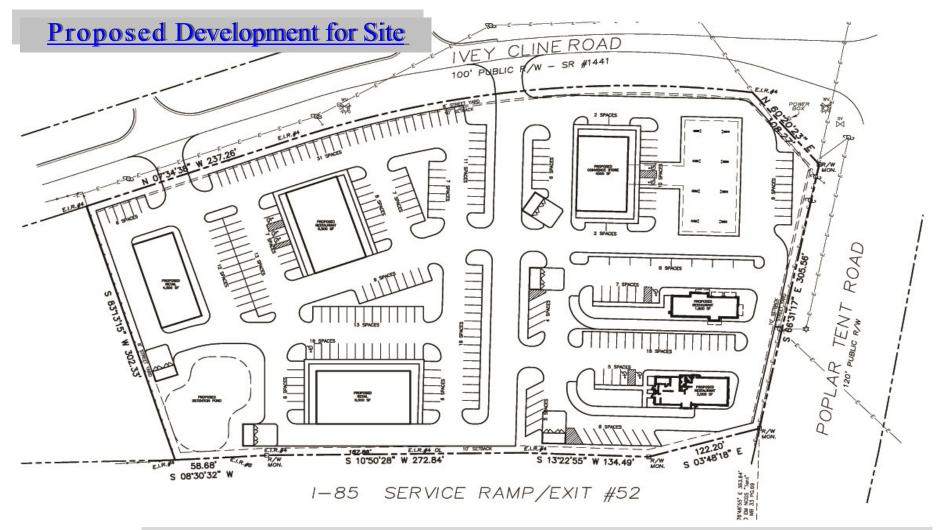
Site has great interstate visibility











Poplar Tent Outparcels

- •Property is located at Intersection of I-85 and Poplar Tent Road in Concord, NC.
- •One mile north of Concord Mills and less than five miles from Lowe's Motor Speedway.
- •Property is zoned C-2 (General Commercial District). Acreage can be sold as-is or may be subdivided as desired.



SUMMARY PROFILE

2000-2010 Census, 2020 Estimates with 2025 Projections

Calculated using Weighted Block Centroid from Block Groups

Lat/Lon: 35.4034/-80.6995

222,309 34.8 83, 162 4% 27.5% 0.4% 3.7% 86.4 19.8% 10.0% 15,174 10.2 27.4 1.7% 4.4% 4.5% 26.9% %9.9 8.5% 11.9% 22.4% 25.9% 13.4% 415,890 451,156 334,997 157,959 125,572 \$88,006 \$71,200 \$33,498 155,454 10 mi radius 169,257 96,080 104,827 37,274 1.8% 36.0 34,790 37,159 25,790 13,588 7.8% 20.9% 7.5% 0.4% 3.3% 18.5% %6.6 12.2 71,387 7.9% 1.4% 64.9% 6.4% 9.3% 2.0% 20.9% 29.2% 16.2% 2,551 31,157 37.7 \$106,309 \$38,505 \$85,101 5 mi radius 1,349 13.3 23.0 31,086 34,269 22,895 11,958 2.0% 8.0% 36.7 10,791 11,524 7,901 4,092 1.4% 8.2% 68.4% 16.1% 8.6% 0.4% 6.5% 9.5% \$115,513 1.8% 3.9% 19.0% 20.5% 8.3% 28.9% 17.6% 17,906 \$92,889 \$40,099 3 mi radius 625 690 537 365 2.1% 3.6% 38.5 286 306 217 125 1.4% 6.5% 72.5% 12.2% 11.3% 0.2% 3.9% %9.0 2.5% 18.4% 20.8% 8.8% 31.9% 16.9% + 4. 8% 1,307 5 \$93,302 \$90,742 \$42,743 1 mi radius 2020 Estimated Some High School (Grade Level 9 to 11) 2020 Estimated Residential Population per Business 2020 Estimated Employee Population per Business 2020 Estimated American Indian or Native Alaskan 2020 Estimated Elementary (Grade Level 0 to 8) 2020 Estimated Average Household Income 2020 Estimated Median Household Income 2020 Estimated Black or African American 2020 Estimated Asian or Pacific Islander 2020 Estimated Associates Degree Only 2020 Estimated Bachelors Degree Only Projected Annual Growth 2020 to 2025 Projected Annual Growth 2020 to 2025 Historical Annual Growth 2000 to 2020 Historical Annual Growth 2000 to 2020 2020 Estimated High School Graduate 2020 Estimated Per Capita Income 2020 Estimated Graduate Degree 2020 Estimated Total Businesses 2020 Estimated Total Employees 2020 Estimated Some College 2020 Estimated Other Races 2020 Estimated Households 2025 Projected Households 2020 Estimated Population 2025 Projected Population 2010 Census Households 2000 Census Households 2020 Estimated Hispanic 2010 Census Population 2000 Census Population 2020 Estimated White 2020 Median Age Concord, NC 28027 705 Goodman Rd **ETHNICITY** (AGE 25+) NOITAJU9O9 HONSEHOLDS INCOME BUSINESS **GNA 30AR EDUCATION**

HS: