2200 W Vernon Ave



The Overton Group, LLC

401 W. 1st Street Greenville, NC 27834 | 252-355-7006

2200 W Vernon Ave

2200 W Vernon Ave, Kinston, NC, 28504

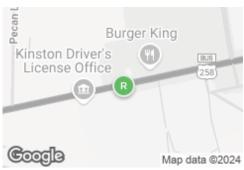
Retail: Strip Center

Prepared on September 24, 2024









Property Features

Location Details

Address	2200 W Vernon Ave, Kinston, NC 28504	Parcels	451510455843
Zoning	l1	Name	2200 W Vernon Ave
County	Lenoir		

Building Details

Sub Type	Strip Center	Year Built	1956	
Building Status	Existing	Occupancy Type	Multi-tenant	
Building Size	11,907 SF	Parking Spaces	-	
Land Size	2.89 Acres / 126,094 SF	Parking Ratio	•	
Number of Buildings	3	Air Conditioned	Yes	
Number of Floors	1	Heated	Yes	

Listings 1 Listing | --- | \$925,000

Туре	Condo	Space Use	Suite	Available Space	Rate	Available
For Sale	-	Retail	-	-	\$925,000	Now



Additional Photos









Contact





Location Facts & Demographics

Demographics are determined by a 10 minute drive from 2200 W Vernon Ave, Kinston, NC 28504

CITY, STATE

Kinston, NC

POPULATION

25,947

AVG. HHSIZE

2.31

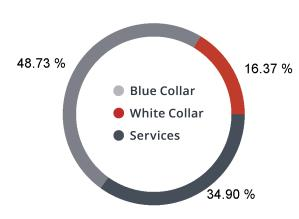
MEDIAN HHINCOME

\$32,278

HOME OWNERSHIP

Renters: **5,130**Owners: **5,766**

EMPLOYMENT



37.95 % Employed

3.56 % Unemployed

EDUCATION

High School Grad: 27.19 %

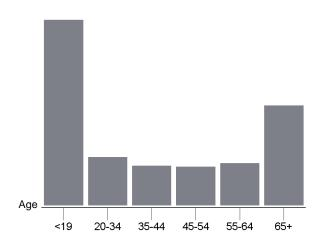
Some College: 19.64 %

Associates: 6.63 %

Bachelors: 17.73 %

GENDER & AGE





RACE & ETHNICITY

White: **43.49** % Asian: **0.25** %

Native American: 0.29 %

Pacific Islanders: 0.02 %

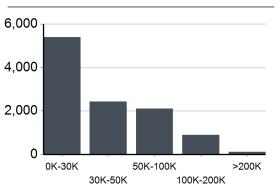
African-American: 49.44 %

Hispanic: **3.59** %

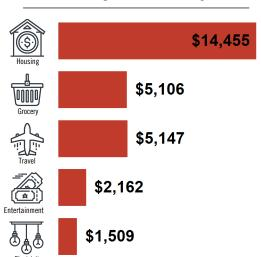
Two or More Races: 2.92 %

Catylist Research

INCOME BY HOUSEHOLD



HH SPENDING









\$165



\$322

2200 W Vernon Ave



The Overton Group, LLC 401 W. 1st Street Greenville, NC 27834 | 252-355-7006



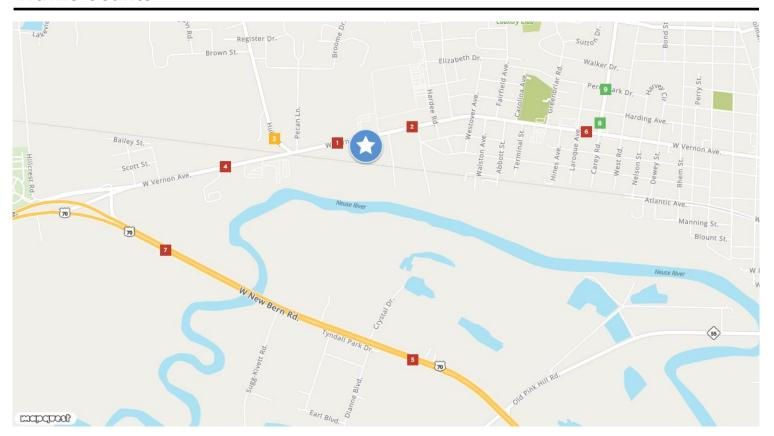








Traffic Counts



US 70 Business;US 25
W Washington Ave
Year: 2022
West New Bern Road
W Vernon Ave
Year: 2022

17,398

14,000

Year: 2021

Year: 2020

Hull Road	3
W Vernon Ave	
Year: 2022	5,897
Year: 2021	5,897
Year: 2018	6,200
	8
W Vernon Ave	8
W Vernon Ave Year: 2022	3,469

West Vernon Avenue		4
Richard Caswell Grave	Rd	
Year: 2022	15	,624
Year: 2021	15	,624
Year: 2020	16	,500
Carey Road		9
Hardin Ave		
Hardin Ave Year: 2019	2	,800
		,800 ,500
Year: 2019	4	,

West New Bern Road		5
Rich Tyndall Dr		
Year: 2022	29	,517
Year: 2021	29	,517
Year: 2020	24	,000



Year: 2021

Year: 2019



22,958

29,309

29,309

27,500

