

For Lease 4,287 - 8,480 SF | \$19.25 SF/yr Office Space



Winchester Corporate Center

3435 Winchester Rd Allentown, Pennsylvania 18104

Property Overview

- Four-story office building
- Professional Park setting
- Ample parking
- Ridge Farm mixed use development currently underway
- Located less than a mile to Route 22
- Convenient access to Route 309, I-78, and I-476 (Northeast Extension/PA Turnpike)
- Area amenities include Target, Weis, Rite Aid, restaurants, and banks

Offering Summary

Lease Rate:	\$19.25 SF/yr (MG)
Building Size:	83,095 SF
Available SF:	4,287 - 8,480 SF

For More Information

Sarah Finney Miller

O: 610 871 1719 sfinney@naisummit.com

Jenn Kennedy

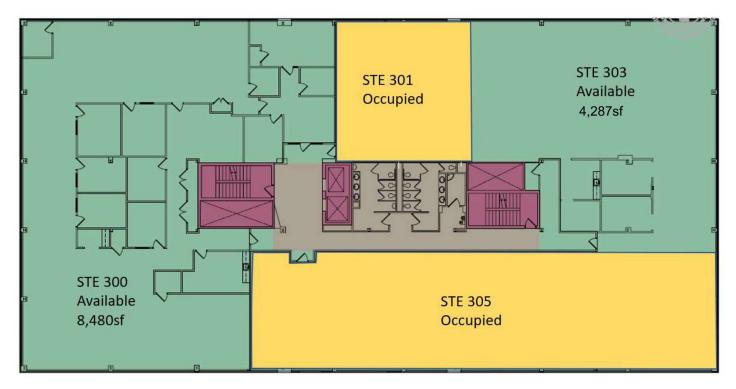
O: 610 871 1707 jennkennedy@naisummit.com

We obtained the information above from sources we believe to be reliable. However, we have not verified its accuracy and make no guarantee, warranty or representation about it. It is submitted subject to the possibility of errors, omissions, change of price, rental or other conditions, prior sale, lease or financing, or withdrawal without notice. We include projections, opinions, assumptions or estimates for example only, and they may not represent current or future performance of the property. You and your tax and legal advisors should conduct your own investigation of the property and transaction.



For Lease 3435 Winchester Road Floor Plans

3435 Winchester – 3rd Floor



Lease Information

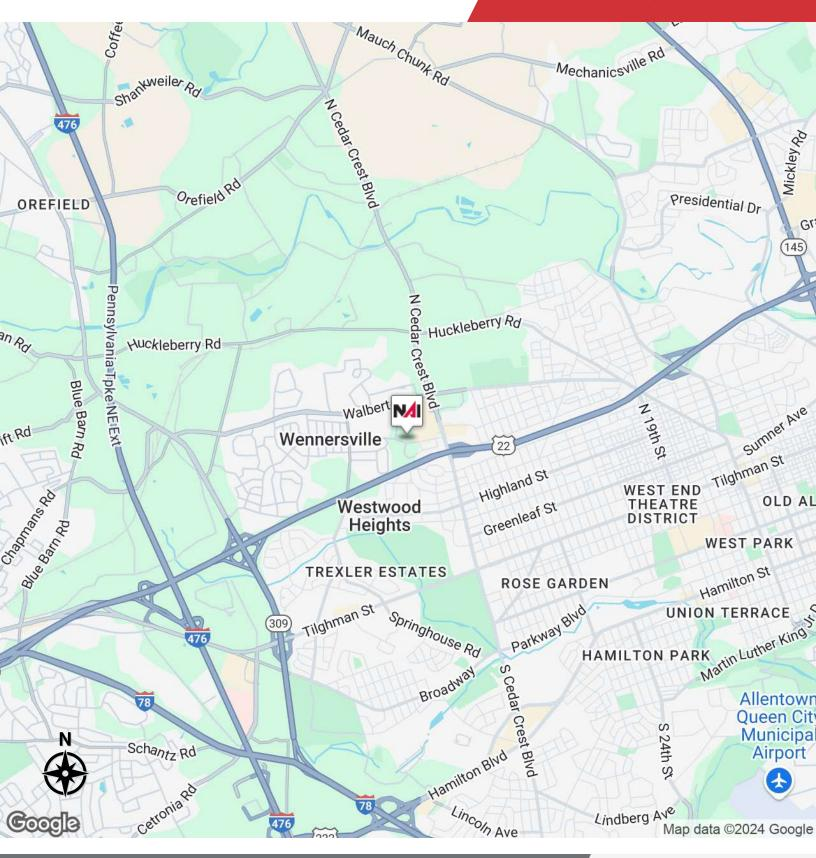
Lease Type:	MG	Lease Term:	Negotiable
Total Space:	4,287 - 8,480 SF	Lease Rate:	\$19.25 SF/yr
Available Spaces			

Suite	Tenant	Size (SF)	Lease Type	Lease Rate
Suite 300	Available	8,480 SF	Modified Gross	\$19.25 SF/yr
Suite 303	Available	4,287 SF	Modified Gross	\$19.25 SF/yr

We obtained the information above from sources we believe to be reliable. However, we have not verified its accuracy and make no guarantee, warranty or representation about it. It is submitted subject to the possibility of errors, omissions, change of price, rental or other conditions, prior sale, lease or financing, or withdrawal without notice. We include projections, opinions, assumptions or estimates for example only, and they may not represent current or future performance of the property. You and your tax and legal advisors should conduct your own investigation of the property and transaction.

N/ISummit

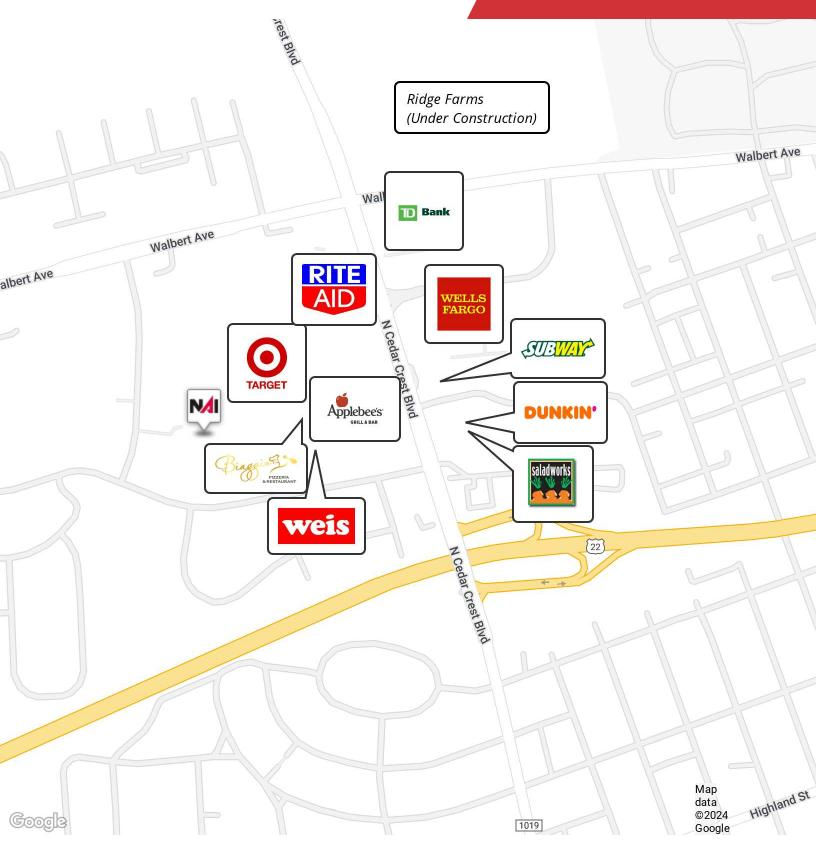
For Lease 3435 Winchester Road Area Map



We obtained the information above from sources we believe to be reliable. However, we have not verified its accuracy and make no guarantee, warranty or representation about it. It is submitted subject to the possibility of errors, omissions, change of price, rental or other conditions, prior sale, lease or financing, or withdrawal without notice. We include projections, opinions, assumptions or estimates for example only, and they may not represent current or future performance of the property. You and your tax and legal advisors should conduct your own investigation of the property and transaction.



For Lease 3435 Winchester Road Area Amenities



We obtained the information above from sources we believe to be reliable. However, we have not verified its accuracy and make no guarantee, warranty or representation about it. It is submitted subject to the possibility of errors, omissions, change of price, rental or other conditions, prior sale, lease or financing, or withdrawal without notice. We include projections, opinions, assumptions or estimates for example only, and they may not represent current or future performance of the property. You and your tax and legal advisors should conduct your own investigation of the property and transaction.

N/ISummit

For Lease 3435 Winchester Road Demographics

Pleasant Corners	Cohooslavilla	Northampton	100
	Schnecksville	Coplay 145	States
RILIE		Catasauqua	22)
Werleys Corner	OREFIELD	Fullerton	378 Bethlehem
TRANT	X PHC	Allentown	Fountain Hill
New	Fogelsville 78	(145)	A PARA
Smithville		A A TA	Hellertown
Maxatawny	Trexlertown East Texas	The second secon	(309)
Coocle	Breinigsville	Emmaus	Map data ©2024

Population	1 Mile	3 Miles	5 Miles
Total Population	5,393	75,664	199,305
Average Age	43.1	38.9	38.3
Households & Income	1 Mile	3 Miles	5 Miles
Total Households	2,201	29,270	78,925
# of Persons per HH	2.5	2.6	2.5
Average HH Income	\$105,317	\$82,169	\$74,533

Traffic Counts

N. Cedar Crest Blvd 14,093/day

2020 American Community Survey (ACS)

We obtained the information above from sources we believe to be reliable. However, we have not verified its accuracy and make no guarantee, warranty or representation about it. It is submitted subject to the possibility of errors, omissions, change of price, rental or other conditions, prior sale, lease or financing, or withdrawal without notice. We include projections, opinions, assumptions or estimates for example only, and they may not represent current or future performance of the property. You and your tax and legal advisors should conduct your own investigation of the property and transaction.