

THE DAVIS COLLECTION

loe Roster

DAVIS, CA

rden Green

±115,372 SF SHOPPING CENTER REDEVELOPMENT TRADER JOE'S ANCHORED SHOPPING CENTER AVAILABLE FOR LEASE

FARM

FIELD

MATT SWEENEY // (408) 863-1444 // msweeney@theeconiccompany.com // CA RE License #01746896 JOSH SHUMSKY // (408) 863-1445 // jshumsky@theeconiccompany.com // CA RE License #01883266 MEGAN MCARTHUR // (408) 863-1446 // mmcarthur@theeconiccompany.com // CA RE License #02089762

BRIXMOR

PROJECT HIGHLIGHTS



ADJACENT TO UC DAVIS CAMPUS WITH 39,000 STUDENTS



EASILY ACCESSIBLE FROM HWY 113 & I-80



LOCATED AT THE BUSIEST INTERSECTION IN DAVIS RUSSELL BLVD: 20,500 ADT ANDERSON RD: 13,100 ADT



MULTIPLE STUDENT HOUSING PROJECTS IN IMMEDIATE VICINITY



ANCHORED BY TRADER JOE'S



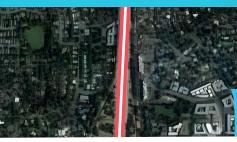
ESTIMATED DELIVERY Q1 2025







AREA MAP



43,500



TION

RUSSELL BVD

DOWNTOWN DAVIS

0010

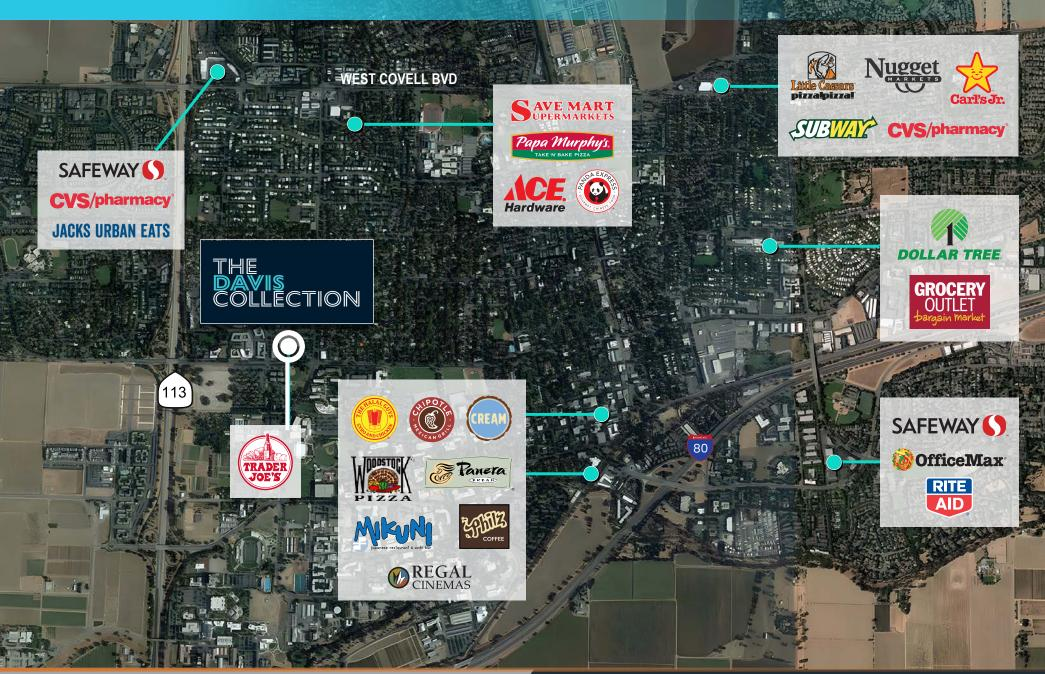
STUDENT POPULATION: ±39K EMPLOYEES/STAFF: ±25K

THE DAVIS COLLECTION

5THST

1 10

RETAIL TRADE AREA



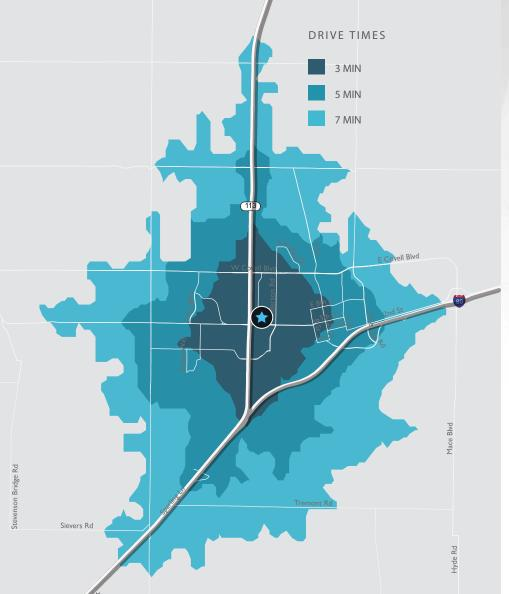
THE DAVIS COLLECTION

PROPOSED SITE PLAN











DEMOGRAPHICS (2023)	3 Min	5 Min	7 Min
2023 Total Population	6,443	30,513	48,091
2028 Total Population (Estimated)	6,469	30,461	48,017
Median Age Total Population	23.3	23.6	24.9
Total Households	2,141	9,856	17,092
Total Occupied Housing Units	2,266	10,639	18,256
Total % Owner Occupied Housing Units	29.4%	27.8%	32.7%
Total % Renter Occupied Housing Units	65.1%	64.8%	60.8%
Average Household Income	\$109,162	\$110,786	\$118,223
Median Household Income	\$56,087	\$58,889	\$65,863
Per Capita Income	\$37,301	\$36,897	\$42,548
Pop 25 yrs + by Educational Attainment	2,342	12,223	23,772
% Pop 25 yrs + Graduate/Professional Degree	52.9%	47.8%	45.2%
% White Collar Occupations	74.7%	75.8%	77%
% Blue Collar Occupations	15.9%	16.0%	14.6%
Average Household Size Total (2020)	2,125	9,766	16,947

DRIVE TIME DEMOGRAPHICS





Estrella Del Mar





DEMOGRAPHICS (2023)	1 Mile	3 Miles	5 Miles
2023 Total Population	22,817	68,772	78,852
2028Total Population (Estimated)	22,803	68,679	79,471
Median Age Total Population	23.3%	25.9%	27.4%
Total Households	6,689	24,814	28,582
Total Occupied Housing Units	7,235	26,357	30,272
Total % Owner Occupied Housing Units	27.9%	38.3%	41.2%
Total % Renter Occupied Housing Units	65.4%	56.4%	53.9%
Average Household Income	\$106,843	\$126,440	\$136,004
Median Household Income	\$56,377	\$75,000	\$80,634
Per Capita Income	\$32,905	\$45,987	\$49,723
Pop 25 yrs + by Educational Attainment	8,403	35,441	42,617
% Pop 25 yrs + Graduate/Professional Degree	48.9%	44.3%	44.0%
% White Collar Occupations	74.5%	78.1%	78.6%
% Blue Collar Occupations	8.2%	8.4%	8.2%
Average Household Size Total (2020)	6,627	24,600	28,242

RADIUS DEMOGRAPHICS



GALLERY

ARD

AYAX

PENER III

GARDEN GREEN






FIELD

CRAFT

Marro & Thyn

SITE PHOTO





THE DAVIS COLLECTION

itter)

DAVIS, CA

BRIXMOR

ALLE DAL NI. ANIA

MATT SWEENEY // (408) 863-1444 // msweeney@theeconiccompany.com // CA RE License #01746896 JOSH SHUMSKY // (408) 863-1445 // jshumsky@theeconiccompany.com // CA RE License #01883266 MEGAN MCARTHUR // (408) 863-1446 // mmcarthur@theeconiccompany.com // CA RE License #02089762

DPCRAFT

TAPC RAFT

© 2024 the econic company. No warranty or representation, express or implied, is made to the accuracy or completeness of the information contained herein, and same is submitted subject to errors, omissions, change of price, rental or other conditions, withdrawal without notice, and to any special listing conditions imposed by the property owner(s). As applicable, we make no representation as to the condition of the property (or properties) in question.