Vacant Commercial Lot Long Term Land Lease

831 North Tamiami Trail, Nokomis, FL 34275

Land For Lease



Property Description

The property at 831 N Tamiami Trail, Nokomis, FL 34275, spans 38,531 sf, zoned CG Commercial General. It offers 220 feet of frontage on Tamiami Trail with access to 40,500 vehicles daily. Located two blocks south of Laurel Road, it features off-site retention, utilities stubbed to the site, and a paved access drive.

Ideal for commercial use with a nearby population of 59,105, median age of 66.3 years, and average household income of \$92,954.

OFFERING SUMMARY

Lease Rate:	\$	\$120,000.00 per year (NNN)		
Available SF:			38,531 SF	
Lot Size:			38,531 SF	
DEMOGRAPHICS	1 MILE	3 MILES	5 MILES	
Total Households	2,911	14,959	31,207	
Total Population	5,543	28,784	60,059	
Average HH Income	\$101,683	\$103,785	\$110,064	



Loyd Robbins Principal Broker (941)-356-9659 loyd@rerobbins.com




3580 S. Tuttle Ave Sarasota FL 34239

Frontage on Busy US-41

Land For Lease

831 North Tamiami Trail, Nokomis, FL 34275





Loyd Robbins Principal Broker (941)-356-9659 loyd@rerobbins.com

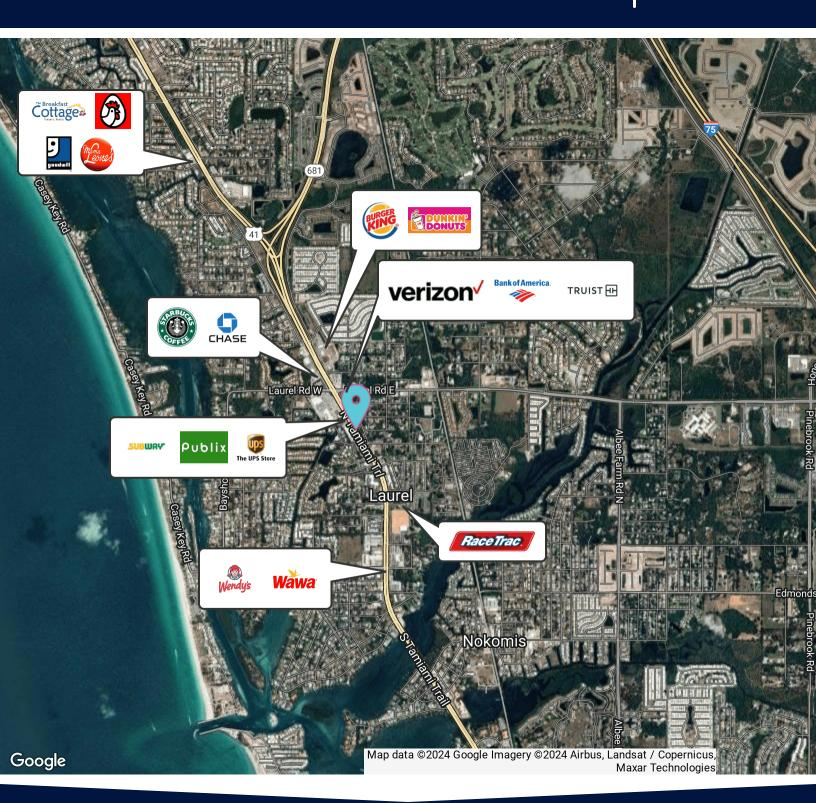


3580 S. Tuttle Ave Sarasota FL 34239

Prime Exposure

831 North Tamiami Trail, Nokomis, FL 34275

Land For Lease





Loyd Robbins Principal Broker (941)-356-9659 loyd@rerobbins.com

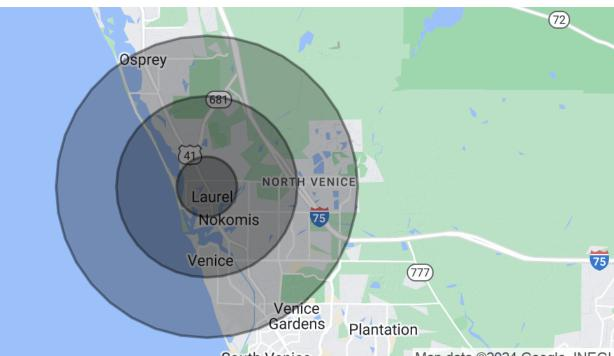


3580 S. Tuttle Ave Sarasota FL 34239

Rapidly Growing Area

Land For Lease

831 North Tamiami Trail, Nokomis, FL 34275



South Venice Map data ©2024 Google, INEGI

POPULATION	1 MILE	3 MILES	5 MILES
Total Population	5,543	28,784	60,059
Average Age	60	62	63
Average Age (Male)	60	61	63
Average Age (Female)	60	62	64
HOUSEHOLDS & INCOME	1 MILE	3 MILES	5 MILES
Total Households	2,911	14,959	31,207
# of Persons per HH	1.9	1.9	1.9
Average HH Income	\$101,683	\$103,785	\$110,064
Average House Value	\$468,348	\$525,880	\$518,106

Demographics data derived from AlphaMap



Google

Loyd Robbins Principal Broker (941)-356-9659 loyd@rerobbins.com



3580 S. Tuttle Ave Sarasota FL 34239