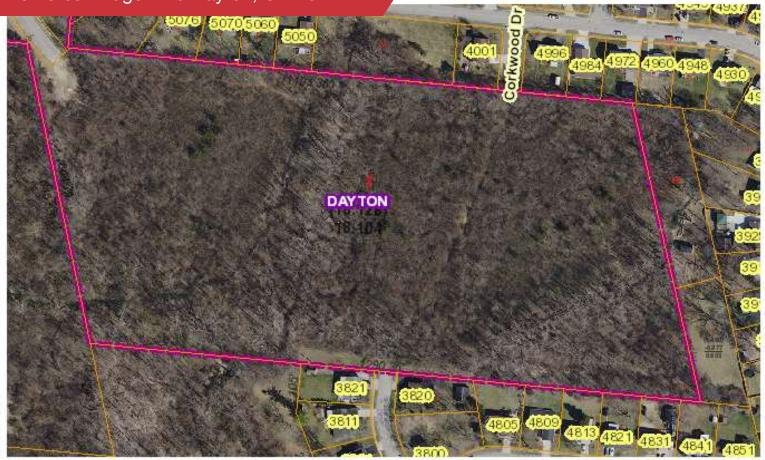
N/**I**Bergman

0 Forest Ridge Blvd Dayton, OH 45424



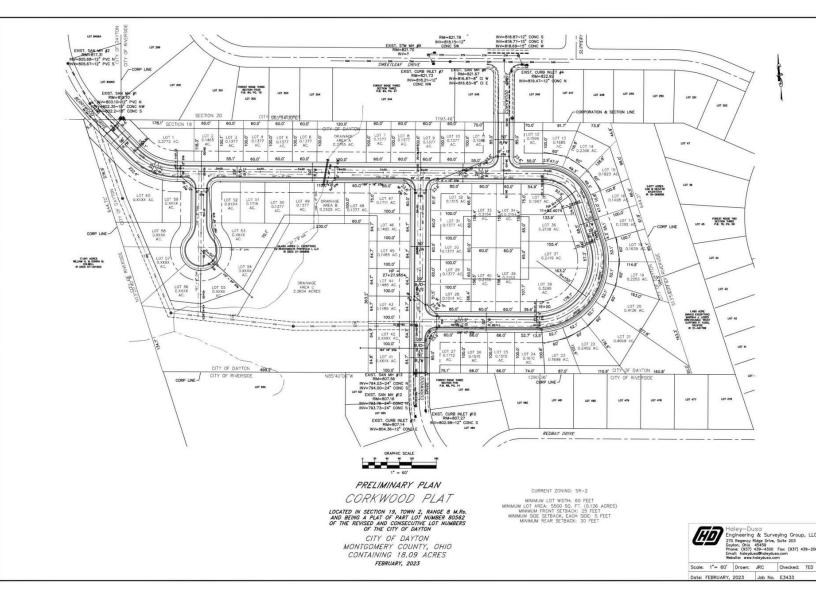
Land | 18.104 Acres

- Price Reduced!
- **\$375,000**
- 18.104 Acres
- Planned for 60 Lots
- Residential Development ready

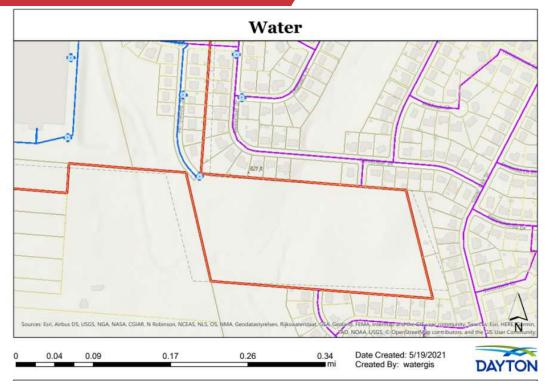
Demographics	0.5 Miles	1 Mile	1.5 Miles
Total Population:	2,222	7,243	14,470
Average HH Income:	\$93,373	\$87,097	\$82,043

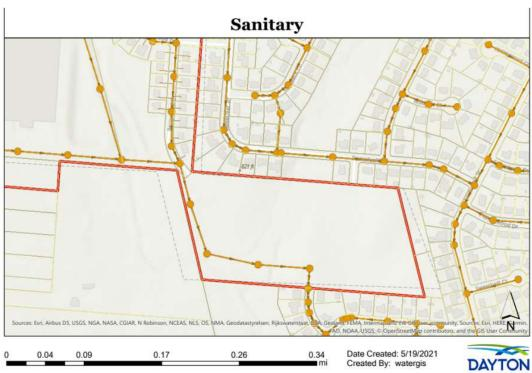


0 Forest Ridge Blvd Dayton, OH 45424



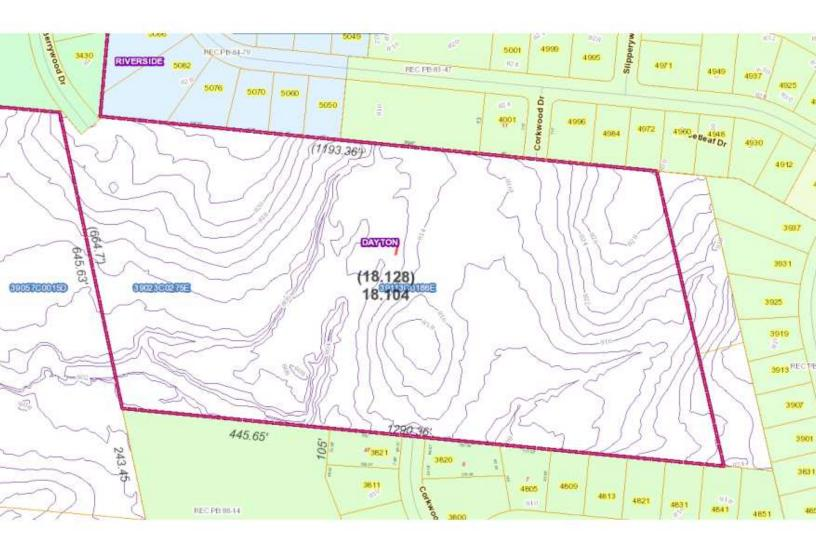
0 Forest Ridge Blvd Dayton, OH 45424





Disclaimer: Map and parcel data are believed to be accurate, but accuracy is not guaranteed. This is not a legal document and should not be substituted for a title search, appraisal, survey, or for zoning verification.

0 Forest Ridge Blvd Dayton, OH 45424





POPULATION	0.5 MILES	1 MILE	1.5 MILES
Total population	2,222	7,243	14,470
Median age	43.0	40.9	40.5
Median age (male)	43.3	40.8	39.8
Median age (Female)	40.1	39.7	39.6
HOUSEHOLDS & INCOME	0.5 MILES	1 MILE	1.5 MILES
HOUSEHOLDS & INCOME Total households	0.5 MILES 951	1 MILE 3,015	1.5 MILES 6,006
Total households	951	3,015	6,006

^{*} Demographic data derived from 2020 ACS - US Census