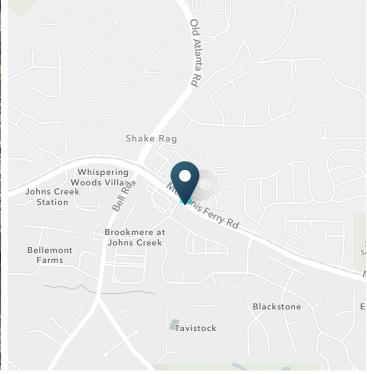


Suwanee, GA







0.97 Acres

Contact Broker

### **ABOUT THE PROPERTY**

- 0.97 AC outparcel available for Ground Lease
- Ability to move center drive aisle
- Located in front of Publix at the intersection of McGinnis Ferry Rd & Butler Rd
- Prime Opportunity for QSR, Coffee, & Bank Users
- Over 34k VPD

## JOIN THESE RETAILERS













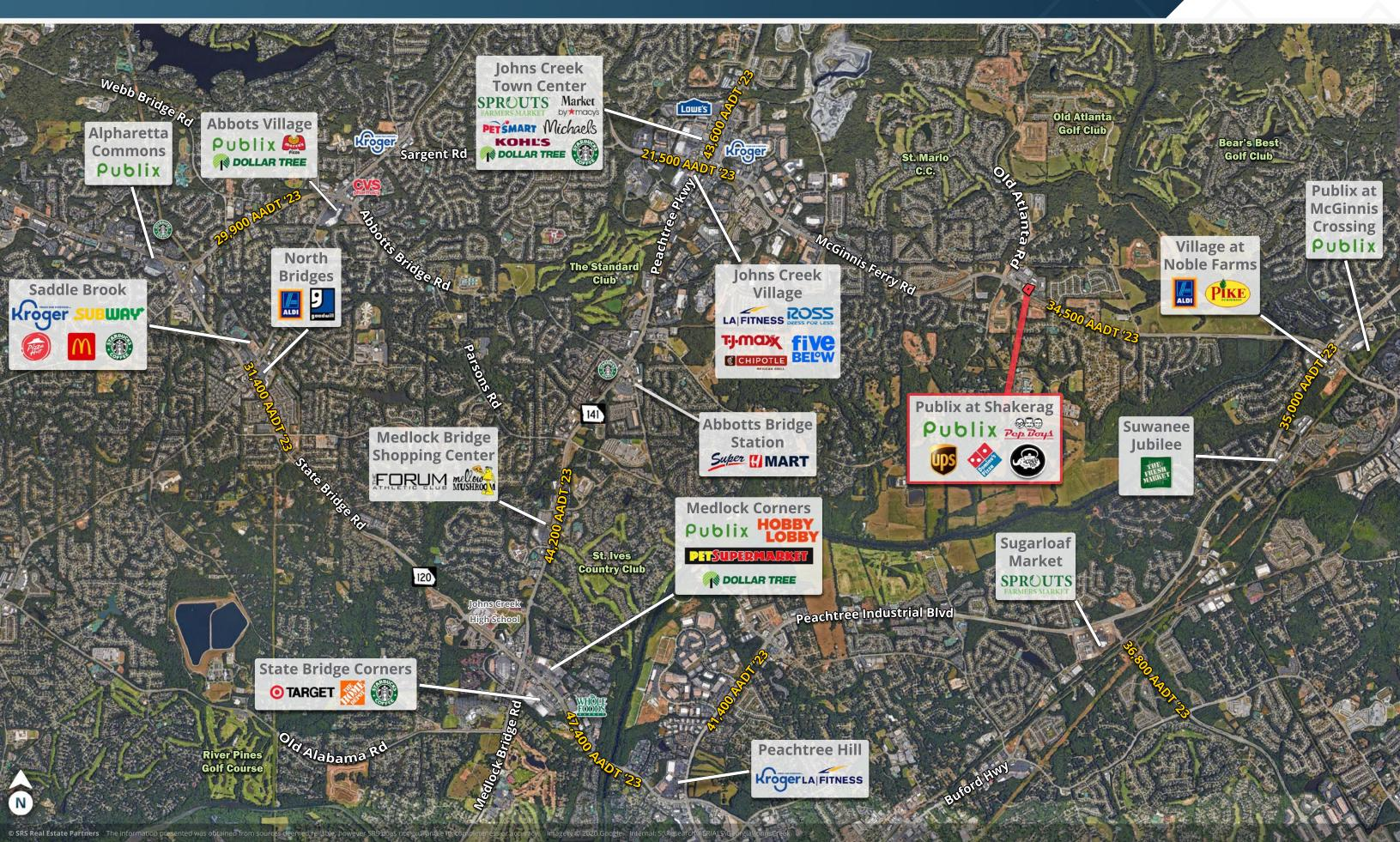
### **TRAFFIC COUNTS**

McGinnis Ferry Road, Adjacent to Site Peachtree Industrial Blvd, E of Site Bell Road, W of Site

Year: 2023 | Source: Georgia DOT

34,500 AADT '23 41,700 AADT '23 8,770 AADT '23







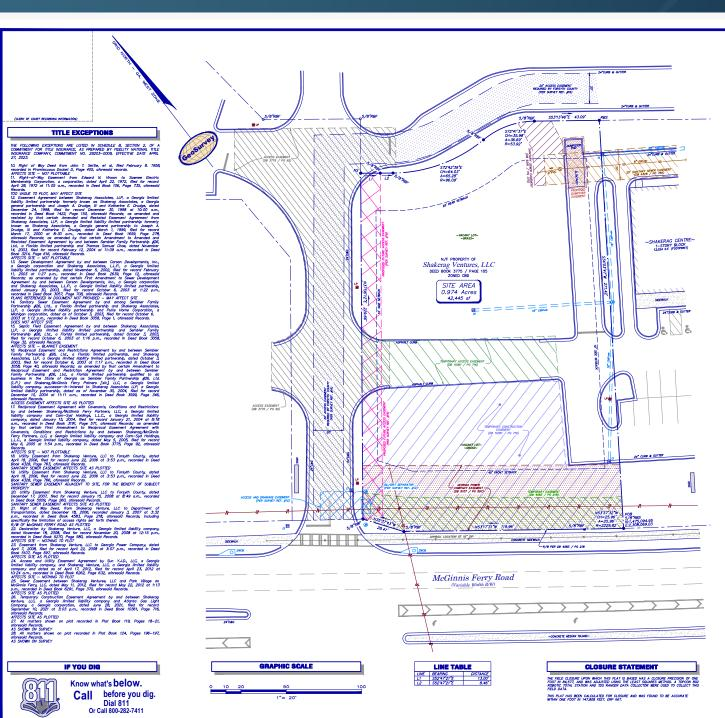


Suwanee, GA



VICINITY MAP

**GENERAL NOTES** 



#### PROPERTY DESCRIPTION



### SURVEYOR CERTIFICATION (GEORGIA)



#### SURVEYOR CERTIFICATION (ALTA/NSPS)





1660 Barnes Mill Road Marietta, Georgia 30062

ALTA/NSPS LAND TITLE SURVEY

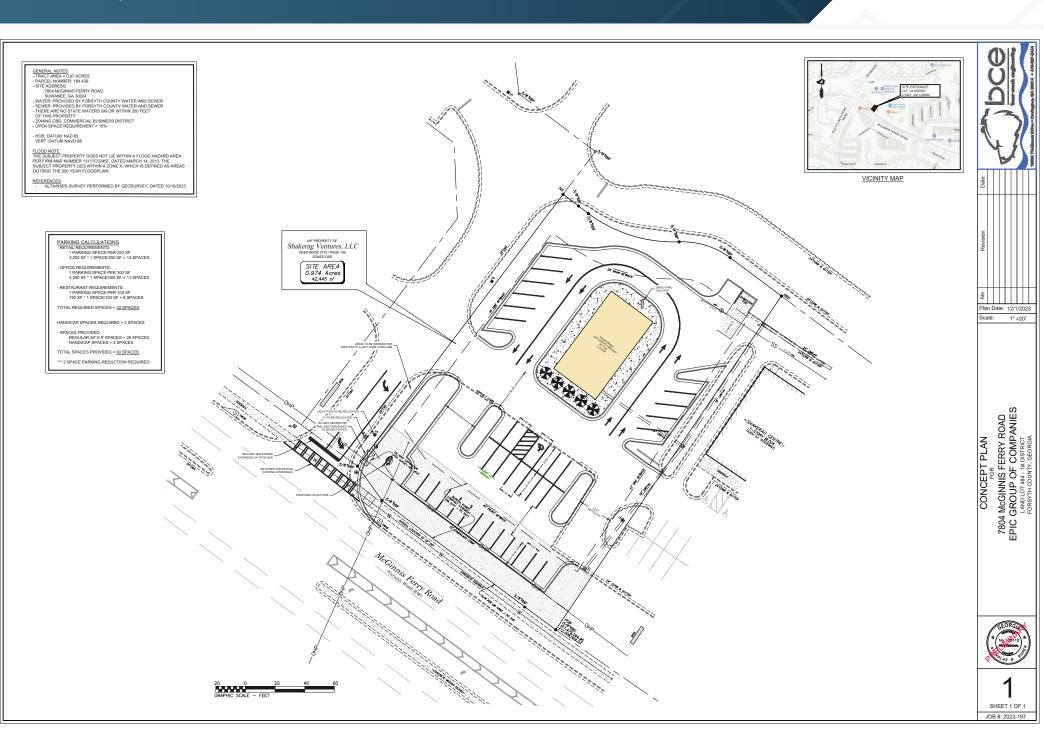
7804 McGinnis Ferry Road

#### Shakerag Venture, LLC Fidelity National Title Insurance Company

GS JOB NO:	20031749	DRAWING	SCALE:	1"=2	0'	SU	RVEY DA	TE:	October		123
FIELD WORK:	TM	CITY:	UNICORPO	RATED		Е		ASIONS	(SEE GENERA	MOTES)	
						No.	Date	Descrip	iSen .		
PROJ MGR:	ERP	COUNTY:	FORSYTH	STATE:	GA	Н		-			_
REMEWED:	DLH	LAND LOT	: 484			F					=
DWG FILE: 200.	31749-3.dwg	DISTRICT:	1st	SECTION:	1st	F					_

Suwanee, GA





Suwanee, GA



South Forsyth

Soccer Complex

McGinnis Ferr

Jaden W

Ellsworth

Chattahoochee

Pointe

### **DEMOGRAPHIC HIGHLIGHTS**

Population	1 mile	3 miles	5 miles	
2023 Estimated Population	7,047	62,297	187,528	
2028 Projected Population	7,296	64,039	193,724	
Projected Annual Growth Rate 2023 to 2028	0.70%	0.55%	0.65%	
Daytime Population				
2023 Daytime Population	4,631	62,127	194,873	
Workers	1,280	32,279	102,604	
Residents	3,351	29,848	92,269	
Income				
2023 Est. Average Household Income	\$192,719	\$176,851	\$165,408	
2023 Est. Median Household Income	\$143,011			
Households & Growth				
2023 Estimated Households	2,015	20,827	62,921	
2028 Estimated Households	2,084	21,453	65,262	
Projected Annual Growth Rate 2023 to 2028	0.68%	0.59%	0.73% Huntington	
Race & Ethnicity				
2023 Est. White	23%	40%	43%	
2023 Est. Black or African American	7%	11%	11% Adair Manor	
2023 Est. Asian or Pacific Islander	62%	39%	34%	
2023 Est. American Indian or Native Alaskan	0%	0%	0%	
2023 Est. Other Races	7%	10%	11%	
2023 Est. Hispanic (Any Race)	4%	7%	9%	

<sup>&</sup>gt; Want more? Contact us for a complete demographic, foot-traffic, and mobile data insights report.





Bellacree

Whispering

Shakerag Shakerag Elementary Manor

Tavistock

School

Shake Rag

River Trail Middle School

Shakerag Park

Blackstone



### SRSRE.COM

#### © SRS Real Estate Partners – Southeast, LLC

The information presented was obtained from sources deemed reliable; however SRS Real Estate Partners does not guarantee its completeness or accuracy.