LAND LEASE OPPORTUNITY



2.169 acres available for lease Downtown Overlay District Adjacent to national retailers SW corner of Main St & Oak Rd 25,000+ cars per day (2021) 38,559 population within 10 min. Batavia - 8 min., Cincinnati - 26 min. Average household income \$69,800 Link to Pierce Twp. zoning map (<u>link</u>) Tremendous visibility & access

Nick Barela President, Principal nick.barela@republic-cre.com Direct: (513) 549-5440 Main: (513) 549-0090 www.republic-cre.com



The information contained herein was obtained from sources we consider reliable. We cannot be responsible, however, for errors, omissions, prior sales, withdrawal from the market or change in price. Seller and broker m

ADDITIONAL PHOTOS







SURROUNDED BY RETAIL



DEMOGRAPHIC INSIGHT

Location Facts & Demographics

Demographics are determined by a 10 minute drive from 56 West Main Street, Amelia, OH 45102

CITY, STATE

Amelia, OH

POPULATION

38,559

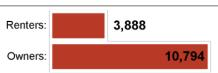
AVG. HHSIZE

2.59

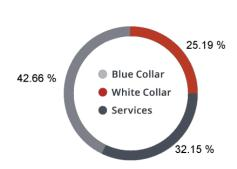
MEDIAN HHINCOME

\$60,804

HOME OWNERSHIP



EMPLOYMENT



50.32 %

1.70 %

EDUCATION

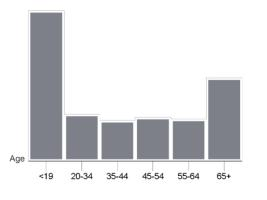
36.04 % High School Grad:

21.01 % Some College:

> 7.58 % Associates:

21.47 % Bachelors:



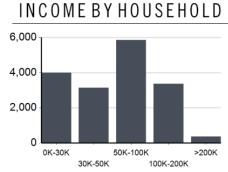


RACE & ETHNICITY

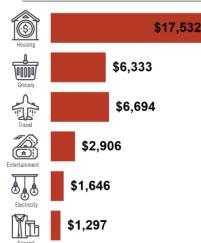
White: 96.32 % 0.13 % Asian: 0.00 % Native American: 0.01 % Pacific Islanders: 0.60 % African-American: 1.36 % Hispanic: 1.58 %

Two or More Races:

Catylist Research







\$225

\$385

This information supplied herein is from sources we deem reliable. It is provided without any representation, warranty or quarantee, expressed or implied as to its accuracy. Prospective Buyer or Tenant should conduct an independent investigation and verification of all matters deemed to be material, including, but not limited to, statements of income and expenses. Consult your attorney, accountant, or other professional advisor.

LOCATION MAP

